

#### City of Chicago



SO2013-5509

#### Office of the City Clerk

**Document Tracking Sheet** 

**Meeting Date:** 

7/24/2013

Sponsor(s):

City Clerk (transmitted by) (Clerk)

Type:

Ordinance

Title:


Zoning Reclassification App No. 17779T1 at 1116-1132 W

Adams St.

Committee(s) Assignment:

Committee on Zoning, Landmarks and Building Standards

### SUBSTITUTE ORDINANCE



BE IT ORDAINED BY THE CITY COUNCIL OF THE CITY OF CHICAGO:

SECTION 1. Title 17 of the Municipal Code of Chicago, the Chicago Zoning Ordinance, is hereby amended by changing all of the DR-3, Downtown Residential District symbols and indications as shown on Map No. 2-G in the area bounded by


The east/west public alley next north and parallel to West Adams Street; a line 148.90 feet west of and parallel to South Aberdeen Street; West Adams Street; and a line 360.23 feet west of and parallel to South Aberdeen Street

to those of a DX-5 Downtown Mixed Use District.

SECTION 2. This ordinance takes effect after its passage and approval.

Common Address of Property: 1116-1132 West Adams, Chicago, Illinois

## SUBSTITUTE ORDINANCE



BE IT ORDAINED BY THE CITY COUNCIL OF THE CITY OF CHICAGO:

**SECTION 1.** Title 17 of the Municipal Code of Chicago, the Chicago Zoning Ordinance, is hereby amended by changing all of the DR-3, Downtown Residential District symbols and indications as shown on Map No. 2-G in the area bounded by

The east/west public alley next north and parallel to West Adams Street; a line 148.90 feet west of and parallel to South Aberdeen Street; West Adams Street; and a line 360.23 feet west of and parallel to South Aberdeen Street

to those of a DX-5 Downtown Mixed Use District.

**SECTION 2.** This ordinance takes effect after its passage and approval.

Common Address of Property: 1116-1132 West Adams, Chicago, Illinois

AMENDER NARRATIVE + Site PLANS

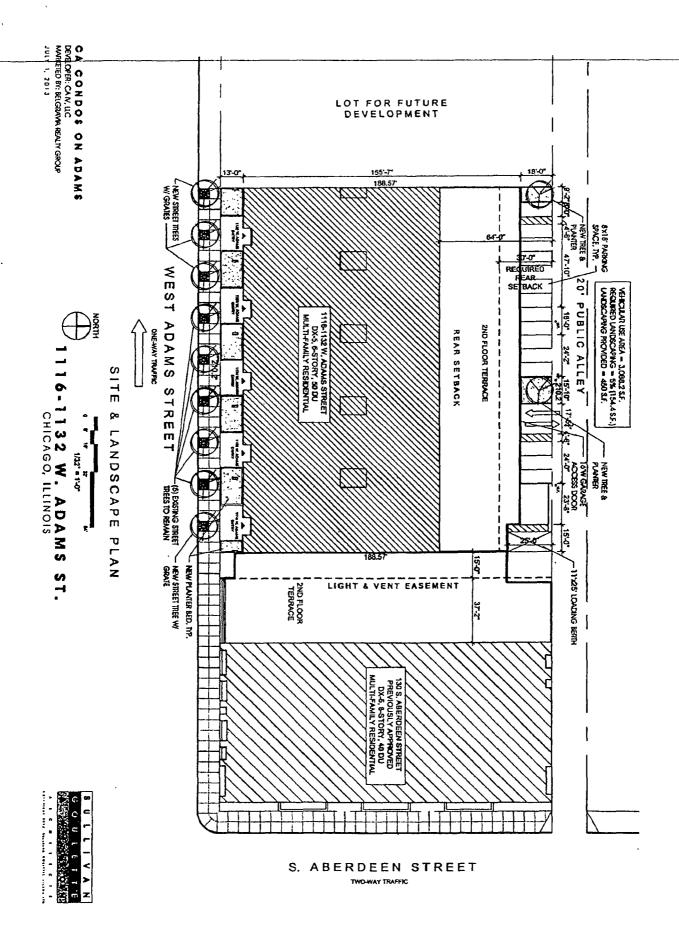
# AMENDED RESIDENTIAL DEVELOPMENT REZONING TYPE I NARRATIVE ZONING AND DEVELOPMENT ANALYSIS

Lot Area:	39,643 square feet
Floor Area Ratio:	3.59
Maximum Number of Residential Units:	50 units
Minimum Number of On-Site, Accessory Parking Spaces:	50 spaces
Maximum Number of On-Site Accessory Parking Spaces :	78 spaces
Minimum Number of Loading Spaces:	1 space
Building Height:	74 feet
Setbacks:	North (alley/rear): 30'-0" South (Adams/front): 13'-0"/ 0-0"(with balconies) East (side): 0'-0" West (side): 0'-0"

**Project Narrative:** The Applicant proposes to change the DR-3, Downtown Residential District to a DX-5, Downtown Mixed-Use District for the construction of a 6-story building providing a total of 50 units with 78 on-site, accessory parking spaces.

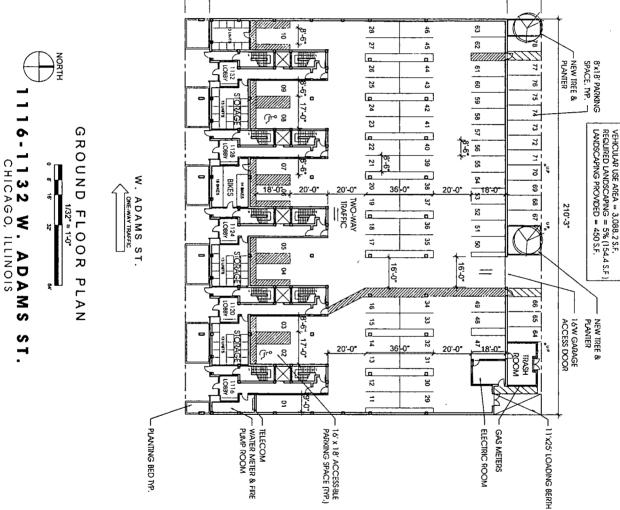
Commonly Known as: 1116-1132 West Adams, Chicago, Illinois

5780120 1



CA CONDOS ON ADAMS
DEVELOPER: CAIV, LLC MARKETED BY: BELGRAVIA REALTY GROUP JULY 16, 2013





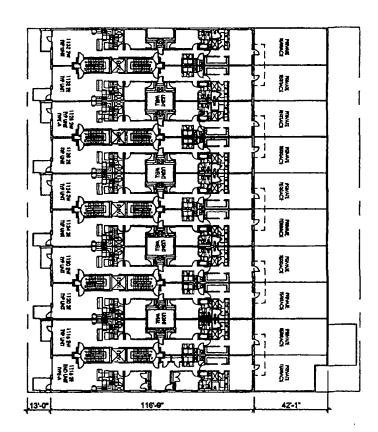
155'-7"

18'-0"

13'-0"

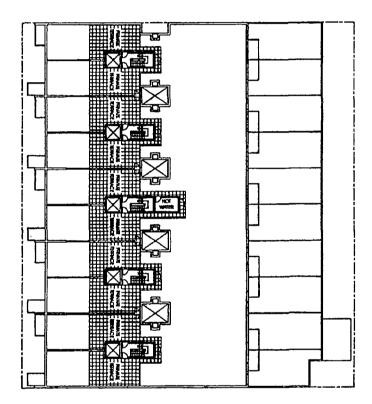
G O U L E T T E





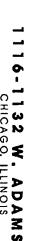
B T I I I I B



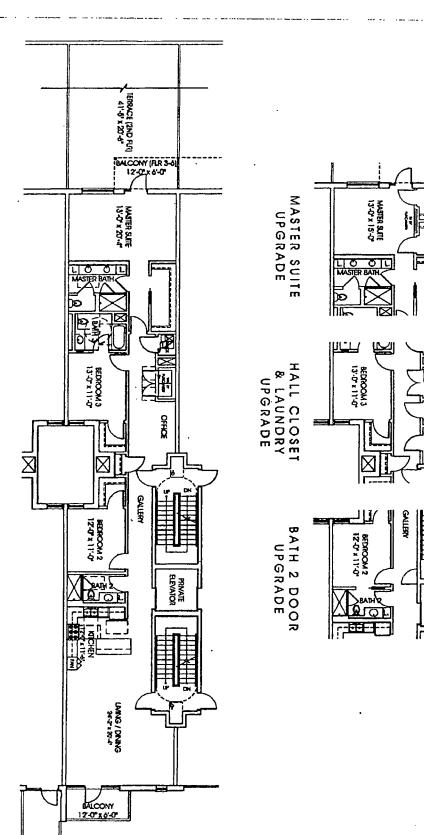








TYPICAL WEST UNIT PLAN



PRVATE

1116-1132 W. ADAMS ST. CHICAGO, ILLINOIS

G O U E I T E

MASTER SUITE NASTER SUITE

MEDIA/OFFICE 117-0"x117-4"

12-0'x 11'-0"

CALLERY

DNING / DNING

PATCONA 10.0. x 1.-4.

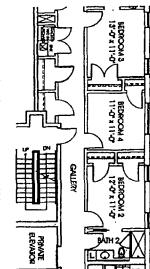
PRIVATE

ALCOVE 7'-0" x 5'-8"

12-0 x 6-0 12-0 x 6-0 12-0 x 6-0

MASTER SUITE 13'-0" x 15'-0" 

4TH BEDROOM, LAUNDRY & BATH 2 DOOR UPGRADES



EAST END UNIT PLAN

1116-1132 W. ADAMS ST.



CA: CONDOS ON ADAMS
DEVELOPER: CAN, LLC
MARIÇIED SM. BELGRAMA REALTY GROUP
JULY 1, 2013

1116-1132 W. ADAMS ST. CHIGAGO, ILLINOIS

WEAVER OF VENE DEDGRATIVE NICHHA METAL PANEL ----STOME VEHICLES ----VITTAMENT WHOCKED

FRONT ELEVATION

COULTY N V V V I I D B

apriliaer gera gein beb ganitie eilen.

CA CONBOS ON ADAMS
DEVELOPER CAN, LLC
MARKETED IN: BELGRAVIA BEALTY GROUP
JULY 1, 2013

REAR ELEVATION

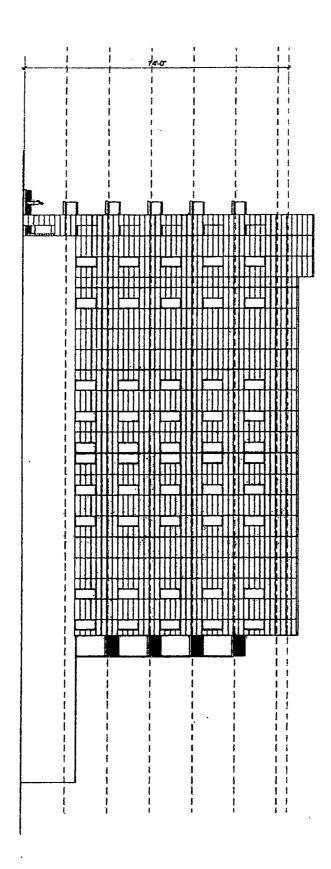
CHICAGO, ILLINOIS



CA CONDOS ON ADAMS
DEVELOPER: CAN, LLC
MARKERD BY: BELGRAVIA REALTY GROUP
JULY 1, 2013

EAST ELEVATION

CHICAGO, ILLINOIS





CA CONDOS ON ADAMS DEVELOPER: CAM, LLC MARKÉTED BY: BELGRAMA REALTY GROUP JULY 1, 2013

CHICAGO, ILLINOIS

WEST ELEVATION

