

City of Chicago



Or2011-14

Office of the City Clerk

City Council Document Tracking Sheet

Meeting Date:

1/13/2011

Status:

Introduced

Sponsor(s):

Ward 38, On behalf of (38)

Type:

Order

Title:

Issuance of Sign(s)/Signboard(s) at 4216 W Irving Park Rd

Committee(s) Assignment:

Committee on Buildings

COMMITTEE ON BUILDINGS

(sign1)

ORDERED, That the Commissioner of Buildings is herby directed to issue a sign permit to:

Icon Identity Solutions 1418 Elmhurst Road Elk Grove Village, IL 60007

For the erection of a sign/signboard over **24** feet in height and/or over **100** square feet (in area of one face) at:

Midas 4216 W. Irving Park Road Chicago, IL 60641

Dimensions:

Length: 19'-8 1/2"

Height: 15'-0"

Height above grade/roof to top of sign: 48'-0"

TOTAL SQUARE FOOT AREA: 295 sq ft.

Such sign (s) shall comply with all applicable provisions of TITLE 17 of the Chicago Zoning Ordinance and all other applicable provisions of the Municipal Code of the City of Chicago governing the construction and maintenance of outdoor sign, signboards and structures.

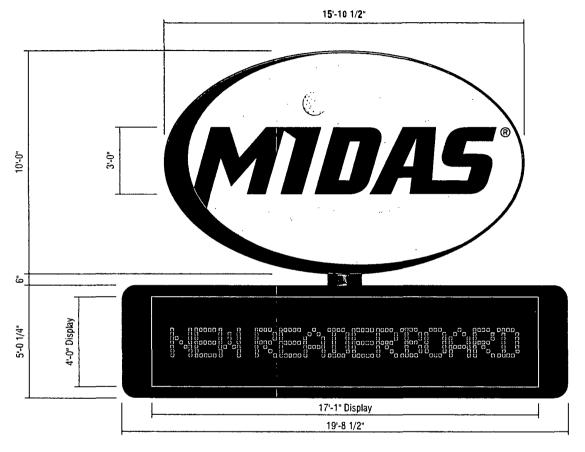
. .

Alderman, Ward

Date

icon Identity Solutions
1418 Elmhurst Road
Elk Grove Village, IL 60007
Attn: Candance Williams, Permit Expediter
Direct: 847.631.3307
Fax: 847.631.3790
Cellular: 630.306.0045

cwilliams@iconid.com



CUSTOM NEW PYLON HEAD & NEW 4'-0" x 17'-1" READERBOARD

MATERIALS: PANEL FLEX FACE: TRANSLUCENT ACRYLIC (ACRYSTEEL #7328) SIGN FACE BACKGROUND TO BE FLEX FACE PMS #193 RED; PMS #109 YELLOW, BLACK.

SCALE: 1/4"=1'-0"



RECOMMENDATIONS			PROJECT #:	
			3512	APPROVED AS NOTED
	ADDRESS:	4216 W Irving Park Rd.		REVISED AND RESUBLIT DATE R
	CITY/STATE:	Chicago, IL	LOCATION #:	FILE PATH: Active\ACCOUNTS\M\Midas\Locations\
ZIP: 60641		644	Praject_3S12_IMS\3512-644 Chicago IL.cdr	
i	L	00041)	Drawn as are the exclusive property of icon Identity Solutions Inc., Any unauthorized use or diplication is not permitted.

DATE: 09/15/10 As Noted Rev. 1: 10/01/10 DRAWN BY. Rev. 2: 10/05/10 TI Rev. 3: 10/08/10 Rev. 4: 00/00/00 PAGE #: Rev. 5: 00/00/00






CITY OF CHICAGO DEPARTMENT OF ZONING AND LAND USE PLANNING SIGN SITE PLAN

(ALL'INFORMATION MUST'BE COMPLETED AND LEGIBLE)

1011	(2122	/		LOIDLL)	
Site Address:		Irving 10	ark ka	of	
Sign Company: 100		inth, SCI	Rep Name:	landance 1	<u> Milliams</u>
Phone (847) 431 -	330			nd locatiop of sign on	lot'or structure)
West		Prince of Recursion of Recursio			East
SIGN USE: Bus. ID (On-premise) Business Lice. #	Ø	TYPE OF SIGN: Flat Wall Freestanding		SIGN CHARACT Non- Illuminated Illuminated	FERISTICS:
Advertising (Off-premise)		Awning Marquee High Rise Building Projecting Private		Changing Image Video Display Flashing	
PERMIT TYPE: New Construction Change of Face Previous Permit #		Projecting Public Way Public Way Use -Pern		DISTANCE FRO Curb Line: 16 Expressway, Toll or Major Route	2′
TOTAL SQUARE FOOT Square footage of this prop Gross area of all proposed Area of all existing signs (not including proposed) or	osed sig signs	29539ft		(n/a if over 1000 f Park (over 10 acre Residential Zone Existing Off-prem same side of street	s) <u>2325</u> ' <u>166'</u> ise on 10
Signature: Candle	ince	William	· <u>V</u>	Date: 🖊	2/3/10

(Revised 4/10)







RECOMMENDATIONS ADDRESS: 4216 W Irving Park Rd. CITY/STATE: Chicago, IL

ZIP: 60641 ROJECT #. SUBMITTAL IS: 3512

LOCATION #:

644

APPROVED AS NOTEO REVISED AND RESUBANT

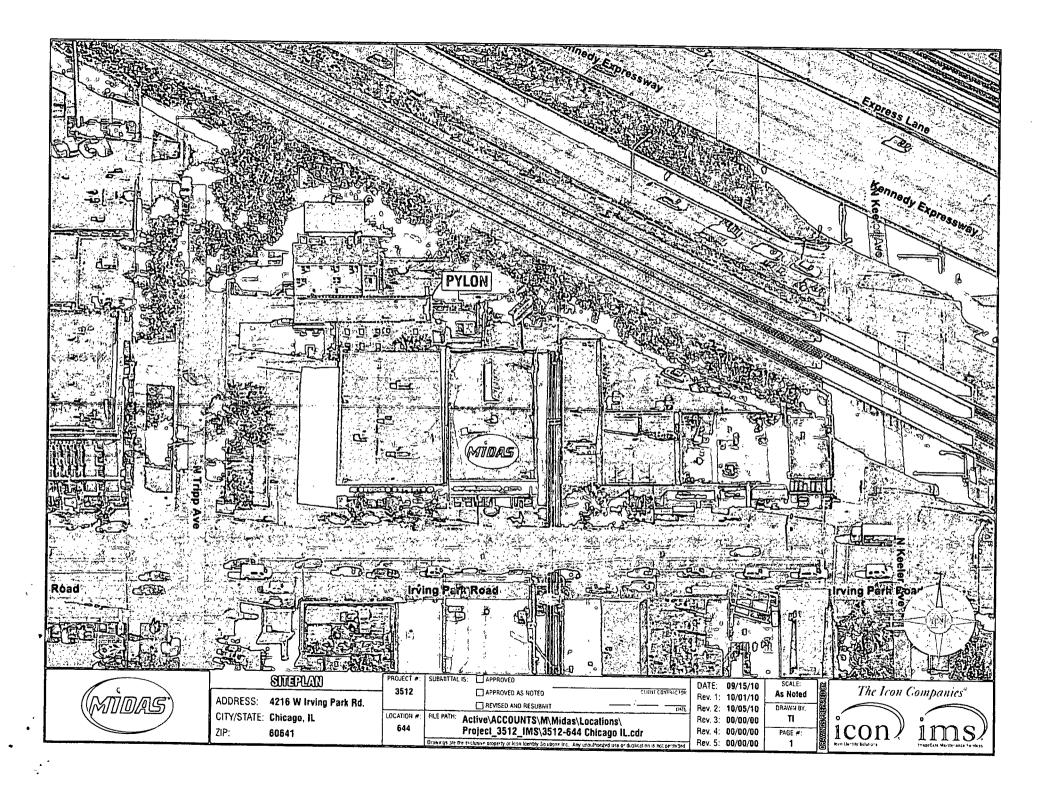
Active\ACCOUNTS\M\Midas\Locations\ Project_3512_IM5\3512-644 Chicago IL.cdr Drawings are the exclusive property of icon identity 30 mone inc. Any unauthorized use or dutilication is not permitted

SCALE: DATE: 09/15/10 As Noted Rev. 1: 10/01/10 DRAWN BY. Rev. 2: 10/05/10 TI Rev. 3: 10/08/10 Rev. 4: 00/00/00 PAGE #:

Rev. 5: 00/00/00

The Icon Companies"









RECEIVED

DEC 7 2010

File ☐ Route To:_

Corporate

1418 Elmhurst Road. Elk Grove Village, IL 60007 Tel: 847. 364. 2250 Fax: 847.364.1517 www.icomd.com

October 25, 2010

Office of Alderman Thomas Allen, Ward 38 5817 W. Irving Park Road Chicago, IL 60634

RE: Midas

4046 M. Indian

4216 W. Irving Park Rd.

B3-1

Dear Alderman Allen,

In accordance with the Chicago Municipal Sign Code 13-20-680, it is required that signs exceeding 100 square feet in area of one face or ground sign, structure or signboard over 24 feet in height is to be introduced to the City Council members and referred from there to the Committee of Buildings to be entered as an ordinance.

We are requesting your review and approval of signage for the above location. Also, we request that you to introduce this plan to the City Council for the issuance of an ordinance.

Our client, Midas, is replacing the existing signboard for its pylon sign at 4216 W. Irving Park Road. The proposed sign is 19'-8 ½" x 15'-0". This sign exceeds the 100 square feet in area rule; therefore, it will require a request for a council order. This sign is 295 square feet. The height from grade to top of the sign is 48'feet.

As the Alderman for Chicago's 38th Ward, and if this sign meets your approval, would you please introduce the sign to the City Council and the Committee on Buildings so that we may proceed with zoning and electrical permits. Your signature is required at the bottom of the attached ordinance sheets.

ICON Identity Solutions request a pending passage for the proposed signage.

If you have any questions and or problems with this submission do not hesitate to contact me at 847.631.3307. Thank you in advance for your consideration and assistance in this matter.

Sincerely,

Candance Williams

Permit Specialist
847.631.3307 (wk)
847.631.3790 (fax)
cwilliams@iconid.com

•					
	,,,				
	·			Transfer of the same	
	CITY OF C	HICAGO			
In- " " " " " " " " " " " " " " " " " " "			÷.	•	
TT4 ひへし :					_
					-
					-

Sign	•		
1000	3 T # /		
	-		
\sim 1.	1	 17.1	

		-						
APPROVAL NUMBER	application number 100376537	ANNUAL FEE	w	ORK CODE		DRAWII ATTACI	NGS 🗀	YE S
DATE OF APPLICATION	12/17/2010		TYPE OF SIGN	PLAT O	R BOX			
ADDRESS OF SIGN				FT.	IN		FT	IN
4216 W IRVING PARI	K RD, 60641-		LENGTH	19	9	HEIGHT	10	5
BUILDING	ORIGINAL PERMIT NUMBER			SQ. FT				LBS
	ES3215353		AREA	206	<u></u> _	WEIGHT		1,236
	STRUCTION (SIGN)		√. ■ I			ft 48		
PAYER OF ANNUAL INSPECTION ., MIDAS			SHAPE OF SIGN RI	EGULAR			<u> </u>	
4216 W IRVING PARK I	RD		SIGN WILL READ					
CHICAGO, IL 60641			MIDAS					
(847)631-3207								
SIGN MANUFACTURER								
ICON IDENTITY SOLUTIONS			NO OF LAMPS 16 TOTAL WATTAGE 552					
ADDRESS WHERE SIGN CAN BE SEEN	PRIOR TO ERECTION					332		
			TYPE OF LAMP	FLUORES	SCENT		-	
			NO. OF BALLAST/I	RANSFOILMERS		INPLIT OF T	RANSFORMERS	
TICKET NUMBER RE	FINSPECTION CONTROL NUMBER			2		120	V	
0			-		N	FEEDERS		
TYPE OF SUPPORT FOR SIGN PO	DLE		CONTRACTOR	WILL INSTALL	Y	=	ADS	
SIGN BOARD SUPPORT MEMBERS	OTHER		TYPE OF SWITCH	SPECIAI				
ANNUAL FEE			LOCATION OF SWITCH	OUTSID	E SIGN			
CONSTRUCTION FEE	200.00			_				
1017 B FEE	# for Zoning	SIGN LOCATION ELEVATION FACING EXPRESSWAY/NORTH KEELER						
TOTAL FEE 200.00			AVENUE (BACK LOT)					
AMOUNT PAID	200.00 Check	# for DCAP	`	,				
BALANCE DUE		_ 						
The noderstand certif	fy that the statements in this apolication are true	and cerreci and that all work	done under the procosed	uennit will coufor	73 to the reouire	ments of the Chic	ago Mumcioal C	ode

	REG. NO	E00820	BOND NO.	REG. NO	E00820
ELECT CONTR ICON IDENTITY SOLUTIONS		ELECTR	SIGN ERECTOR ICON IDENTITY SOLUTIO	NS	SIGNEI
ADDRESS			ADDRESS		
1418 ELMHURST ROAD			1418 ELMHURST ROAD		
ELK GROVE VILLAGE, IL 60007			ELK GROVE VILLAGE IL,	60007	
SUPERVISOR SIGNATURE	-		SIGNATURE		
			·		

The penuit issued on this application will authorize only signs lierc applied for. If other signs are to be erected they must be covered by additional penuits

City of Chicago Richard M. Daley, Mayor



Department of Buildings Richard Monocchio, Commissioner n:Icon Identity Solutions To:Attn: Jill----Midas-4216 W. Irving Park Road 10:56 12/17/10GMT-05 Pg 03-03 TYPE OF BUSINESS X VES SIGN BOND REQUIRED? COMMERCIAL Other: AUTOMOTIVE COUNCIL ORDER REQUIRED X YES Name: LIC #: IS SPECIAL PERMISSION REQUIRED FROM CHIEF ELECTRICAL Renewal Date: Projects Over: Y Private Property IF YES, ATTACH LETTER OF REQUEST N Public Way Graut Permit #: Pianned Development/Maunfacturing PMD/PD#: TIME STAMP Zoning Disuict: <u>B3</u> Other: B3-1 TYPE OF SIGN: ADVERTISING X ILLUMINATE MOVEABLE X BUSINESS FLASHING TOTAL STREET FRONTAGE OF LOT (IN FEET) 203 206 TOTAL AREA OF NEW SIGN (SQ.FT.) 310 TOTAL AREA OF ALL SIGNS ON LOT (SQ.FT.) HEIGHT OF SIGN ABOVE GRADE (TO TOP) 58ft 5in APPROVED FOR PERMIT SIGN CLERK DISTANCE OF CURB LINE OUTER EDGE (fi) 12 40 DISTANCE OF STRUCTURE INNER EDGE (ft) REMARKS DISTANCE FROM (ft): A. PUBLIC PARK (OVER 10 ACRES) 2,228 B. EXPRESSWAY (IF LESS THAN 1,000 FT.) 697 166 C. RESIDENCE DISTRICT (ADVERTISING SIGNS ONLY) IF REPLACEMENT SIGN OR CHANGE OF FACE, WHAT DOES THE EXISTING SIGN READ? **MIDAS** Original Payee: MIDAS INTERNATIONAL Landmark Hold: Status: ZONING (OFFICE USE ONLY)

AD 4.400070007