

City of Chicago



O2021-5578

Office of the City Clerk

Document Tracking Sheet

Meeting Date:

12/15/2021

Sponsor(s):

Misc. Transmittal

Type:

Ordinance

Title:

Zoning Reclassification Map No. 4-H at 2124 S Ashland

Ave/1600-1610 W 21st PI - App No. 20907T1

Committee(s) Assignment:

Committee on Zoning, Landmarks and Building Standards

ORDINANCE

BE IT ORDAINED BY THE CITY COUNCIL OF THE CITY OF CHICAGO:

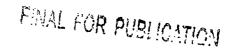
SECTION 1. Title 17 of the Municipal Code of Chicago, the Chicago Zoning Ordinance, is hereby amended by changing all the current B3-2, Community Shopping District symbols and indications as shown on Map No. 4-H in the area bounded by:

A line 25.25 north of and parallel to West 21st Place; South Ashland Avenue; West 21st Place; and the public alley west of and parallel to South Ashland Avenue

to those of an B2-3, Neighborhood Mixed-Use District.

SECTION 2. This Ordinance shall be in force and effect from and after its passage and due publication.

Address: 2124 South Ashland Avenue / 1600-10 West 21st Place



NARRATIVE AND PLANS

2124 South Ashland Avenue / 1600-10 West 21st Place TYPE 1 REGULATIONS

Narrative: The subject property contains 3,156.25 square feet of land and is improved with a two story vacant office building with no parking. The Applicant proposes to rezone the property from a B3-2, Community Shopping District to a B2-3, Neighborhood Mixed-Use District to add two live/work units on the ground floor and two residential dwelling units on the second floor. No additional parking is proposed. The work area of the front ground floor live/work unit will be approximately 409 square feet and the work area of the rear ground-floor live/work unit will be approximately 551 square feet. The Property is located in a Transit Served Location to the Ashland Avenue (Route 49) bus and the Applicant seeks to reduce any required parking through a Type 1 rezoning application pursuant to the Transit Served Location guidelines of the Chicago Zoning Ordinance. No building additions to existing structure are proposed and the existing height of the building, approximately 30'-1" will remain.

Lot Area:

3,156.25 square feet

FAR:

1.64

Floor Area:

5,188.7 square feet

Residential Dwelling Units: 4

Density (MLA):

789 square feet

Height:

30'-1"

Automobile Parking:

0*

Setbacks (existing)

Front (South Ashland Avenue):

0'-0"

North Side:

0'-0"

South Side (West 21st Place):

0'-0"

Rear (Alley):

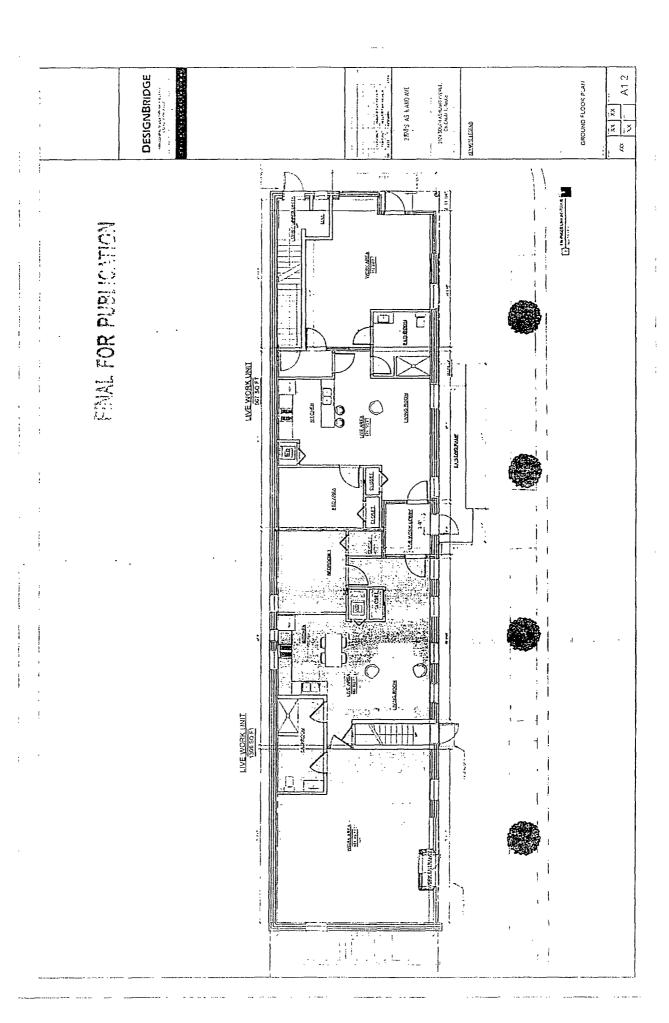
12'-11 1/4"

^{*} A set of plans is attached.

^{**} The Property is located in a Transit Served Location per the Transit-Oriented Provisions of the Chicago Zoning Ordinance and is approximately 219 feet from the Ashland Avenue (Route 49) bus.

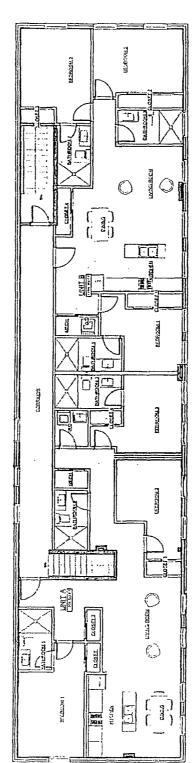
			••	• •
	DESIGNBRIDGE OF THE PROPERTY O		272 S AS-HAND AVE	SITE PLAN!
FINAL FOR PUBLICATION		HASHING PATON SHOP BOOK BUILDING WARENESS BUILDI	MEST ZIS STREET	

D1.1 DESIGNBRIDGE 2124 SE FORM CONTRACTOR Tylofis ASHLAND AVE DEND 1ST H GOR X . ž FINE FOR PUBLICATION (1) (c. 15065a.c.) (p. 1) :-



SOME FOR PUBLICATION

DESIGNBRIDGE



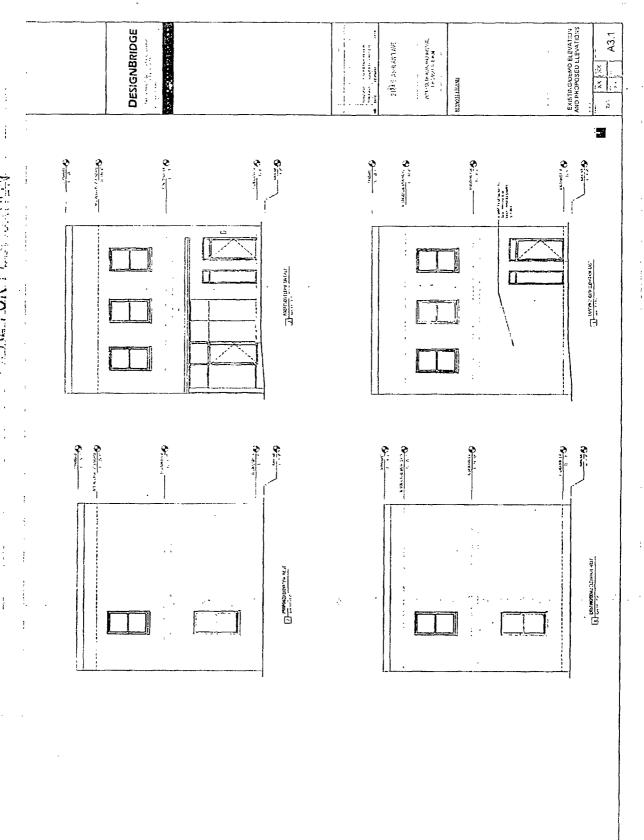
A13 PROPOSED 2ND FLOOR PLAN , , , , , ,

President of the Control of the Cont

DISTRIBUTE STORY

SHUTSELL CORREGUES STORE

21218 45 t. ANJ. AA



DESIGNBRIDGE	FAREINGGEND ELEVATOR FAREINGGEND ELEVATOR AND STORINGGEND AND AND AND AND AND AND AND AND AND A
SAL FOR PURI CUITA	

.,²/