

### City of Chicago



O2022-1165

## Office of the City Clerk Document Tracking Sheet

**Meeting Date:** 

Sponsor(s):

Type:

Title:

**Committee(s) Assignment:** 

4/27/2022

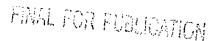
Misc. Transmittal

Ordinance -

Zoning Reclassification Map No. 7-I at 2820-2830 N Elston

Ave - App No. 21015T1

Committee on Zoning, Landmarks and Building Standards



### ORDINANCE

### BE IT ORDAINED BY THE CITY COUNCIL OF THE CITY OF CHICAGO:

**SECTION 1.** Title 17 of the Municipal Code, the Chicago Zoning Ordinance, be amended by changing all the *C1-2 Neighborhood Commercial District* symbols and indications as shown on Map No.7-I in the area bounded by

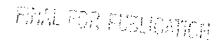
Beginning at a line 282.50 feet northwest of the intersection of North Elston Avenue and West Diversey Avenue as measured along the southwest right-of-way line of North Elston Avenue and perpendicular thereto; North Elston Avenue; a line 132.50 feet northwest of the intersection of North Elston Avenue and West Diversey Avenue as measured along the southwest right-of-way line of North Elston Avenue and perpendicular thereto; and the alley next southwest of and parallel to North Elston Avenue,

to those of a C1-3 Neighborhood Commercial District.

SECTION 2. This ordinance shall be in force and effect from and after its passage and due publication.

Common Address of Property:

2820-2830 North Elston Avenue



### 17-13-0303-C (1) Narrative Zoning Analysis

2820-2830 North Elston Avenue, Chicago, Illinois

Proposed Zoning: C1-3 Neighborhood Commercial District

Lot Area: 18,750 square feet

Proposed Land Use:

The subject property consists of six contiguous lots of record. The site, in its \*entirety, is presently improved with a one-story masonry building. The existing building has been vacant for over five (5) years. The Applicant is seeking a Zoning Map Amendment in order to raze the existing structure and to redevelop the site, in its entirety, with a new five-story (with rooftop penthouse) mixed-use multi-unit building. The new proposed building will feature commercial and communityamenity spaces – on the 1st Floor (front), and a total of forty (40) dwelling units, located on and between the 2<sup>nd</sup> thru 5<sup>th</sup> Floors. The programming for the new proposed development calls for the provision of parking for twenty-seven (27) vehicles, to be located within the interior of the building (1st Floor - rear), as well as onsite surface parking for an additional thirteen (13) vehicles, behind the building. So that, the new proposed development will provide off-street parking for a total of forty (40) vehicles. The design for the new development also includes a small communal deck and amenity room-penthouse, above the roof of the 4th Floor, which will be for the exclusive use of the residents of the building, and which will be accessed via two small stair enclosures and a single elevator enclosure. The new proposed building-improvements will measure 56 feet-9 inches (underside of 5th Floor ceiling)/71 feet-0 inches (underside of rooftop penthouse ceiling) in height and be masonry in construction.

- (A) The Project's Floor Area Ratio: 51,307 square feet square feet (2.74 FAR)
- (B) The Project's Density (Lot Area Per Dwelling Unit): 40 dwelling units (468.75 square feet per dwelling unit)
- (C) The amount of off-street parking: 40 vehicular spaces
- (D) Setbacks: a. Front Setback: 0 foot-0 inches
  - b. Rear Setback: 30 feet-0 inches (*Residential* 2<sup>nd</sup> thru 5<sup>th</sup> Floors) 20 feet-6 inches (*Non-Residential* 1<sup>st</sup> Floor)
  - c. Side Setbacks:

North: 0 feet-0 inches South: 0 feet-0 inches

(E) Building Height: 56 feet-9 inches (underside-ceiling of 5th Floor)/
71 feet-0 inches (underside-ceiling rooftop penthouse)

\*The subject property is located within 1,320 linear feet of the centerline of the Western Avenue Bus Line Corridor, thereby qualifying as a Transit Served Location [17-10-0102-B] The programming calls for the provision of no more than one parking space per dwelling unit. Therefore, the Applicant is eligible for an increase in maximum building height up to 75 feet-0 inches, pursuant to this Type 1 Zoning Map Amendment. [17-3-0408-B] \*Please See: corresponding TSL Narrative.



### 17-3-0408-B *Transit Served Location* (TSL) – Narrative Zoning Analysis 2820-2830 North Elston Avenue, Chicago Illinois

### THE SITE

The subject property consists of six contiguous lots of record, with 150 feet of frontage on Elston Avenue. [Site: 150 feet in width by 125 feet in depth = 18,750 square feet of total lot area.] The site is bounded by a public alley on the west. The site, in its \*entirety, is presently improved with a one-story masonry building. \*[Two of the lots of record are vacant and unimproved.] The existing building has been vacant for over five (5) years. Both of the adjacent parcels are improved with occupied buildings – commercial (restaurant) to the south and \*residential (two-flat) to the north. \*[The building to the north is non-conforming under the current Zoning Ordinance (C1-2).] This stretch of Elston Avenue is generally zoned for destination-oriented business (B3) and commercial (C1) uses, of moderate scale and density. However, the predominant land use – on both the east and west sides of the street, is wholly residential - mostly two-story and three-story multi-family residences, comprising a single lot. Many of these improvements, therefore, are non-conforming under the current Zoning Ordinance. There is a scattering of higher-intensity low-scale commercial ventures in the area, especially moving south along Elston Avenue, toward and including the intersection of Diversey Avenue and Western Avenue.

### THE PROJECT

The Applicant is seeking a Type 1 Zoning Map Amendment – from a C1-2 Neighborhood Commercial District to a C1-3 Neighborhood Commercial District, in order to permit the construction of a new five-story (with rooftop penthouse) mixed-use multi-unit building at the subject property, which such property constitutes a Transit Served Location (TSL) under the current Zoning Ordinance \*[Section 17-10-0102-B], due to its proximity to the Western Avenue Bus Line Corridor Roadway Segment. \*[The subject property is located within 1,320 linear feet of the centerline of the Western Avenue CTA Bus Route – Western/49 and Western Express/X49, as listed in Table 17-10-0102-B.1.a and Table 17-10-0102-B.1.b of the current Zoning Ordinance.]

In order to accommodate the new development, the existing structures will be razed. The new proposed building, as designed and proposed, will feature *commercial* and *community-amenity* spaces – on the 1<sup>st</sup> Floor (front), and a total of forty (40) dwelling units, located on and between the 2<sup>nd</sup> thru 5<sup>th</sup> Floors. The programming for the new proposed development calls for the provision of parking for twenty-seven (27) vehicles, to be located within the interior of the building (1<sup>st</sup> Floor - rear), as well as onsite surface parking for an additional thirteen (13) vehicles, behind the building. So that, the new proposed development will provide off-street parking for a total of forty (40) vehicles – one parking space per one proposed dwelling unit. The design for the new development also includes a small communal deck and amenity room-penthouse, above the roof of the 4<sup>th</sup> Floor, which will be for the exclusive use of the residents of the building, and which will be accessed via two small stair enclosures and a single elevator enclosure. The new proposed building will measure 56 feet-9 inches (*underside of 5<sup>th</sup> Floor ceiling*)/71 feet-0 inches (*underside of rooftop penthouse ceiling*) in \*height and be masonry in construction.

### HEIGHT INCREASE FOR TRANSIT SERVED LOCATION (TSL): 17-3-0408-B

\*This proposed Zoning Map Amendment is being sought by and through the 'Type 1' process [Section 17-13-0302-A], in order to qualify for an increase in the maximum allowable height [Section 17-3-0408-B] for the new building, under the current Zoning Ordinance, since the design calls for no more than one parking space per dwelling unit.



Pursuant to 17-13-0905-F of the Zoning Ordinance, in order to qualify for the proposed *height* increase, the Project:

- (a) Must be located in a transit-served location. The subject property is located within 1,320 linear feet of the designated Western Avenue CTA Bus Route, as set forth further above.
- Must comply with the standards of Section 17-3-0500 pertaining to pedestrian streets and pedestrian retail streets. The proposed new development complies with all of the standards and design guidelines for pedestrian streets as shown on the accompanying architectural plans (prepared by Jonathan Splitt Architects, Ltd.), submitted with the subject Type 1 Zoning Map Amendment. By way of relevant example, the façade of the proposed new building abuts the sidewalk, with the primary entrances for both the residential lobby and the commercial unit(s) facing and directly accessible off of Elston Avenue. [17-3-0504-B and 17-3-0504-D] As well, over 60% of the ground floor façade—facing Elston Avenue, is comprised of transparent windows. [17-3-0504-C] Lastly, all of the off-street parking for the development is located within the interior of the building (at the rear) and/or behind the building, directly accessible via the public alley. Accordingly, by and through this proposal, the Applicant will be closing the existing driveway at the south end of the site, off of Elston Avenue, and restoring the curb. [17-3-0504-E-F-G]
- Must comply with the general goals set forth in the Transit Friendly Development Guide: Station Area Typology, and any other station-specific plans, designs or guidelines adopted by the Chicago Plan Commission. The Transit Friendly Development Guide defines 'transit friendly development' as [d]evelopment which is oriented towards and integrated with adjacent transit. By way of relevant example, the proposed new development incorporates accessibility and connectivity less than 100 linear feet from the intersection of Diversey Avenue and Western Avenue which constitute the neighborhood's primary public transit hub, with major and designated bus lines servicing commuters in each direction, covering the entirety of the incorporated City limits. Moreover, the proposed new development is a multi-variety mix of commercial + community + residential uses, with higher residential and communal density, which should generate and promote significant levels of transit riders.
- Oespite providing a diverse mix of larger dwelling units (apartments) including two-bedroom and three-bedroom types, which can accommodate at least 3 to 4 residents, the proposed new development is providing NO more than one off-street parking space for each such unit and NO parking for the corresponding commercial unit(s). As well, the proposed development includes a sizeable storage room, within the ground floor of the building situated directly off of the pedestrian way, which can accommodate parking for at least 26 bicycles and scooters. Beyond the interior storage room, the development proposal also calls for the provision of four (4) new racks, which will be situated at the front of the building (onsite) on Elston Avenue, which can accommodate parking for an additional 32 bicycles. The Applicant is also committed to working with the local Alderperson and the CTA toward incorporating electronic transit trackers in the lobby of the building.

(e) Must include enhancements to the pedestrian environment that are not otherwise required. The development proposal calls for the provision of multiple large planters and landscape beds, along the front facing façade wrapping around the south end of the building, as well as a five-story 'green wall' (landscaped) and art mural (to be prepared by a local artist), which will occupy and adorn the entirety of the south elevation. The proposed new building will also feature a 444 square feet of communal amenity room, which will be open to the public and will provide free wi-fi service and transit data., along with cooperative socializing and work-study spaces.

# 2820 NORTH ELSTON AVE

The Forestonia

# ZONING DATA

IFN AVE GF UNITS GF TAERA SHEIGHT	N NORTH ELSTO 30 SO FT.	### SOFOSED BURJOING    CI-3 (T.O.D.)
MINIMUM PARKING	E PARKING SPACE / UNIT	40 SPACES (1 / UNIT)
GOADING BERTH	(1) 10'-0' x 25'-0!	(1) 10'-0" × 25'-0"
SINIAGRA SISAGIA	PANCE OF TO A STAN SPACE	אין

UUIAGE	GNOSS	1,173 SQ, FT,	43,986 St) FT (10,997 SQ FT, x 4)	14,143 SQ. FT	59,354 SO. FT
SUUAKE FUUTAGE	FAR	1,173 SQ, FT,	43,998 SC FT (10,997 SQ. FT x 4)	6,146 50 FT	51,307 SO FT.
		ROOF/PENTHOUSE	SECONO - FIFTH FLCOR	FIRST PLOOR	TOTAL

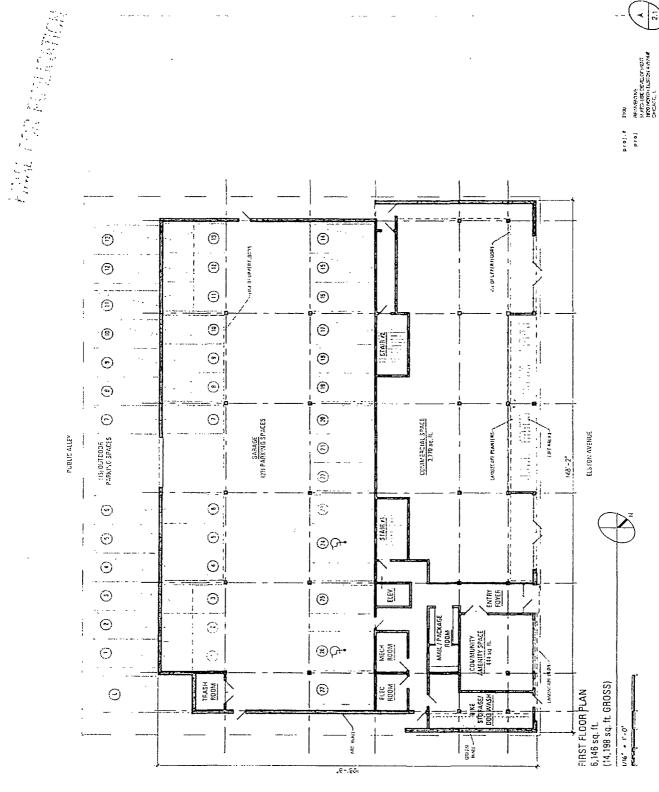
DWELLING UNIT BREAKDOWN	AVG 1,232 SO FT. (+ 77 SO FT. DECK) AVG, 484 SO FT (+ 61 SO FT. DECK) 350 SO. FT. (- 30 SO, FT. DECK) 629 SO. FT. (+ 50 SO, FT. DECK)
DWELLING	12 (3 UNITS x 4 FLOORS) 16 (4 UNITS x 4 FLOORS) 6 (2 UNITS x 4 FLOORS) 4 (1 UNIT x 4 FLOORS) 40 DWELLING UNITS
	THREE BEDROOM UNITS TWO BEDROOM UNITS ONE - BEDROOM UNITS ONE BEDROOM UNITS TOTAL

REPLYBENCE
WRETHUR DEVELOWARIN
DED KOPPE ELSTON AVENUE
DROAGO, Y.

WERREAD CONTRACTORS CONTRACTORS WATER

| Sa | Ionathan SPLITT scellisets Hd | 1301 noith Taxonacond aronna | 1301 noith | 1301 1233 0 | 130 noith | 1301 1233 0





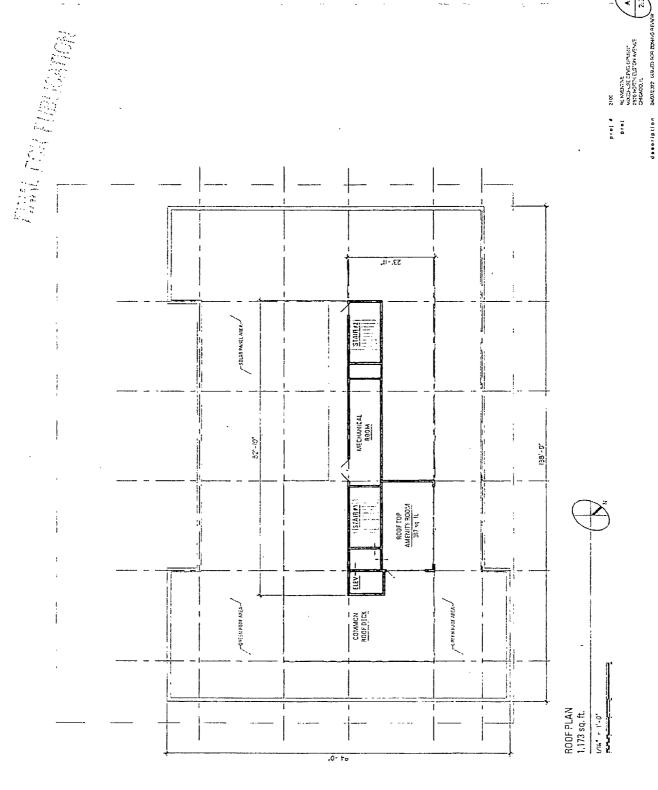
4001 2012 Javenteded seems mults 601 Cole 800 Hillocis 602137576 773 Ret 10-7 Iss 773 Net 3083 j Sa Jonathan SPLITT erchilecte 113



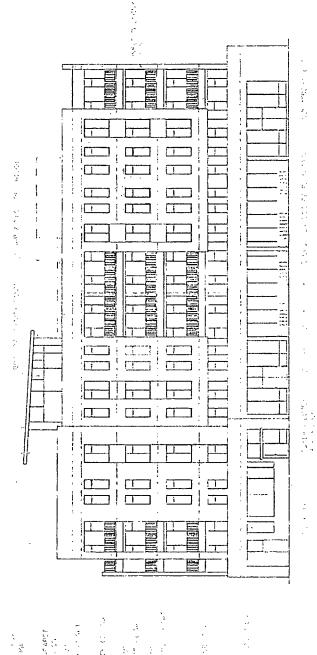
. [0.0

ROOF & 2ND FLOOR OFCX 2 BEDROOM 1,038 sq. ft DECK | STA:6/2 1. BEDROOM 550 sq. ft 2 6F 2900M 957 sq ft, ROOF IS IND FLOOR DECK DFCK CECK 900F @ 2ND FL00H 0.917 A1 14 660800M 850 sq. h CANDICART PLANTIFIE DECK 138'-0' 35.03 2 BEBROOM 943 sq 11 UNIT 12 : BSDROOM 528 29 ft Stalkyr FIEV-DNIT 41 2 BEORDOMS 1,246 sq. ft 3 3E0800M 1,254 sq. ft UNIT FIG 2 BECROOM 936 sq. ft SECOND - FIFTH FLOOR FLAN 19,997 sq ft 7/6' - 1'-0' renuy 2,5 II DECK 10ECK F00F @ 700F - SWITTER .0-.50

| Sa | Jonathan SPLITT stebitecte lid | addi - esta (severamdoc avanus | auto esta | ilinois | 006122578 | 773 883 1017/ss 773 883 3081



j Sa jonathan SPLITT architecta lid 1321 - 101th - 1445 accorder 1940 a 101th SC 1017 accorder 1950 accorder



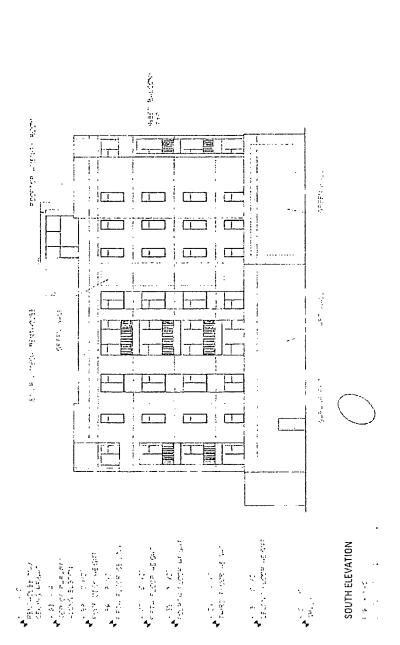
EAST (ELSTON) ELEVATION

j Sa Jonathan SpelfTerchitecte Ita.

4001 horth revonewhold avenue
suite 601
chicago 'Hibrote 600102676
775 665 1017 (s. 773 865 3061

oran parent per causes social month of the end

proj.# 2:20 . | 0 / 4



S a lonethan SPLITT architects lid

1051 FOLIA INTERESCO SYGNAC BULL 601 CHEER HITTOLE 026132326 TTO BED 1017 IN 773 BED 5065

REMARKS IN TELEPHANT
TANDOUN ENTERNANT
TANDOUN TELEPHANT
OFFICE A STATE OF TOWARD A STATE
OFFICE A STATE OF TOWARD A STATE

vs::4//5\*\*#

prej. 2103 . ( 0 . 0

\* 5

Part Control

And Deliver Commencer

WEST (ALLEY) ELEVATION 

proj.# 2139

PIOL HEYERRY MARSOURE DO'S CPARKE 2813 NORTH ELSTOH ANCH JE CHOMOD, E.

desertation GOOGCE SAIRD FLR 204-NO INVERT

j Sa Jonathan SPLITT architecte He  A 90 1 2 ACHTA ELEVATION

THE STATE OF STATE OF

proj. 7: 7: 25 Proj. 6 Proj. 6