

City of Chicago

Office of the City Clerk

Document Tracking Sheet



O2022-2725

÷

Meeting Date:

Sponsor(s):

0001301(3)

Туре:

Title:

Committee(s) Assignment:

9/21/2022

Misc. Transmittal

Ordinance

Zoning Reclassification Map No. 5-H at 1905 W Fullerton Ave - App No. 21134T1 Committee on Zoning, Landmarks and Building Standards

ORDINANCE

BE IT ORDAINED BY THE CITY COUNCIL OF THE CITY OF CHICAGO:

SECTION 1. Title 17 of the Municipal Code of Chicago, the Chicago Zoning Ordinance, is hereby amended by changing all of the B2-2 Neighborhood Mixed-Use symbols and indications as shown on Map No. 5-H in an area bound by

West Fullerton Avenue; a line 275.0 feet east of North Elston Avenue and perpendicular to West Fullerton Avenue; the public alley next south of West Fullerton Avenue; and a line 250 feet cast of North Elston Avenue and perpendicular to West Fullerton Avenue.

to those of a B2-2 Neighborhood Mixed-Use District.

SECTION 2. This ordinance takes effect after its passage and due publication.

Common Address of Property. 1905 West Fullerton Avenue

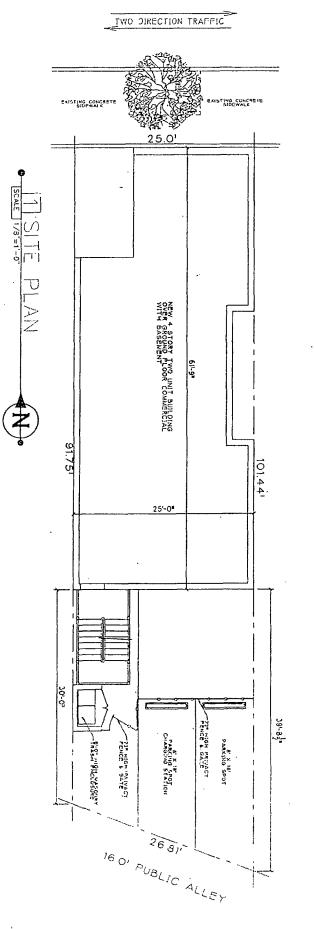
TYPE 1 ZONING MAP AMENDMENT: NARRATIVE AND PLANS


1905 WEST FULLERTON AVENUE, CHICAGO, IL 60614 B2-2 TO B2-2: SUBSTITUTE USAGE

This is a mandatory Type 1 Zoning Map Amendment to continue the B2-2 Neighborhood Mixed Use and alter the drawings for a redesigned use to establish office/retail and two residential dwellingunits above for a proposed four-story building. A set of plans provided.

FAR	1.9 Lot area 2,414.875sf
BUILDING AREA	4,595 SF
DENSITY (MLA) per	1,207.43/Dwelling Unit (2 Dus)
BUILDING HEIGHT	38'10"
FRONT SETBACK	0'
REAR SETBACK	30'0"
EAST SETBACK	0'
WEST SETBACK	0'
PARKING	Two Paved Parking spaces

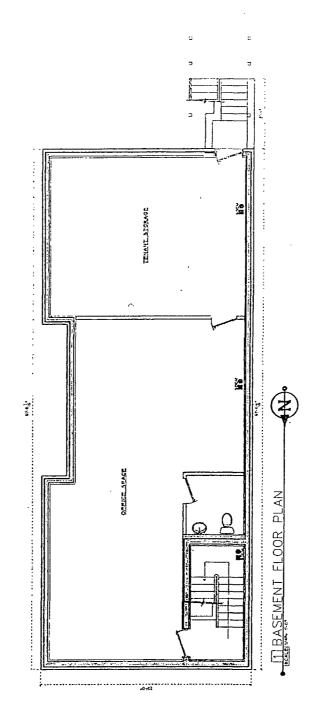
Ĭ,





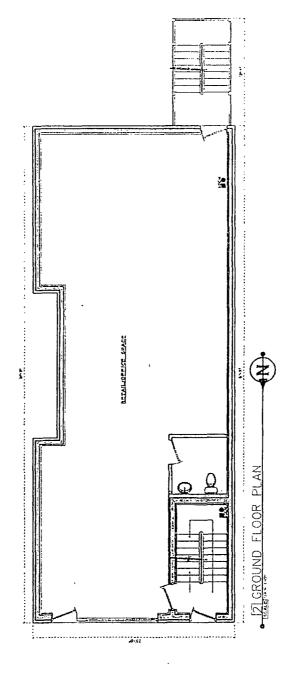
WEST FULLERTON AVE.

1905 W. FULLERTON AVE.

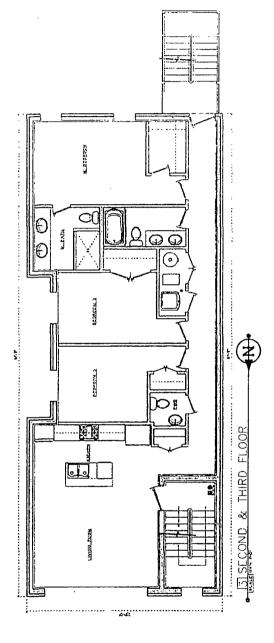


;

1905 W. FULLERTON AVE.

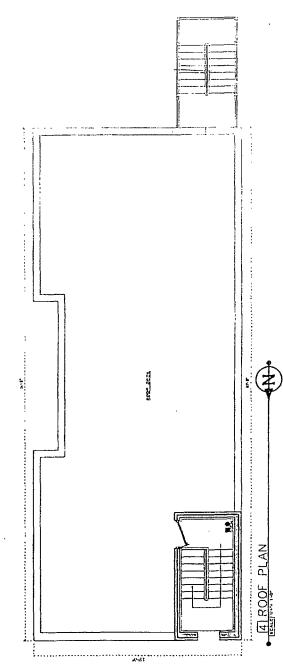


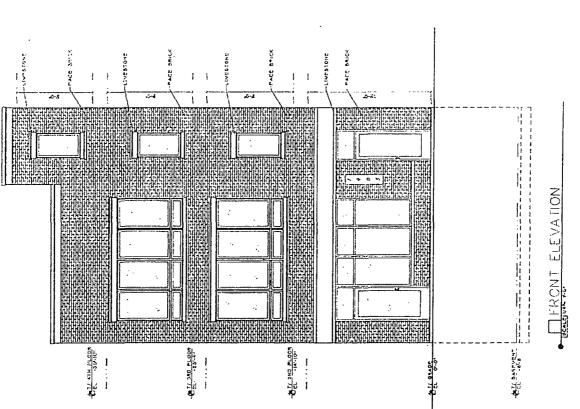
1905 W. FULLERTON AVE.

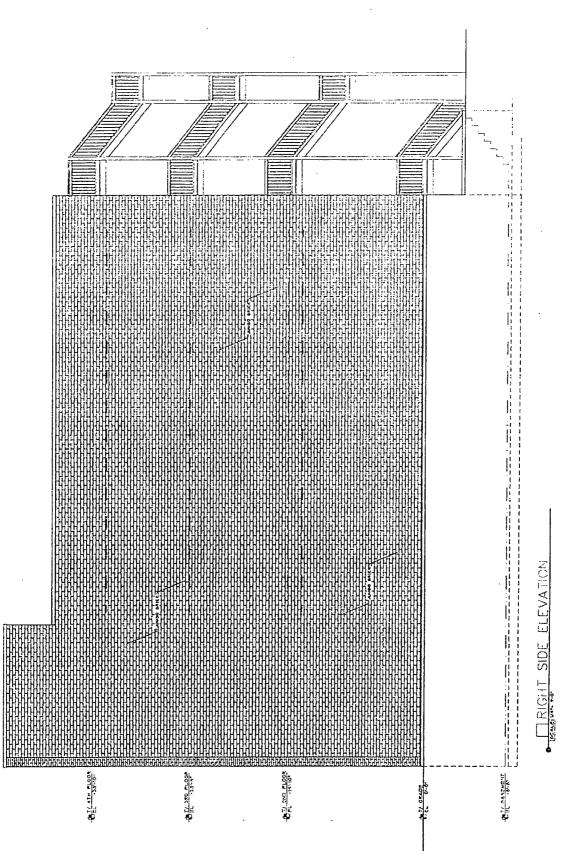


Final Or Fublication

1905 W. FULLERTON AVE.







10 (275)

