

City of Chicago



SO2022-1837

Office of the City Clerk

Document Tracking Sheet

Meeting Date:

Sponsor(s):

Туре:

Title:

6/22/2022

Misc. Transmittal

Ordinance

Zoning Reclassification Map No. 1-F at 708-732 W Hubbard St, 456-476 N Milwaukee Ave, 461-483 N Milwaukee Ave, 448-470 N Union Ave and 449-467 N Union Ave - App No. 21043 Committee on Zoning, Landmarks and Building Standards

Committee(s) Assignment:

#2/043 INTRO DATE ORDINANCE JUNE 22, 2022

BE IT ORDAINED BY THE CITY COUNCIL OF THE CITY OF CHICAGO:

SECTION 1. That the Chicago Zoning Ordinance be amended by changing all of the M2-3 Light Industry District and C1-5 Neighborhood Commercial District symbols and indications as shown on Map 1-F in the area bounded by:

West Hubbard Street; a line 81 feet east of and parallel to North Halsted Street; a line commencing 236.5 feet northwest of West Hubbard Street as measured along North Milwaukee Avenue and extending 112 feet southwest to a point 74.29 feet north of West Hubbard Street; North Milwaukee Avenue; the public alley perpendicular to North Milwaukee Avenue south of West Grand Avenue; the public alley south of and parallel to West Grand Avenue; a line 98.22 feet west of and parallel to North Union Avenue; West Grand Avenue; North Union Avenue; a line 40 feet south of and parallel to West Grand Avenue; a line 40 feet south of and parallel to West Grand Avenue; a line 40 feet south of and parallel to West Grand Avenue; a line commencing 40 feet south of West Grand Avenue and 4.2 feet east of North Union Avenue and extending southeast to a point 160 feet north of West Hubbard Street and 39.78 feet west of the public alley east of and parallel to North Union Avenue; a line 160 feet north of and parallel to West Hubbard Street; the public alley east of and parallel to North Union Avenue; a line 80 feet north of and parallel to West Hubbard Street; a line 80 feet north of and parallel to West Hubbard Street; a line 80 feet north of and parallel to West Hubbard Street; a line 80 feet north of and parallel to West Hubbard Street; a line 28.5 feet southwest to a point 63.25 feet north of West Hubbard Street as measured along North Milwaukee Avenue; and North Milwaukee Avenue

to those of the DX-7 Downtown Mixed-Use District.

SECTION 2. That the Chicago Zoning Ordinance be amended by changing all of DX-7 Downtown Mixed-Use District symbols and indications as shown on Map 1-F in the area bounded by:

West Hubbard Street; a line 81 fect east of and parallel to North Halsted Street; a line commencing 236.5 feet northwest of West Hubbard Street as measured along North Milwaukee Avenue and extending 112 feet southwest to a point 74.29 feet north of West Hubbard Street; North Milwaukee Avenue; the public alley perpendicular to North Milwaukee Avenue south of West Grand Avenue; the public alley south of and parallel to West Grand Avenue; a line 98.22 feet west of and parallel to North Union Avenue; West Grand Avenue; North Union Avenue; a line 40 feet south of and parallel to West Grand Avenue; a line 40 feet south of and parallel to West Grand Avenue; a line commencing 40 feet south of West Grand Avenue and 4.2 feet east of North Union Avenue and extending southeast to a point 160 feet north of West Hubbard Street and 39.78 feet west of the public alley east of and parallel to North Union Avenue; a line 160 feet north of and parallel to West Hubbard Street; the public alley east of and parallel to North Union Avenue; a line 80 feet north of and parallel to West Hubbard Street; a line commencing 28.35 feet west of North Union Avenue and extending 28.5 feet southwest to a point 63.25 feet north of West Hubbard Street as measured along North Milwaukee Avenue; and North Milwaukee Avenue

to those of Residential-Business Planned Development, which is hereby established in the area above described, subject to such use and bulk regulations as are set forth in the Plan of Development herewith attached and made a part thereof and to no others.

SECTION 3. This Ordinance shall be in force and effect from and after its passage and due publication.

Address: 708-732 W Hubbard / 456-476 N Milwaukee / 461-483 N Milwaukee / 448-470 N Union / 449-467 N Union, Chicago, Illinois

RESIDENTIAL-BUSINESS PLANNED DEVELOPMENT NO. _____ PLANNED DEVELOPMENT STATEMENTS

- 1. The area delineated herein as Residential-Business Planned Development Number _____ (Planned Development) consists of approximately 73,033 square feet of property which is depicted on the attached Planned Development Property Line and Boundary Map (the "Property"). MH Building LLC is the owner of a portion of the Property and the "Applicant" for this Planned Development pursuant to authorization from the owners of the remainder of the Property.
- 2. The requirements, obligations and conditions contained within this Planned Development shall be binding upon the Applicant, its successors and assigns and, if different than the Applicant, the legal title holders and any ground lessors. All rights granted hereunder to the Applicant shall inure to the benefit of the Applicant's successors and assigns and, if different than the Applicant, the legal title holder and any ground lessors. Furthermore, pursuant to the requirements of Section 17-8-0400 of the Chicago Zoning Ordinance, the Property, at the time of application for amendments, modifications or changes (administrative, legislative or otherwise) to this Planned Development are made, shall be under single ownership or designated control. Single designated control is defined in Section 17-8-0400.
- 3. All applicable official reviews, approvals or permits are required to be obtained by the Applicant or its successors, assignees or grantees. Any dedication or vacation of streets or alleys or grants of casements or any adjustment of the right-of-way shall require a separate submittal to the Department of Transportation ("CDOT") on behalf of the Applicant or its successors, assigns or grantees.

Any requests for grants of privilege, or any items encroaching on the public way, shall be in compliance with the Planned Development.

Ingress or egress shall be pursuant to the Planned Development and may be subject to the review and approval of the Department of Planning and Development ("DPD") and CDOT. Closure of all or any public street or alley during demolition or construction shall be subject to the review and approval of CDOT.

All work proposed in the public way must be designed and constructed in accordance with CDOT Construction Standards for Work in the Public Way and in compliance with the Municipal Code of Chicago.

Prior to issuance of any Site Plan Approval as contemplated by Statement 15, the Applicant shall submit a site plan and coordinate with CDOT to determine whether an updated traffic study is required in conjunction with each site plan approval submission that contemplates the full extent of the proposed development reflected in such site plan and which details the anticipated vehicular and pedestrian impact of such project on both the subject site and area infrastructure. Any recommendations for mitigation to those impacts found in a traffic study may be required of the Applicant as a condition of Site Plan Approval. Accordingly, the Applicant shall cooperate with CDOT to ensure the design of any adjacent public way is acceptable and consistent with surrounding public way and CDOT plans. The Applicant or its successors and assigns, agrees to fund the design and installation of the following publicly accessible improvements; provided, however, that the Applicant may submit for, and CDOT may approve, deviations from the landscape ordinance to allow for an enhanced public realm consistent with the Design Guidelines.

 Applicant: MH Building LLC
 Address: 708-732 W Hubbard / 456-476 N Milwaukee / 461-483 N Milwaukee / 448-470 N Union / 449-467 N Union, Chicago, IL
 Introduced: June 22, 2022
 Plan Commission: October 20, 2022

Pursuant to a negotiated and executed Perimeter Restoration Agreement ("Agreement") by and between CDOT's Division of Infrastructure Management and the Applicant, the Applicant shall provide improvements and restoration of all public way adjacent to the property, which may include, but not be limited to, the following as shall be reviewed and determined by CDOT's Division of Infrastructure Management:

- Full width of streets
- Full width of alleys
- Curb and gutter
- Pavement markings
- Sidewalks
- ADA crosswalk ramps
- Parkway & landscaping

As part of the restoration of Union Avenue, the Applicant agrees to restore the Union Avenue streetscape to CDOT standards that shall include a 34-foot-wide two-way vehicular drive and 22-foot-wide sidewalks that incorporate trees, bike racks, and typical CDOT details. The final design for such Union Avenue improvements shall be submitted to and approved by CDOT as part of Site Plan Approval.

The Agreement must be executed prior to any CDOT and Planned Development Part II review permitting. The Agreement shall reflect that all work must comply with current Rules and Regulations and must be designed and constructed in accordance with the Department of Transportation's Construction Standards for work in the Public Way and in compliance with the Municipal Code of Chicago Chapter 10-20. Design of said improvements should follow CDOT's Rules and Regulations for Construction in the Public Way as well as The Street and Site Plan Design Guidelines. Any variation in scope or design of public way improvements and restoration must be approved by CDOT.

- 4. This Plan of Development consists of 20 Statements: a Bulk Regulations Table and the following "Plans": PD Boundary and Property Lines Map, PD Sub Area Map, Existing Zoning Map, Existing Land Use Map, Site Plan, Public Realm Plan and Design Guidelines prepared by ODA/Eckenhoff Saunders and dated October 20, 2022, submitted herein. In any instance where a provision of this Planned Development conflicts with the Chicago Building Code, the Building Code shall control. This Planned Development conforms to the intent and purpose of the Chicago Zoning Ordinance, and all requirements thereto, and satisfies the established criteria for approval as a Planned Development. In case of a conflict between the terms of this Planned Development Ordinance and the Chicago Zoning Ordinance, this Planned Development shall control.
- 5. The following uses are permitted in the area delineated herein as a Planned Development ____: Dwelling Units located on and above the ground floor (including Multi-unit Residential and Townhouses); Cultural Exhibits and Libraries; Day Care; Animal Services (Sales and Grooming, Veterinary, excluding kenneling and boarding); Artist Work or Sales Space; Business Support Services (except day labor employment agency); Eating and Drinking Establishments (all); Entertainment and Spectator Sports (all, except Wagering Facility); Financial Services (all, excluding Payday/Title Secured Loan Store and Pawn Shop); Food and Beverage Retail Sales (except as more specifically regulated); Liquor Sales (as accessory use); Lodging; Medical Service; Office; Personal Service (all); Retail Sales; Indoor

Applicant: MH Building LLC
Address: 708-732 W Hubbard / 456-476 N Milwaukee / 461-483 N Milwaukee / 448-470 N Union / 449-467 N Union, Chicago, IL.
Introduced: June 22, 2022
Plan Commission: October 20: 2022

Participant Sports and Recreation, Urban Farm (Rooftop Operation); Co-Located Wireless Communication Facilities; accessory parking; non-accessory parking (existing or subject to Site Plan Approval) and accessory and incidental uses.

- 6. On-Premise signs and temporary signs, such as construction and marketing signs, shall be permitted within the Planned Development, subject to the review and approval of the DPD. Off-Premise signs are prohibited within the boundary of the Planned Development.
- 7. For purposes of height measurement, the definitions in the Chicago Zoning Ordinance shall apply. The height of any building shall also be subject to height limitations, if any, established by the Federal Aviation Administration.
- 8. The permitted Floor Area Ratio (FAR) identified in the Bulk Regulations Table has been determined using a Net Site Area of 73,033 square feet of net site area and a base FAR of 7.0. The Applicant acknowledges that the project has received a bonus FAR of 4.5, pursuant to Sec. 17-4-1000 of the Zoning Ordinance. With this bonus FAR, the total FAR for the Planned Development is 11.5. In exchange for the bonus FAR, the Applicant is required to make a corresponding payment, pursuant to Sections 17-4-1003-B & C, prior to the issuance of the first building permit for any building in the Planned Development; provided, however, if the Planned Development is constructed in phases, the bonus payment may be paid on a pro rata basis as the first building permit for each subsequent new building or phase of construction is issued. The bonus payment will be recalculated at the time of payment (including partial payments for phased developments) and may be adjusted based on changes in median land values in accordance with Section 17-4-1003-C.3.

The bonus payment will be split between three separate funds, as follows: 80% to the Neighborhoods Opportunity Fund, 10% to the Citywide Adopt-a-Landmark Fund and 10% to the Local Impact Fund. In lieu of paying the City directly, the Department may: (a) direct developers to deposit a portion of the funds with a sister agency to finance specific local improvement projects; (b) direct developers to deposit a portion of the funds with a landmark property owner to finance specific landmark restoration projects; or (c) approve proposals for in-kind improvements to satisfy the Local Impact portion of the payment.

- 9. Upon review and determination, Part II Review, pursuant to Section 17-13-0610, a Part II Review Fee shall be assessed by DPD. The fee, as determined by staff at the time, is final and binding on the Applicant and must be paid to the Department of Revenue prior to the issuance of any Part II approval.
- 10. The Site and Landscape Plans shall be in substantial conformance with the Landscape Ordinance and any other corresponding regulations and guidelines, including Section 17-13-0800. Final landscape plan review and approval will be by DPD. Any interim reviews associated with site plan review or Part II reviews, are conditional until final Part II approval.
- 11. The Applicant shall comply with Rules and Regulations for the Maintenance of Stockpiles promulgated by the Commissioners of the Departments of Streets and Sanitation, Fleet and Facility Management and Buildings, under Section 13-32-085, or any other provision of the Municipal Code of Chicago.
- 12. The terms and conditions of development under this Planned Development ordinance may be modified administratively, pursuant to Section 17-13-0611-A, by the Zoning Administrator upon the application

Applicant: MH Building LLC Address: 708-732 W Hubbard / 456-476 N Milwaukee / 461-483 N Milwaukee / 448-470 N Union / 449-467 N Union, Chicago, IL Introduced: June 22, 2022 Plan Commission: October 20, 2022

FAST\100501295.7

for such a modification by the Applicant, its successors and assigns and, if different than the Applicant, the legal title holders and any ground lessors.

In order to encourage architectural diversity and excellence in design, the Applicant will provide a detailed checklist to demonstrate and ensure that each site plan submittal substantially complies with the Design Guidelines as part of the Part II Review process. Revisions and modifications to any previously approved site plan, landscape plan or building elevations must be substantially consistent with the guidelines.

- 13. The Applicant acknowledges that it is in the public interest to design, construct and maintain the project in a manner which promotes, enables and maximizes universal access throughout the Property. Plans for all buildings and improvements on the Property shall be reviewed and approved by the Mayor's Office for People with Disabilities to ensure compliance with all applicable laws and regulations related to access for persons with disabilities and to promote the highest standard of accessibility.
- 14. The Applicant acknowledges that it is in the public interest to design, construct, renovate and maintain all buildings in a manner that provides healthier indoor environments, reduces operating costs and conserves energy and natural resources. The Applicant shall obtain the number of points necessary to meet the requirements of the Chicago Sustainable Development Policy, in effect at the time the Part II review process is initiated for each improvement that is subject to the aforementioned Policy and must provide documentation verifying compliance.
- 15. Prior to the Part II Approval (Section 17-13-0610 of the Chicago Zoning Ordinance) for any building in the Planned Development, the Applicant shall submit a site plan, landscape plan and building elevations for the specific Subarea(s) for review and approval in accordance with the Site Plan Review provisions of Section 17-13-0800 of the Chicago Zoning Ordinance. Each Site Plan Review request containing dwelling units shall adhere to the minimum requirements of 17-4-0410 On Site Open Space.

Each Site Plan Review request will include review by the Committee on Design (COD) with a presentation to COD. If at the time of the Site Plan Review request COD is not available, then DPD in consultation with the Applicant shall agree upon an appropriate Design Review Process to ensure the site plan submittal meets the approved Design Guidelines and architectural diversity standards and demonstrates excellence in design. Upon receiving Design Review recommendations, DPD will forward such comments to the Applicant. Upon receipt of the comments, the Applicant must provide a written response addressing each comment.

Once the Zoning Administrator has determined all comments have been addressed, the Site Plan Review submittal must be presented at a Chicago Plan Commission public hearing. The hearing for the Site Plan Review submittal conducted by the Plan Commission shall be as a courtesy presentation only. No binding vote, or recommendation provided by the Plan Commission is required for the Zoning Administrator to issue an approval for any Site Plan Review submittal. Review and approval by DPD and review by the Chicago Plan Commission for a courtesy presentation and comment is intended to ensure that specific development components substantially conform with the Planned Development (PD) and to assist the City in monitoring ongoing development.

No Part II approval for any portion of the Property shall be granted until Site Plan approval has been granted. Following approval by DPD, the approved Subarea Site Plan Approval Submittals, supporting

Applicant: MH Building LLC Address: 708-732 W Hubbard / 456-476 N Milwaukee / 461-483 N Milwaukee / 448-470 N Union / 449-467 N Union, Chicago, IL Introduced: June 22, 2022 Plan Commission: October 20, 2022

EAST\1905012057

data and materials shall be made part of the main file and shall be deemed to be an integral part of the PD.

After approval of the Subarea Site Plan, changes or modifications may be made pursuant to the provisions of Statement 12. In the event of any inconsistency between approved plans and the terms of the PD, the terms of the PD shall govern. Any Subarea Site Plan Approval Submittals shall, at a minimum, provide the following information:

- fully-dimensioned site plan (including a footprint of the proposed improvements);
- location and dimensions of all parking spaces and loading berths;
- fully-dimensioned building elevations;
- building sections of the improvements;
- building materials list;
- fully-dimensioned landscape plan(s);
- statistical information applicable to the subject Subarea, including floor area, the applicable floor area ratio, uses to be established, floor area devoted to all uses; building heights and setbacks;
- proposed pathway for compliance with the Chicago Sustainable Development Policy;
- if requested by DPD, a School Impact Study may be required with a future site plan submittal; and
- an approved Site Plan by CDOT (as provided in Statement 3), Fire Prevention Bureau, Mayor's Office for People with Disabilities, and the Building Departments Division of Storm water Management.

Each Site Plan Review request containing dwelling units shall provide calculations that the minimum requirements of section 17-4-0410 On Site Open Space are satisfied. Subarea Site Plan Approval Submittals shall include all other information necessary to illustrate substantial conformance to the PD.

16. Subject in all cases to the other statements, terms, regulations and provisions of this Planned Development, the Applicant shall have the right to designate additional subareas within the Planned Development from time to time in order to promote orderly development, to lacilitate financing, acquisition, leasing or disposition of the Property or relevant portions thereof, to designate zoning control or to otherwise administer this Planned Development. The designation and re-designation of subareas shall not in and of itself require an amendment to this Planned Development and shall be approved as a minor change, pursuant to Section 17-13-0611; included in such minor change, the Applicant shall provide notice of all material terms of any such designation to DPD, including the designated area and the bulk regulations that will apply therein, for DPD's administrative purposes to facilitate Part II review for any such designated subarea. In furtherance of the foregoing, and in all cases subject to the other statements, terms, regulations and provisions of this Planned Development, the Applicant may allocate or assign previously unused development rights under the Planned Development from other designated or to be designated subareas including, but not limited to, floor

Applicant: MH Building LLC Address: 708-732 W Hubbard / 456-476 N Milwaukee / 461-483 N Milwaukee / 448-470 N Union / 449-467 N Union, Chicago, IL Introduced: June 22, 2022 Plan Commission: October 20, 2022

area and floor area ratio, building height, dwelling units and parking; provided that (i) no allocated development rights per subarea may be exceeded by more than 40% above the originally approved levels and (ii) the overall regulations and limitations set forth in the Bulk Regulations and Data Table and the Plans applicable to the entirety of the Planned Development shall not be exceeded or increased as a result of any such allocation(s) or assignment(s), and (ii) all such allocation(s) or assignment(s) of development rights are subject to the terms of Section 17-13-0611.

- 17. Subject to the receipt of all necessary permits and approvals, the Applicant or its successors and assigns, shall design and construct the Proposed Public Realm improvements as depicted on the Proposed Public Realm Plan (hereinafter the "Public Realm"). Provided, however, that changes to the specific size, focation and dimensions of the Public Realm are permitted if approved as part of Site Plan Review. The Applicant, its successors and assigns and, if different than the Applicant, the legal title holders to and any ground lessors of the Property, shall be responsible for maintaining and managing the Public Realm for the purposes set forth herein, including ensuring that the Public Realm landscaping is well maintained, that the vegetation and plantings are kept in a healthy condition and that the Public Realm for inferent liability insurance coverage for the operation of the Public Realm for public use.
- 18. The Applicant acknowledges that it is the policy of the City to maximize opportunities for Minority and Women-owned Business Enterprises ("M/WBEs") and city residents to compete for contracts and jobs on construction projects approved through the planned development process. To assist the city in promoting and tracking such M/WBE and city resident participation, an applicant for planned development approval shall provide information at three points in the city approval process. First, the applicant must submit to DPD, as part of its application for planned development approval, an M/WBE Participation Proposal. The M/WBE Participation Proposal must identify the applicant's goals for participation of certified M/WBE firms in the design, engineering and construction of the project, and of city residents in the construction work. The city encourages goals of (i) 26% MBE and 6% WBE participation (measured against the total construction budget for the project or any phase thereof), and (ii) 50% city resident hiring (measured against the total construction work hours for the project or any phase thereof). The M/WBE Participation Proposal must include a description of the Applicant's proposed outreach plan designed to inform M/WBEs and city residents of job and contracting opportunities. Second, at the time of the Applicant's submission for Part II permit review for the project or any phase thereof, the Applicant must submit to DPD (a) updates (if any) to the Applicant's preliminary outreach plan, (b) a description of the Applicant's outreach efforts and evidence of such outreach, including, without limitation, copies of certified letters to M/WBE contractor associations and the ward office of the alderman in which the project is located and receipts thereof; (c) responses to the Applicant's outreach efforts, and (d) updates (if any) to the applicant's M/WBE and city resident participation goals. Third, prior to issuance of a Certificate of Occupancy for the project or any phase thereof, the Applicant must provide DPD with the actual level of M/WBE and city resident participation in the project or any phase thereof, and evidence of such participation. In addition to the forgoing, DPD may request such additional information as the department determines may be necessary or useful in evaluating the extent to which M/WBEs and city residents are informed of and utilized in planned development projects. All such information will be provided in a form acceptable to the Zoning Administrator. DPD will report the data it collects regarding projected and actual employment of M/WBEs and city residents in planned development projects twice yearly to the Chicago Plan Commission and annually to the Chicago City Council and the Mayor.

Applicant: MH Building LLC

Address: 708-732 W Hubbard / 456-476 N Milwaukee / 461-483 N Milwaukee / 448-470 N Union / 449-467 N Union, Chicago, IL Introduced: June 22, 2022 Plan Commission: October 20, 2022

19. Applicant acknowledges and agrees that the rezoning of the Property from M2-3 Light Industry District and C1-5 Neighborhood Commercial District to the DX-7 Downtown Mixed-Use and then to this Planned Development ("PD") No._____ is an "entitlement" that triggers the requirements of Section 2-44-085 of the Municipal Code of Chicago (the "ARO"). The PD is located in a "downtown district" within the meaning of the ARO and permits the construction of 1,159 dwelling units. The Applicant intends to construct up to 1,159 units in multiple rental buildings (the "Project").

Developers of rental projects in downtown districts with 30 or more units must provide between 10% and 20% of the units in the residential development as affordable units, depending on the average depth of affordability provided, as described in subsection (F)(2) of the ARO. Regardless of the applicable percentage of affordable units in the rental project, developers must construct at least 25% of the affordable units on-site and another 25% on-site or off-site (collectively, the "Required Units"), and may satisfy the balance of their affordable housing obligation through: (a) the establishment of additional on-site or off-site affordable units; (b) payment of a fee in lieu of the establishment of on-site or off-site affordable units; or (c) any combination thereof. All on-site affordable units must be accessible dwelling units, as required under subsection (W)(10) of the ARO, and developers must give preference in leasing accessible units to people with disabilities, as specified in the ARO rules. All off-site affordable units must have at least two bedrooms and must be located in a downtown district, inclusionary housing area, or community preservation area. Whether on-site or off-site, developers must give preference in leasing affordable units of two bedrooms or more to multi-person households, as specified in the ARO rules. If a residential project is located in a transit-served location, off-site units must be located in a substantially comparable transit-served location.

The Applicant has elected the 20% option as set forth in the chart in subsection (F)(2) of the ARO. As a result, the Applicant's affordable housing obligation is 231.8 affordable units (20% of 1,159) and half of those affordable units are Required Units. Pursuant to subsection (T) of the ARO, the Applicant must provide an additional unit on-site or off-site to satisfy the fractional obligation. The Applicant has agreed to satisfy its affordable housing obligation by providing all 232 affordable units in the rental building in the PD, as set forth in the Affordable Housing Profile (AHP) attached hereto. The Applicant agrees that the affordable rental units must be affordable to households with a range of incomes averaging 60% of the Chicago Primary Metropolitan Statistical Area Median Income (AMI), as updated annually, provided that (x) the maximum income level for any affordable unit may not exceed 80% of the AMI, (y) at least one-third (or 77 units) must be affordable to households at or below 50% of the AMI, of which one-sixth (or 13 of the 77 units) must be affordable to households at or below 40% of the AMI, and (z) all income levels must be multiples of 10% of the AMI.

If the Applicant requests any material change to its method of compliance with the ARO, such as locating affordable units off-site instead of on-site or changing the target affordability level after the passage of this PD, DOH may adjust the AHP as requested, in accordance with the ARO, without amending the PD, provided however, the Applicant must update and resubmit the revised AHP to DOH for review and approval and, at DOH's request, provide an informational presentation to Plan Commission on such change. Prior to the issuance of any building permits for any residential building in the PD, including, without limitation, excavation or foundation permits, the Applicant must execute and record an Inclusionary Housing Agreement ("IHA") in accordance with subsection (N) of the ARO. The terms of the IHA and any amendments thereto are incorporated herein by this reference. The Applicant acknowledges and agrees that the IHA will be recorded against the PD, and will constitute a lien against such property. The Commissioner of DOH may enforce remedies for any breach of this

Applicant: MH Building LLC Address: 708-732 W Hubbard / 456-476 N Milwaukee / 461-483 N Milwaukee / 448-470 N Uuion / 449-467 N Union, Chicago, IL Introduced: June 22, 2022 Plan Commission: October 20, 2022 Statement 19, including any breach of any IHA, and enter into settlement agreements with respect to any such breach, subject to the approval of the Corporation Counsel, without amending the PD.

This statement does not include all ARO requirements and options. It is intended to provide an overview of the application of the ARO to this PD. In the event of any conflict between this statement and the terms and conditions of the ARO, the ARO shall govern.

20. This Planned Development shall be governed by Section 17-13-0612. Should this Planned Development ordinance lapse, the Zoning Administrator shall initiate a Zoning Map Amendment to rezone the property to the DX-7 Downtown Mixed-Use District.

Final for Publication

Applicant: MH Building LLC Address: 708-732 W Hubbard / 456-476 N Milwaukee / 461-483 N Milwaukee / 448-470 N Union / 449-467 N Union, Chicago, IL Introduced: June 22, 2022 Plan Commission: October 20, 2022

RESIDENTIAL-BUSINESS PLANNED DEVELOPMENT NO. _____ BULK REGULATIONS AND DATA TABLE

Gross Site Area (sf):	128,995
Area in Public Right of Way (sf):	54,514
Net Site Area (st):	74,481 (includes 1,448 sf of public right-of way to be vacated in Subarca B)
Subarca A:	22,609
Subarea B:	32,829
Subarea C:	19,043
Maximum Floor Area Ratio:	11.5
Subarea A:	9.6
Subarea B:	9.3
Subarea C:	17.4
Maximum Number of Dwelling Units:	1,159
Subarea A:	337
Subarca B:	317
Subarea C:	505
Minimum Parking:	175
Subarca A:	51
Subarca B:	48
Subarea C:	76
Maximum Height:	
Subarca A:	350'
Subarea B:	400'
Subarea C:	500'

Applicant: MH Building LLC Address: 708-732 W Hubbard / 456-476 N Milwaukee / 461-483 N Milwaukee / 448-470 N Union / 449-467 N Union, Chicago, IL Introduced: June 22, 2022 Plan Commission: October 20, 2022

EAST\190501295-7

.

`

Minimum Loading:

Subarea A:	1 (10'x25')
Subarea B:	2 (10'x25')
Subarea C:	l (10'x25')

Minimum Bicycle Parking:

Residential:

.

Subarea A	1 per 2 auto spaces
Subarea B	1 per 2 auto spaces
Subarea C	1 per 2 auto spaces
	Note: Per 17-10-0102-B-2 residential buildings must contain at least one bicycle parking space per dwelling unit
Non-Residential:	
Subarea A	1 per 10 auto spaces
Subarea B	l per 10 auto spaces
Subarea C	1 per 10 auto spaces
	Note: Per 17-10-0102-B-2 non-residential buildings must contain at least one bicycle parking space for each automobile parking space that would otherwise be required under the applicable standards of Section 17-10-0200
Minimum Sctbacks:	Per plans

Final for Publication

Applicant: MH Building LLC Address: 708-732 W Hubbard / 456-476 N Milwaukee / 461-483 N Milwaukee / 448-470 N Union / 449-467 N Union, Chicago, IL Introduced: June 22, 2022 Plan Commission: October 20, 2022

ARO Affordable Housing Profile Form (AHP)

Submit this form for projects that are subject to the ARO or Pilsen/Little Village Pilot Ordinances. More information is available online at www.cityofchicago.gov/ARO. Submit completed form to the Department of Housing (DOH) via e-mail at ARO@cityofchicago.org.

Date: 8/24/2022 DEVELOPMENT INFORMAT Development Name: MH Buil	ding LL		
Development Address: 708-7 Zoning Application Number, if If you are working with a Plann	applical	ble: #21043	Ward 27 me? Fernando Espinoza
Type of City Involvement check all that apply		City Land Financial Assistance Zoning increase	 Planned Development (PD) Transit Served Location (TSL) project

REQUIRED ATTACHMENTS, the AHP will not be reviewed until all required docs are received

×	ARO Web	Form completed	and attached -	or submitted	online or
---	---------	----------------	----------------	--------------	-----------

X ARO "Affordable Unit Details and Square Footage" worksheet completed and attached (Excel)

If ARO units proposed, Dimensioned Floor Plans with affordable units highlighted are attached (pdf)

If ARO units proposed are off-site, required attachments are included (see next page)

If ARO units are CHA/Authorized Agency units, signed acceptance letter is attached (pdf)

DEVELOPER INFORMATION

Developer Name: MH Building LLC Developer Contact: Riley McChesney Developer Address: 917 W Washington Blvd Ste 308 Developer Email: development@shapack.com Attorney Name: DLA Piper Attorney Contact: Katie Jahnke Dale Attorney Phone: (312) 368-2153 Attorney Email: katie.dale@us.dlapiper.com

TIMING

Estimated date marketing will begin: TBD Estimated date of building permit*: TBD Estimated date ARO units will be complete: TBD

*the in-lieu fee, recorded covenant and \$5,000 per unit administration fee (for off-site units) are required prior to the issuance of any building permits, including the foundation permit.

PROPOSED UNITS MEET REQUIREMENTS (to be executed by Developer & ARO Project Manager)

Rid M'ling	8/23/22
Developer or their agent	Date
<i>14</i>	9/22/2022
Ricardo Lopez, DOH	Date

and an exam



ARO Web Form

Applicant Contact Information Name: Riley McChesney Email: rmcchesney@shapack.com

Development Information			
Address	Submitted Da	te: 08/24/2022	
Number From: 708	Number To: 732	Direction: W	
Street Name: Hubbard	Pos	stal Code: 60654	
Development Name MH Building LLC			
Are you rezoning to downtown Is your project subject to the A			
Information			
Ward: 27 ARO Z	cone: Downtown		
Details			
ARO Trigger: Zoning change a	nd planned development		
Total Units: 1,159			
Development Type: Rent			
Date Submitted: 08/24/2022			

Requirements

ARO Units: 232 Affordable Units (20% of 1,159 total units)

How do you intend to meet your ARO obligation for the First ARO Units?On-Site: 232Off-Site: 0On-Site to CHA or Authorized agency: 0Off-Site to CHA or Authorized agency. 0Total Units: 232Off-Site to CHA or Authorized agency. 0

Income Mix:

Option 1: 38 units at 80% AMI, 39 units at 70% AMI, 78 units at 60% AMI, 39 units at 50% AMI, 38 units at 40% AMI

Option 2: 39 units at 80% AMI, 39 units at 70% AMI, 76 units at 60% AMI, 39 units at 50% AMI, 39 units at 40% AMI

Affordable Units by Sub-Area


Subarea A: 67.4 ARO Units (20% of 337 total units) Subarea B: 63.4 ARO Units (20% of 317 total units) Subarea C: 101 ARO Units (20% of 505 total units)

THIS IS A PRELIMINARY APPROVED AHP, WHICH WILL BE REVISED WHEN FURTHER PROJECT DETAILS ARE DETERMINED.

Part for

09/27/2022

Ricardo Lopez, ARO Project Manager, DOH



All croiccts with proposed ARO units must complete this tab

All projects with prepe	All projects with preposed AKU units must complete this tap	plete this tab
	Market Rate Units . ARO On-site Units	ARO On-site Units
Parking	TBD [TBD, same as market rate?
Laundry	TBD	. TBD, same as market rate
Appliances		
Refrigerator	TBD .	T8D; comparable to market rate
oge/EnergyStGr/make/model/color		
Dishwasher	TBD	TBD comparable to market rate
age/EnergyStar/moke/model/color		
Stove/Oven	Tan	TBD comparable to market rate
oge/EnergyStar/make/model/color		
Microwave	UBC D	TBD comparable to market rate
age/EnergyStar/make/model/color	2	
Bathroom(s)		
how many?	TBD	TBD, same as market rate
Half bath? Full bath?		
Kitchen countertops,	TBD	TBD comparable to market rate
שמנהנימן		
Flooring	сат	TBD comparable to market rate
material		
HVAC	T8D	TBD, same as market rate
Other	TBD .	TBD, comparable to market rate

.

			Sumi	Summary			,
		market rate			On-Site /	On-Site ARO Units	
unit type	how Many?	% of total	avg square footage	ћоw та∩у?•	% of total	avg square footage	affordable v. market square foctage*
studio	231.	25%	200	58	25%	425	35%
one-bed	464	50%	650	116	56%	553	85%
two-bed	-185	20%	1,050	27	20%	893	85%
three-bed	.46	%S	1,650	11	5%	1,403	85%
four-bed	0	%0	0	0	%0	0	%0
*ARO unit p	vercentages	ARO unit percentages, by unit type, should reflect corresponding matket rate	pe, should	reflect corr	esponding.	market rate	

percentages (for example, if 20% of market rate units are studios, incughly 10% of ARO units can be studios)

"The average affordable square footage should be 85% or greater of market-rate square footage for comparable unit type. Dff-site units must meet minimum unit sizes specified in the Design Guidelines

Design Guidelines

Introduction

Purpose

All developments within the planned development must substantially comply with the design standards and guidelines outlined in Section 17-8-0900 of the Zoning Ordinance. The guidelines listed below provide additional standards for buildings and the public realm, to complement the specific context of this/these planned development(s). These guidelines also provide a foundation for the review of individual projects to ensure each element within NOMA upholds the goals for the entire development, and with the design standards and guidelines outlined in the Chicago Zoning Ordinance.

The guidelines support the idea that each building should reflect its own position, program, and function within the development, but should also respect the patterns and relationships with adjacent buildings, open spaces, and the surrounding community.

Public Realm Guidelines

Public Realm and Open Space Framework

Incorporate open space that encourages public gathering spaces, seating elements and connection pathways, or "Mews", to create a network of secondary circulation offering a pedestrian experience unique to NOMA.

Applicant: MH Building LLC

Address: 708-732 W Hubbard / 456-476 N Milwaukee / 461-483 N Milwaukee / 448-470 N Union / 449-467 N Union Intro. Date: June 22, 2022 CPC Date: October 20, 2022

- A variety of open spaces shall be designed for use by the public with a variety of special qualities and functional programs.
- b. Where feasible, accommodate street art to create an identity and character unique to NOMA and provide implied wayfinding.
- c. Open space landscape design shall include a variety of different native and non-invasive trees, shrubs and perennials that provide seasonal interest.
- d. Open spaces should be designed with pedestrian priority and avoid parking and service entrances.
- e. Provide public and accessible design to connect open spaces to street network.
 Stair and ramp design shall avoid blank walls.

Hardscape Open Space

Incorporate a variety of hardscaped open spaces that are integrated throughout the development offering connective areas to the community consistent with and promoting the success of the Open Space Framework guidelines.

- a. Hardscape spaces should be visible, publicly accessible and promote interaction with both the streets and the programming of adjacent buildings.
- Hardscape spaces that offer potential for open space activation through programing, such as café areas and with the potential for seasonal programming



such as farmers markets and community events.

- c. Hardscape should be designed with a variety of spatial qualities, including open to the sky or covered at varying heights to promote opportunities for a variety of experiences and functions.
- d. Hardscape spaces that incorporate native plantings and permeable surfaces where possible for best practices of stormwater management.

Street Design and Streetscapes

- a. Intersection design shall prioritize pedestrian crossing and movement, particularly at secondary streets.
- b. Street-specific elements shall be reviewed by and approved by CDOT at each phase of development to ensure that they follow standards and reach the best use of the public way.
- c. Where feasible on site, consider permeable paving and other natural stormwater management strategies.
- d. Where feasible, street design will include landscape zone and parkway trees.

The Mews

- a. Where feasible and appropriate, secondary public pedestrian Mews are to be incorporated, creating a network of connectors between open spaces and other significant neighborhood elements.
- b. Mews are generally to be designed as open spaces that serve as connectors,

expand the street experience, and enhance the public realm.

c. Design should enhance, not detract from, the vibrancy and activity of city streets and the pedestrian experience.

Ground Floor Guidelines

Street Level Activation

- a. Reserve ground level of buildings for the most active and public functions.
- b. Programming of ground floor should consider and complement the character and qualities of adjacent open spaces and streets. The uses should enhance the public realm and the public realm help activate the uses.
- c. Visually connect the ground floor program with the adjacent public realm.
- d. Public entrances are to be visible from the street and easily accessible and evident in daytime and night.
- e. Where feasible, incorporate vision glass and well-lit spaces on the ground level.
- f. Incorporate high-quality building materials and pedestrian-scaled details at the ground level.
- g. Tenant signage for each building should be considered as part of the façade design to ensure consistency of placement, size, materials, and method of illumination.

Service and Parking

 a. Services areas to be located to not negatively impact important streets, building entrances, or the pedestrian experience.

Applicant: MH Building LLC Address: 708-732 W Hubbard / 456-476 N Milwaukee / 461-483 N Milwaukee / 448-470 N Union / 449-467 N Union Intro. Date: June 22, 2022 CPC Date: October 20, 2022

Final for Publication

EASI\1959391981

- b. Access to loading and parking should not occur directly from city streets unless constrained by specific site conditions.
- c. Curb cuts should not exceed 20' in width for service entrances unless constrained by specific site condition. Parking garage entrances should not exceed the minimum required.
- d. Vehicle drop-off zones are to be coordinated with primary building entrances.
- Parking at ground level should be avoided unless adequately lined on all street frontage with programable building area.

Built Form Guidelines

Base Building / Podium

- Buildings are to enhance the urban fabric and character of NOMA, inclusive of new developments and neighborhood character buildings.
- b. The podiums shall complement one another in both scale and materiality without duplication. The design should strike a balance between cohesion and variation of building expression across the entire site.
- Setbacks between podium and tower should vary in height across the site and consider immediate adjacency to neighborhood character buildings.
- d. Design podium rooftops as participatory spaces accommodating building amenities and landscaping.
- e. When parking is located within a building podium, incorporate screening materials

consistent with the building façade materials.

 f. Where appropriate incorporate balconies, amenity space at building setbacks, roof top terrace, to maximize recreational space.

Height and Massing

- a. Stagger taller buildings to maximize views and sunlight exposure.
- b. Taller buildings should consider orientation and slenderness.
- c. Building massing shall achieve a varied and distinctive skyline.
- d. Building heights shall be complimentary to the scale of surrounding neighborhoods.
- e. All rooftop mechanical systems should be concealed from pedestrian view within and architectural enclosure consistent with the overall building.
- f. To preserve access to sunlight, building towers should prioritize separation between them.

Material Guidelines for Buildings

- Building façade designs shall complement one another in articulation and materiality. The design should strike a balance between cohesion and variation of building expression across the entire site.
- b. Building materials used on new buildings shall be informed by the building materials on other existing buildings in the surrounding neighborhood but not necessarily used in the same way.

Applicant: MH Building LLC Address: 708-732 W Hubbard / 456-476 N Milwaukee / 461-483 N Milwaukee / 448-470 N Union / 449-467 N Union Intro. Date: June 22, 2022 CPC Date: October 20, 2022

Final for Publication

EAST\195939198.1

Final for Pulomanness

- c. Promote the architectural and urban design, sustainability, longevity and creative expression with visionary design and high-quality materials.
- d. Colors and finishes of the materials should reinforce the neighborhood character and identity.
- e. Buildings should not be clad in lowquality materials with low aesthetic value-such as EIFS, CMU, vinyl, or metal siding.

Building Performance

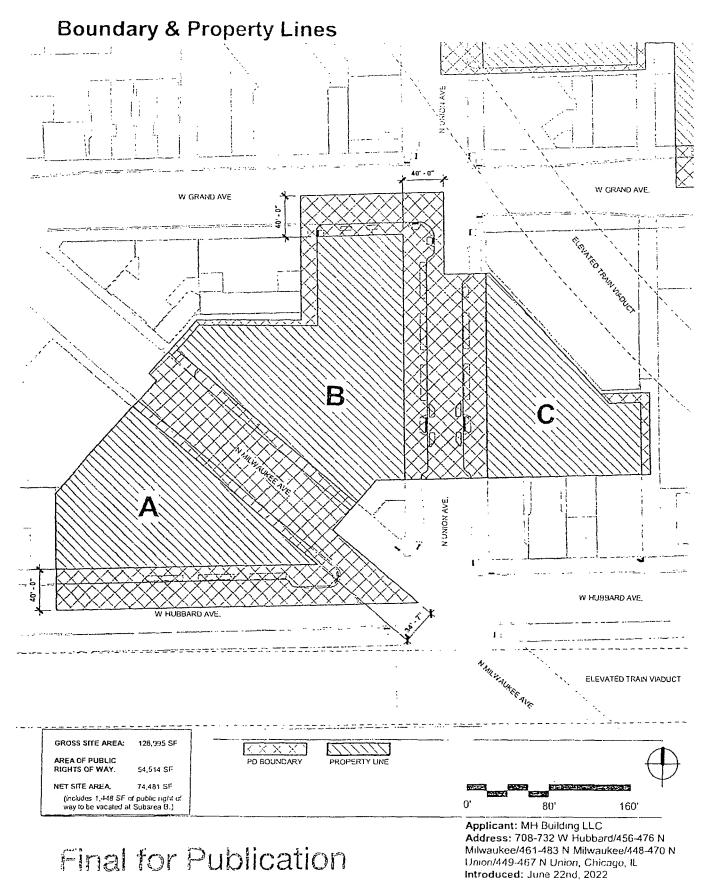
- Building enclosure should utilize environmentally responsible design by reducing heat loads and maximizing occupant comfort.
- b. Prioritize energy efficiency and human health.

- End -

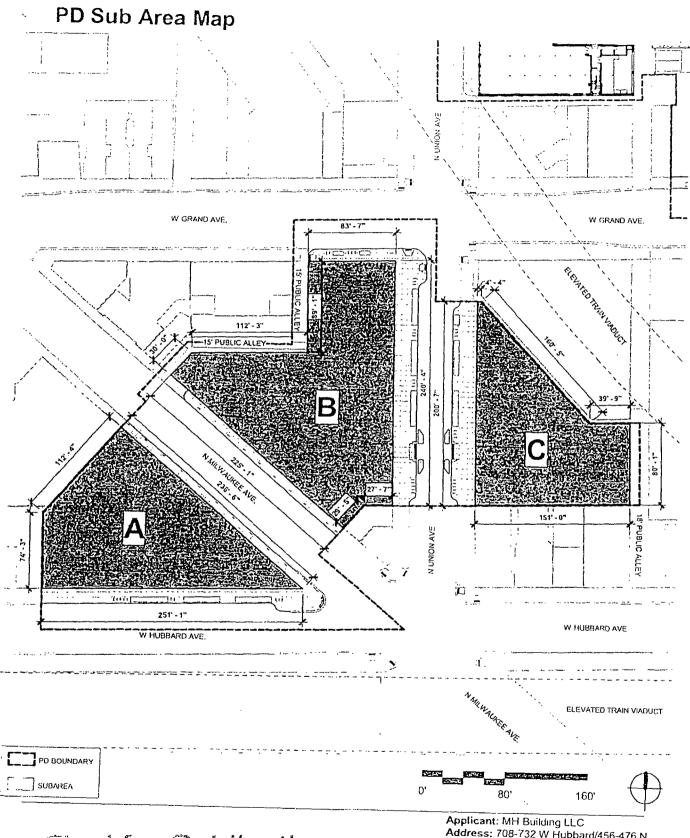
Final for Publication

Applicant: MH Building LLC Address: 708-732 W Hubbard / 456-476 N Milwaukee / 461-483 N Milwaukee / 448-470 N Union / 449-467 N Union Intro. Date: June 22, 2022 CPC Date: October 20, 2022

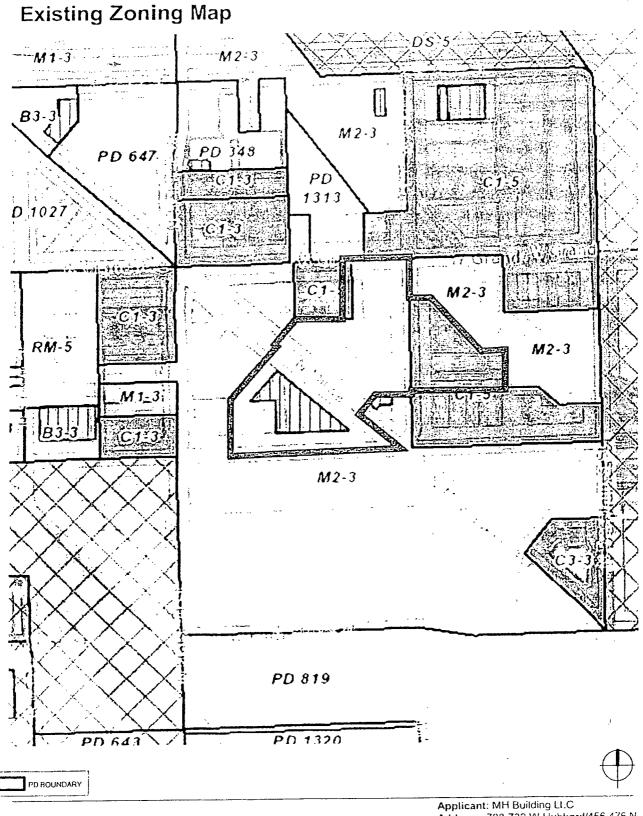
EAST\195939198.1



Plan Commission: October 20th, 2022

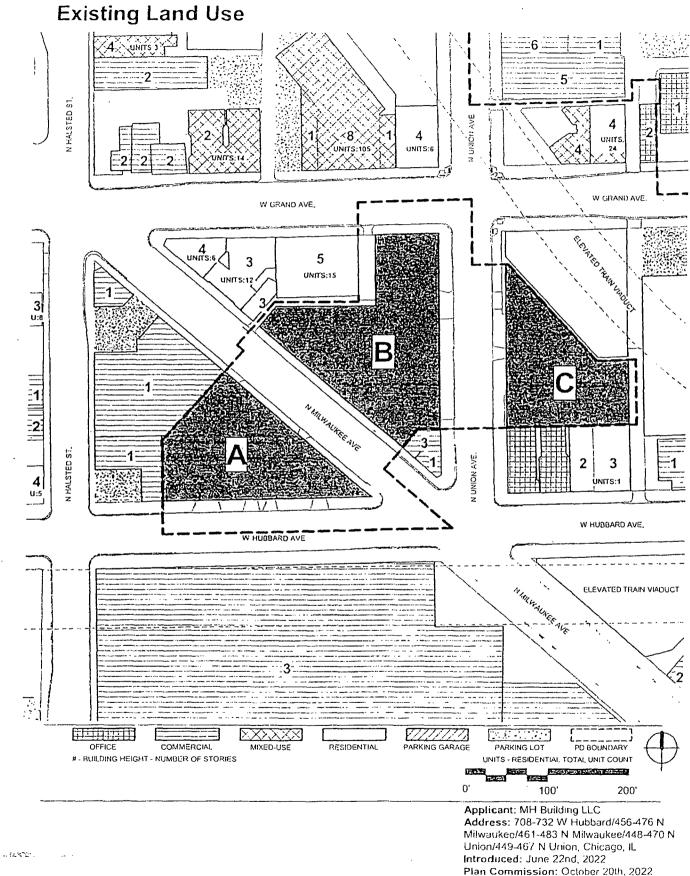


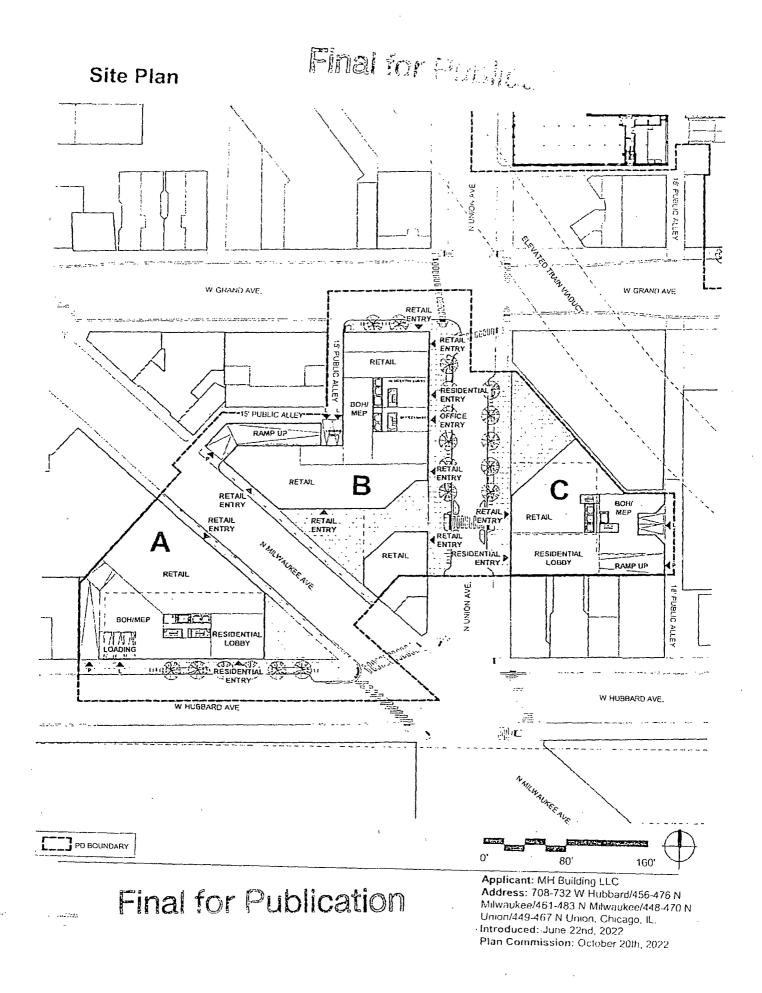
Applicant: MH Building LLC Address: 708-732 W Hubbard/456-476 N Milwaukee/461-483 N Milwaukee/448-470 N Union/449-467 N Union, Chicago, IL. Introduced: June 22nd, 2022 Plan Commission: October 20th, 2022

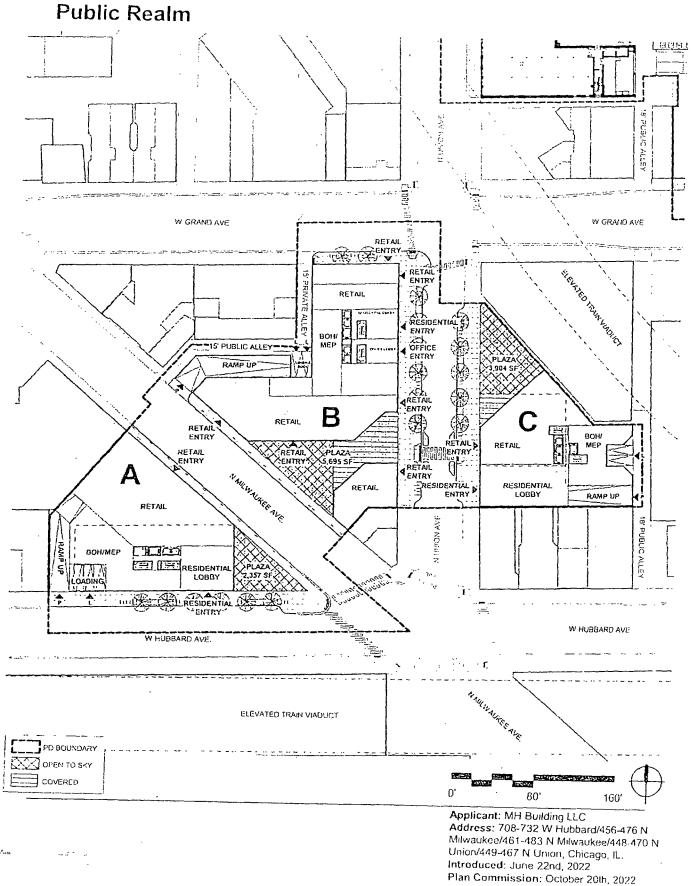


- mai for rublication

Applicant: MH Building LLC Address: 708-732 W Hubbard/456-476 N Milwaukee/461-483 N Milwaukee/448-470 N Union/449-467 N Union, Chicago, IL Introduced: June 22nd, 2022 Plan Commission: October 20th, 2022









DEPARTMENT OF PLANNING AND DEVELOPMENT CITY OF CHICAGO

MEMORANDUM

To: Alderman Tom Tunney Chairman, City Council Committee on Zoning

From: Maurice D. Cox

Chicago Plan Commission

Date: October 20, 2022

Re: Proposed Residential-Business Planned Development 708-732 W Hubbard, 456-476 N Milwaukee, 461-483 N Milwaukee, and 448-470 N Union / 449-467 N Union.

On October 20, 2022, the Chicago Plan Commission recommended approval of the proposed Planned Development, submitted by MH Building LLC. A copy of the proposed ordinance, planned development statements, bulk table and exhibits are attached. I would very much appreciate your assistance in having this introduced at the next possible City Council Committee on Zoning.

Also enclosed is a copy of the staff report to the Plan Commission which includes the Department of Planning and Development, Bureau of Zoning recommendation and a copy of the resolution. If you have any questions in this regard, please do not hesitate to contact Fernando Espinoza at 312-744-0755 or via email @ Fernando.espinoza@cityofchicago.org.

Cc: PD Master File (Original PD, copy of memo)