

City of Chicago



SO2022-644

Office of the City Clerk **Document Tracking Sheet**

Meeting Date:

2/23/2022

Sponsor(s):

Brookins (21)

Type:

Ordinance

Title:

Zoning Reclassification Map No. 20-F at 8147 S Vincennes Ave, 8134-8158 S Vincennes Ave and 442-450 W 82nd St

Committee(s) Assignment:

Committee on Zoning, Landmarks and Building Standards



SUBSTITUTE ORDINANCE

BE IT ORDAINED BY THE CITY COUNCIL OF THE CITY OF CHICAGO:

SECTION 1. That the Chicago Zoning Ordinance be amended by changing all the M1-1 Limited Manufacturing/Business Park District, RS-3 Residential Single Unit (Detached House) District and Institutional Planned Development # 783 symbols and indications as shown on Map Number 20-F in the area bounded by:

beginning along West 81st Street; South Stewart Avenue; West 83rd Street; South Vincennes Avenue, West 82nd Street; a line 148.58 feet west of South Vincennes Avenue running to the northeast a distance of 97 feet on a bearing of N.8 degrees, 24 minutes, 53 seconds; a line 97 feet north of and parallel to West 82nd Street; a line 197.65 feet west of South Vincennes Avenue running southwest for a distance of 97.34 feet on a bearing of S.4 degrees, 26 minutes, 50 seconds; West 82nd Street; a line from a point 311.65 feet west of South Vincennes running northeast for a distance of 135.70 feet, to a point 312.66 feet west of South Vincennes Avenue; the north right-of-way line of the alley next north of and parallel to West 82nd Street as extended; a line 82.80 feet east of and parallel to South Normal Avenue; a line 25 feet north of and parallel to the alley next north of West 82nd Street; South Normal Avenue; and a line 121.50 feet north of the south right-of-way line of the alley next north of West 82nd Street; South Normal Avenue; and a line 121.50 feet north of the south right-of-way line of the alley next north of West 82nd Street and perpendicular thereto (ToB),

to those of an RT-4 Residential Two-Flat, Townhouse and Multi-Unit District which is hereby established in the area above.

SECTION 2. That the Chicago Zoning Ordinance be amended by changing all the RT-4 Residential Two-Flat, Townhouse and Multi-Unit District symbols and indications as shown on Map Number 20-F in the area bounded by:

beginning along West 81st Street; South Stewart Avenue; West 83rd Street; South Vincennes Avenue; West 82nd Street; a line 148.58 feet west of South Vincennes Avenue running to the northeast a distance of 97 feet on a bearing of N.8 degrees, 24 minutes, 53 seconds; a line 97 feet north of and parallel to West 82nd Street; a line 197.65 feet west of South Vincennes Avenue running southwest for a distance of 97.34 feet on a bearing of S.4 degrees, 26 minutes, 50 seconds; West 82nd Street; a line from a point 311.65 feet west of South Vincennes running northeast for a distance of 135.70 feet, to a point 312.66 feet west of South Vincennes Avenue; the north right-of-way line of the alley next north of and parallel to West 82nd Street as extended; a line 82.80 feet east of and parallel to South Normal Avenue; a line 25 feet north of and parallel to the alley next north of West 82nd Street; South Normal Avenue; and a line 121.50 feet north of the south right-of-way line of the alley next north of West 82nd Street; South Normal Avenue; and a line 121.50 feet north of the south right-of-way line of the alley next north of West 82nd Street and perpendicular thereto (ToB),

FIN PUBLICATION

to those of Institutional Planned Development Number 783, As Amended, which is hereby established in the area above described, subject to such Use and Bulk Regulations as set forth in the Plan of Development herewith attached and made a part hereof and to no others.

SECTION 3. This ordinance shall be in full force and effect from and after its passage and due publication.

Applicant: Alderman Howard J. Brookins on behalf of the Chicago Board of Education

Address: 8147 S. Vincennes Avenue ("Simeon Career Academy", also with an address range

of 401-17 W. 81st St., 8000-8264 S. Stewart Ave., 404-48 W. 83rd St. and 8101-8239 S. Vincennes Ave.), and 442-54 W. 82nd St., 460-504 W. 82nd St., 8133-41 S. Normal Ave., and 8134-8158 S. Vincennes Avenue

Introduced: February 23, 2022 Plan Commission: October 20, 2022



Institutional Planned Development Number 783, As Amended. Plan Of Development Statements.

- 1. The area delineated herein as an Institutional Planned Development # 783, As Amended, consists of approximately 415,336 square feet (9.53 acres) net site area which is depicted on the attached Planned Development Boundary and Property Line Map.
- 2. The requirements, obligations and conditions contained within this Planned Development shall be binding upon the Applicant, its successors and assigns and, if different than the Applicant, the legal title holders, and any ground lessors. All rights granted hereunder to the Applicant shall inure to the benefit of the Applicant's successors and assigns and, if different than the Applicant, the legal title holder, and any ground lessors. Furthermore, pursuant to the requirements of Section 17-8-0400 of the Chicago Zoning Ordinance, the Property, at the time of application for amendments, modifications, or changes (administrative, legislative, or otherwise) to this Planned Development are made, shall be under single ownership or designated control. Single designated control is defined in Section 17-8-0400 of the Zoning Ordinance.
- 3. All applicable official reviews, approvals or permits are required to be obtained by the Applicant or its successors, assignces, or grantees. Any dedication or vacation of streets or alleys or grants of casements or any adjustment of the right-of-way shall require a separate submittal to the Department of Transportation on behalf of the Applicant or its successors, assign or grantees.

Any requests for grants of privilege, or any items encroaching on the public way, shall be in compliance with the Plans.

Ingress or egress shall be pursuant to the Plans and may be subject to the review and approval of the Departments of Planning and Development (DPD) and Transportation. Closure of all or any public street or alley during demolition or construction shall be subject to the review and approval of the Department of Transportation.

All work proposed in the public way must be designed and constructed in accordance with the Department of Transportation Construction Standards for Work in the Public Way and in compliance with the Municipal Code of the City of Chicago. Prior to the issuance of any Part II approval, the submitted plans must be approved by the Department of Transportation.

Pursuant to a negotiated and executed Perimeter Restoration Agreement ("Agreement") by and between the City's Department of Transportation's Division of Infrastructure Management and the Applicant, the Applicant shall provide improvements and restoration of all public way adjacent to the property, which may include, but not be limited to, the following as shall be reviewed and determined by CDOT's Division of Infrastructure Management:

Applicant: Alderman Howard J. Brookins on behalf of the Chicago Board of Education

Address: 8147 S. Vincennes Avenue ("Simeon Career Academy", also with an address range

of 401-17 W. 81st St., 8000-8264 S. Stewart Ave., 404-48 W. 83rd St. and 8101-8239 S. Vincennes Ave.), and 442-54 W. 82nd St., 460-504 W. 82nd St., 8133-41 S

Normal Ave., and 8134 -8158 S. Vincennes Avenue

Introduced: February 23, 2022 Plan Commission. October 20, 2022

Full width of street

Full width of alleys

Curb and gutter

Pavement markings

Sidewalks

ADA crosswalk ramps

Parkway & landscaping

The Perimeter Restoration Agreement was executed prior to any CDOT and Planned Development Part II review permitting. The Agreement reflects that all work must comply with current Rules and Regulations and must be designed and constructed in accordance with the CDOT Construction Standards for work in the Public Way and in compliance with the Municipal Code of Chicago Chapter 10-20. Design of said improvements should follow the CDOT Rules and Regulations for Construction in the Public Way as well as The Street and Site Plan Design Guidelines. Any variation in scope or design of public way improvements and restoration must be approved by CDOT.

- This planned development consists of fifteen (15) statements; a Bulk Regulations and Data Table; and an Existing Zoning Map; an Existing Land-Use Map; a Planned Development Boundary and Property Line Map; an Overall Site/Landscape Plan; an Overall Landscape Plan; a Driver's Ed Site/Landscape Plan; a Driver's Ed Landscape Plan; and Building Elevations prepared by David Mason Associates, dated October 20, 2022. Full-size sets of the Site/Landscape Plan and Building Elevations are on file with the DPD. The planned development is applicable to the area delineated herein and these and no other zoning controls shall apply. In any instance where a provision of the planned development conflicts with the Chicago Building Code, the Building Code shall control. This Planned Development conforms to the intent and purpose of the Zoning Ordinance, and all requirements thereto, and satisfies the established criteria for approval as a Planned Development. In case of a conflict between the terms of this Planned Development Ordinance and the Zoning Ordinance, this Planned Development Ordinance shall control.
- 5. The uses permitted within the area delineated herein as "Institutional Planned Development # 783, As Amended," shall be educational and recreational facilities, including driver's education, and offices, accessory parking, and related uses incidental thereto.
- 6. On-Premise signs and temporary signs, such as construction and marketing signs, shall be

Applicant:

Alderman Howard J Brookins on behalf of the Chicago Board of Education

Address:

8147 S. Vincennes Avenue ("Simeon Career Academy", also with an address range of 401-17 W. 81st St., 8000-8264 S. Stewart Ave., 404-48 W. 83rd St. and 8101-8239 S. Vincennes Ave.), and 442-54 W. 82nd St., 460-504 W. 82nd St., 8133-41 S.

Normal Ave., and 8134 -8158 S. Vincennes Avenue

Introduced:

February 23, 2022

Plan Commission:

October 20, 2022

FINAL FUR FUDLICATION

permitted within the Planned Development, subject to the review and approval of the DPD. Off-Premise signs are prohibited within the boundary of the Planned Development.

- 7. For purposes of height measurement, the definitions in the Zoning Ordinance shall apply. The height of any building shall also be subject to height limitations, if any, established by the Federal Aviation Administration.
- 8. The maximum permitted Floor Area Ratio ("FAR") for the site shall be in accordance with the attached Bulk Regulations Table. For the purposes of FAR calculations and measurements, the definitions in the Zoning Ordinance shall apply. The permitted FAR identified in the Bulk Regulations Table has been determined using a Net Site Area of 415,336 square feet.
- 9. The Site and Landscape Plans shall be in substantial conformance with the Landscape Ordinance and any other corresponding regulations and guidelines. Final landscape plan review and approval will be by the DPD. Any interim reviews associated with site plan review or Part II reviews, are conditional until final Part II approval.
- 10. The Applicant shall comply with Rules and Regulations for the Maintenance of Stockpiles promulgated by the Commissioners of the Departments of Streets and Sanitation, Environment and Buildings, under Section 13-32-125 of the Municipal Code, or any other provision of that Code.
- 11. The terms and conditions of development under this Planned Development ordinance may be modified administratively, pursuant to section 17-13-0611-A of the Zoning Ordinance by the Zoning Administrator upon the application for such a modification by the Applicant, its successors and assigns and, if different than the Applicant, the legal title holders, and any ground lessors.
- 12. The Applicant acknowledges that it is in the public interest to design, construct and maintain the project in a manner which promotes, enables, and maximizes universal access throughout the Property. Plans for all buildings and improvements on the Property shall be reviewed and approved by the Mayor's Office for People with Disabilities to ensure compliance with all applicable laws and regulations related to access for persons with disabilities and to promote the highest standard of accessibility.
- 13. The Applicant acknowledges that it is in the public interest to design, construct, renovate and maintain all buildings in a manner that provides healthier indoor environments, reduces operating costs, and conserves energy and natural resources. Any new construction must be in substantial compliance with the current City of Chicago Sustainable Development Policy set forth by the DPD.
- 14. The Applicant acknowledges that it is the policy of the City to maximize opportunities for Minority and Women-owned Business Enterprises ("M/WBEs") and city residents to compete for

Applicant:

Alderman Howard J. Brookins on behalf of the Chicago Board of Education

Address:

8147 S. Vincennes Avenue ("Simeon Career Academy", also with an address range of 401-17 W. 81st St., 8000-8264 S. Stewart Ave., 404-48 W. 83rd St. and 8101-8239 S. Vincennes Ave.), and 442-54 W. 82nd St., 460-504 W. 82nd St., 8133-41 S.

Normal Ave., and 8134 -8158 S. Vincennes Avenue

Introduced:
Plan Commission:

February 23, 2022 October 20, 2022

contracts and jobs on construction projects approved through the planned development process. If the project involves a City funding, the Applicant is required to achieve the following standards, at a minimum: 26% MBE and 6% WBE participation (measured against the total construction budget for the project or any phase thereof), and (ii) 50% City resident hiring (measured against the total construction work hours for the project or any phase thereof). Furthermore, to assist the City in promoting and tracking such M/WBE and city resident participation, an applicant for planned development approval shall provide information at two points in the city approval process, First, at the time of the Applicant's submission for Part II permit review for the project or any phase thereof, the Applicant must submit to DPD (a) the Applicant's outreach plan, (b) a description of the Applicant's outreach efforts and evidence of such outreach, including, without limitation, copies of certified letters to M/WBE contractor associations and the ward office of the alderman in which the project is located and receipts thereof (c) responses to the Applicant's outreach efforts, and (d) the applicant's M/WBE and city resident participation goals. Second, prior to issuance of a Certificate of Occupancy for the project or any phase thereof, the Applicant must provide DPD with the actual level of M/WBE and city resident participation in the project or any phase thereof, and evidence of such participation. In addition to the forgoing, DPD may request such additional information as the department determines may be necessary or useful in evaluating the extent to which M/WBEs and city residents are informed of and utilized in planned development projects. All such information will be provided in a form acceptable to the Zoning Administrator. DPD will report the data it collects regarding projected and actual employment of M/WBEs and city residents in planned development projects twice yearly to the Chicago Plan Commission and annually to the Chicago City Council and the Mayor.

15. Unless substantial construction has commenced within six (6) years following adoption of this Planned Development, and unless completion is thereafter diligently pursued, then this Planned Development shall expire and automatically revert back to Institutional Planned Development # 783.

Applicant: Alderman Howard J. Brookins on behalf of the Chicago Board of Education

Address: 8147 S. Vincennes Avenue ("Simeon Career Academy", also with an address range

of 401-17 W. 81st St., 8000-8264 S. Stewart Ave., 404-48 W. 83rd St. and 8101-8239 S. Vincennes Ave.), and 442-54 W. 82nd St., 460-504 W. 82nd St., 8133-41 S.

Normal Ave., and 8134 -8158 S. Vincennes Avenue

Introduced: February 23, 2022 Plan Commission: October 20, 2022

Bulk Regulations and Data Table referred to in these Plan of Development Statements reads as follows:

Institutional Planned Development Number 783, As Amended Planned Of Development Bulk Regulations and Data Table.

Gross Site Area (561,974 square feet/12.90 acres) = Net Site Area (415,336 square feet/9.53 acres) + Area Remaining in Public Right-of-Way (146,638 square feet/3.37 acres)

Net Site Area:

415,336 sq ft. (9.53) acres

Maximum Permitted F.A.R.

for Net Site Area:

1.00

Minimum Number of

Off-Street Parking Spaces:

139

Minimum Number of

Off-Street Loading Spaces:


2

Maximum Building Height:

80 feet, 0 inches

Minimum Setbacks:

As per the Site/Landscape Plan



פייים פינספנפת נוהנ יייל לילין איטטאוראיני איטטאוראיני

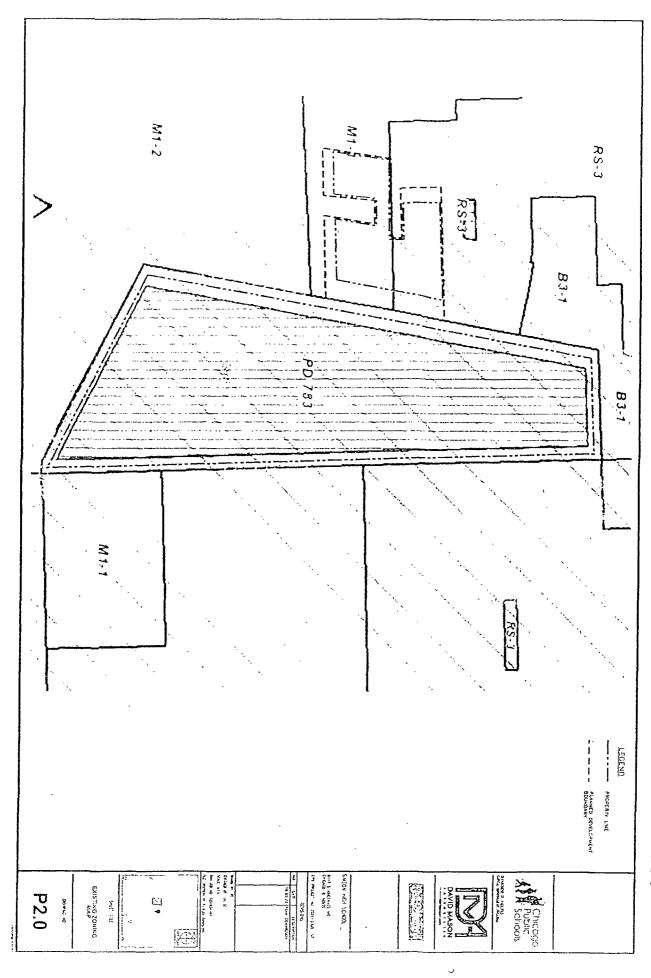
RESIDENTIAL

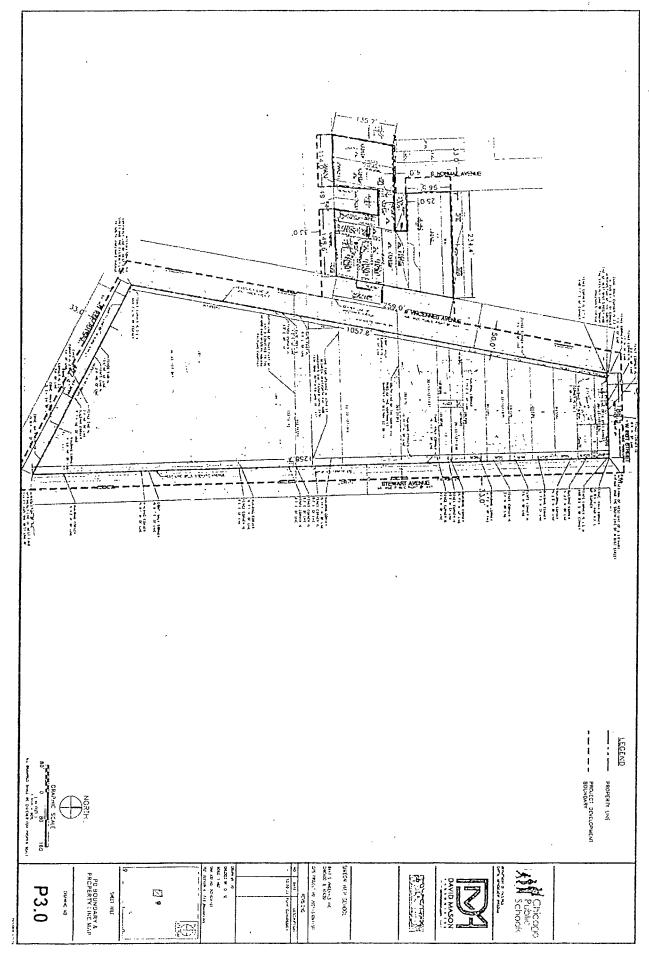
- PROJECT DEVELOPMENT SOUNDWRY

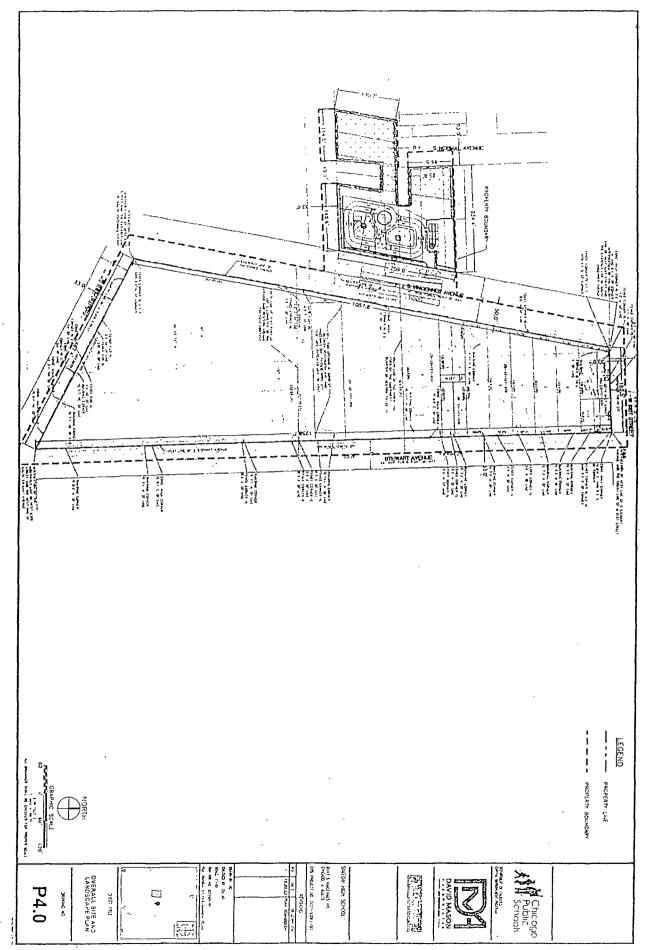
P1.0

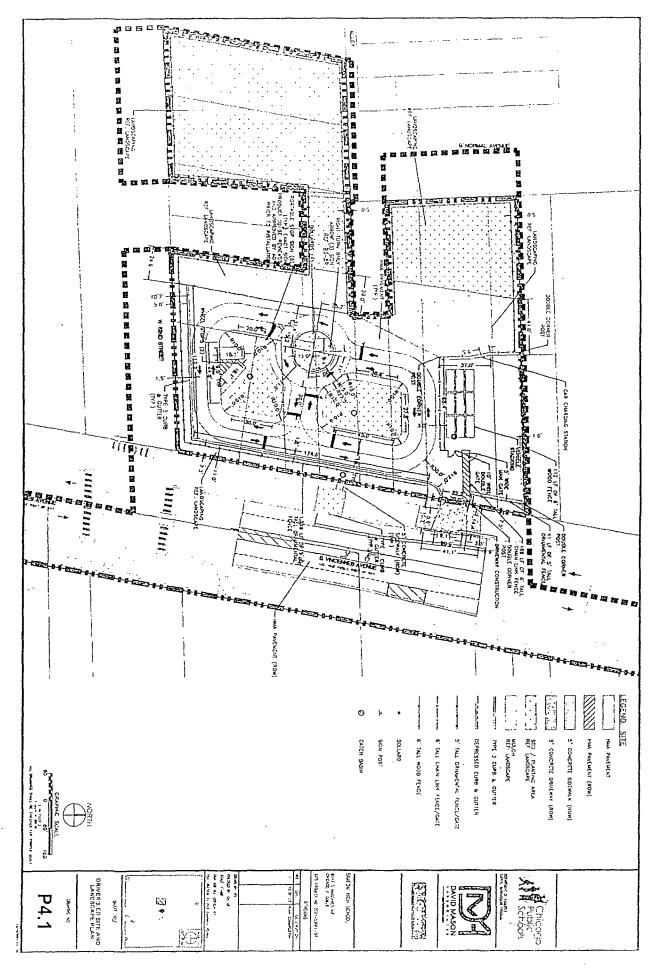
EXISTING LAND


340; C%;











Chicago Public Schools MODE LYNNER BUY

Exterior Building Elevations.

NOSYM GIVNO

TOOM TO HOH NOTHIS

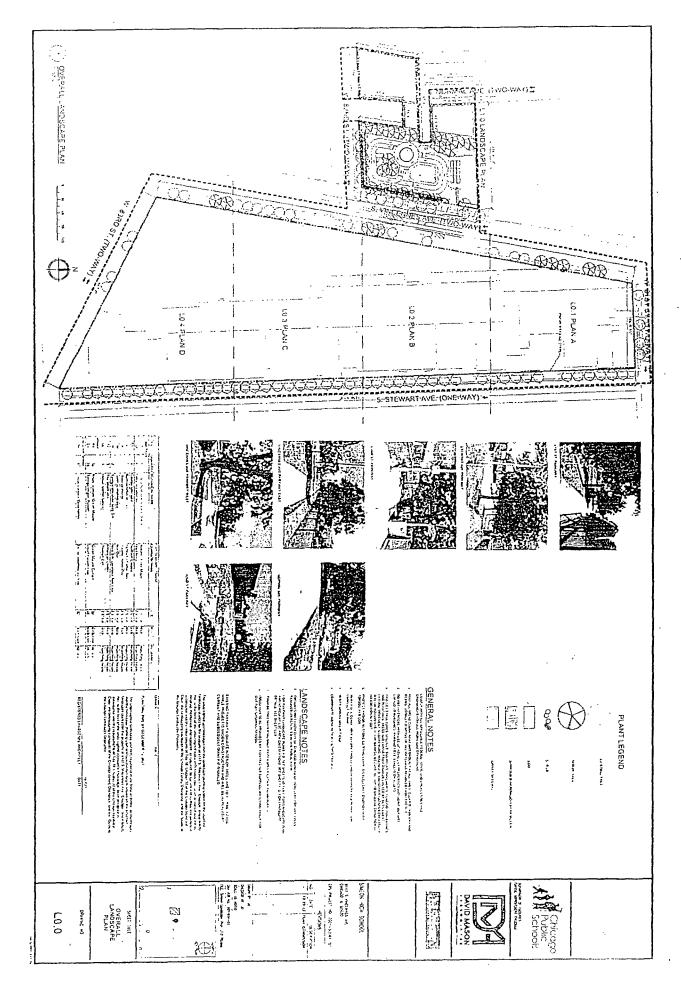
State & earthway by

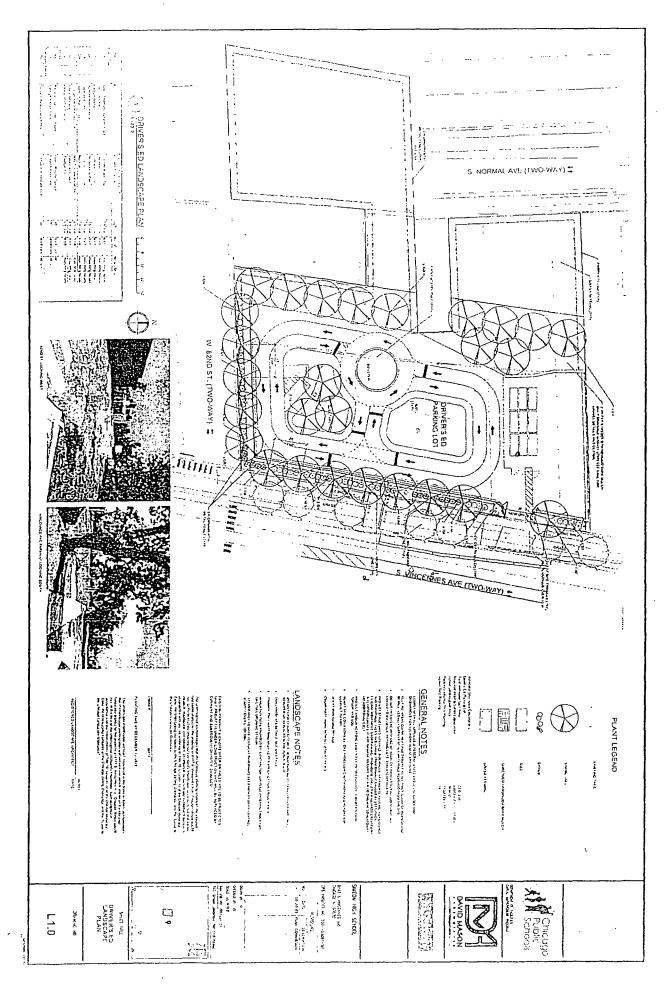
Z •::::

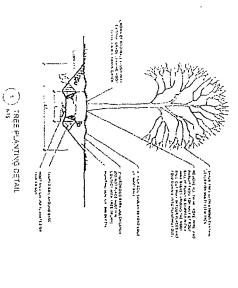
EXTERIOR ELEVATIONS 301 10K

ON DWARFOO

P5.0










(z) shrub planting detail



3) SH ORNANENTAL METAL FENCE DETAIL (FOR RESERENCE ONLY)

The state of the s

- LOCAL MINISTER SECTION OF A CONCINUOS AND UNITED SO VERSEN MESTO REPORT ANY CONCRETA OF A CONCRETA CON
- PROTECTE MEMOLYRICH TALLICH ANGLUDMON, I FRISTRIC PARMAR AND RITEMAN TACES. MEMICES DAMAGED VEHICLA DOMINIA AN MEMICEL SIMA AM HANTENA

- ELOVE ALL PLATFING AREAS AWAY FROM BUILDING AS ZIL UNK BUILD GILDDE DIN EST NOTED OTHERWISE INNO
- ENDWINDER FOLLOWS OF THE GROWN THE STATES WHICH AND THE PROPERTY OF MONTH AND THE CHARLES filter hater recorded by a school of the school of the state of the state of the school of the school of


الإيامة المواردة والمارية والمواردة والمواردة والمواردة والمواردة والمواردة والمواردة والمواردة والمواردة

Chicogo Fublic Schools

AND STATE OF THE PARTY OF THE P

- COM BY ALL PLANT COUNTRIES PROMISE PLANT IN 19 and body dated by 150km rough by the benefit of 11 and
- OND BELL GREENING FORES 31 AND 1984
- the entire control of the member of the section tendency forwards the placeton provinces of the section of the entire tendency of the section of the section

- 00 HOT DA WICE FRANT HOUT BASE DERWES TRANSPORTED ON THE POWER TO DESCRIBE TO THE TOTAL TOWN THE STATE OF THE POST OF THE POST
- ADR RESERVES HIS HEART OF HARSEST ALL REND WASSING REFERRED SYMBOLD WASSING WAS BE REJECTED AT ANY SHE DUE TO CONDITION FORM OR PARKING BUT ONE OR AT THE RELEASENCE.
- AEUDYA 11, POSE NABOŠENA Y MADŪNASKI ŠADU PLIMINŲ MAPA LELVALY BIPOBE AL EISEŠE MITUMA MILIKARIPODY ŠIĘ NONA
- m Punklimu, Sok Pič kašavový črojúveľ bložišť Calvič 10 ov košťojo ili 5/67 k To čikoviteľ Nuži no Pad Lof Tro Robel 15/17 kok ili is Comfact de a 17 62 (do ky line) na spečistoveľ na jeda Lovalica (k
- And after a wighter for the first of the place of them, and have by the principle of the fifty particularly the principle of the fifty particularly the first of the principle of the first of the first
- is a 12 a associate and state (this neis lighter, that sit satisfies, or by its as as a such and analysis of tank and the angelos act to in 180 and and the angelos act to in 180 and 1815.
- jaka (2004) ola ja 1888. alika jara kada jaraka ola jara jajak ala jajak ola ola ola kada anda indra alika Taraka ola jaka ja ola jaraka ola jaraka jaraka jaraka ola jaraka ola jaraka ola jaraka ola jaraka ola jaraka Taraka ola ola ya kata ola jaraka ola jaraka ola jaraka jaraka ola jaraka ola jaraka ola jaraka ola jaraka ola
- METALS ALL PLANT TO IS BACK BURLLING DAMES AND SPECIALISMS OF CASSALISMS.
- ingfall a tinuf a lunific of rubisionoossaado outles aminino al "nota aminin al promingliossaas uno "ordani A aminino abrado full origat maminicalossactificat ingas ATTENDE STANDER STANDER STANDER VERSTER STANDER STANDER STANDER STANDER STANDER STANDER STANDER STANDER STANDE Franklike
- CONTACTOR & REPOSSOR FOR A CERNITARI GALLERY BOAR WISTONER OF IN THE SECTOR THE CONTRACTOR FOR THE CONTRACTOR FOR THE CONTRACTOR OF THE CONTRACTOR FOR THE CONTRACTOR OF THE C
- HINNEY ALL DECISIONS SINCE TREES A CHA HAMMAL COMES SERVICE AND COLOREST ONC
- 12. bill (* 4) to 100 'Bog () to 1 to 40 11 11 10
- Printer and the control of the formal control of the control of th
- CONST. COME SHOULD BE SHOULD BE COME TO SHOULD BE SHOULD



• |Z3

L2.0 ·

00 A 5

LANDSCAPE DETAILS

. Ξ



DEPARTMENT OF PLANNING AND DEVELOPMENT CITY OF CHICAGO

MEMORANDUM

To: Alderman Thomas Tunney

Chairman, City Council Committee on Zoning

From:

Maurice D. Cox

Chicago Plan Commission

Date: October 21, 2022

Re: Amendment to Planned Development No. 783

On October 20, 2022, the Chicago Plan Commission recommended approval of the proposed amendment to Planned Development No. 783 submitted by Alderman Howard Brookins, Jr. on behalf of The Board of Education. A copy of the proposed amendment is attached. I would very much appreciate your assistance in having this introduced at the next possible City Council Committee on Zoning.

Also enclosed is a copy of the staff report to the Plan Commission which includes the Department of Planning and Development, Bureau of Zoning and Land Use recommendation and a copy of the resolution. If you have any questions in this regard, please do not hesitate to contact Patrick Brutus at 744-4565.

Cc: Noah Szafraniec

PD Master File (Original PD, copy of memo)