

# City of Chicago



O2011-416

# Office of the City Clerk

## City Council Document Tracking Sheet

Meeting Date:

1/13/2011

Status:

Introduced

Sponsor(s):

Reilly, Brendan (42)

Type:

Ordinance

Title:

Issuance of Sign(s)/Signboard(s) at 100 N LaSalle Dr

Committee(s) Assignment:

**Committee on Buildings** 

Committee on Buildings City Council Meeting January 2011 Alderman Brendan Reilly, 42<sup>nd</sup> Ward Sign Ordinance

Be it ordained by the City Council of the City of Chicago:

Section 1. That the Commissioner of Buildings is hereby authorized and directed to issue a sign permit to Flashtric Incorporated, Division of Turk Electric Sign Company, 3434 North Cicero Avenue, Chicago, Illinois 60641, for the erection of a sign/signboard over 24 feet in height and / or over 100 square feet (in area of one face) at the 1000 North LaSalle LLC, 100 North LaSalle Drive, Chicago, Illinois 60610 with the dimensions, height and square foot area:

Dimensions:

length: 30'

height:

3'6"

Height above grade/ roof to the top of the sign: 9'

Total Square foot area: 105 square feet

Elevation:

Notwithstanding any provisions of Title 17 of the Municipal Code, of the City of Chicago (the Chicago Zoning Ordinance) to the contrary, the Commissioner of Buildings is hereby directed and authorized to issue a sign permit to the address referenced within this ordinance.

Section 2. This ordinance shall be in force and effect from and after its passage and due publication.

Brendan Reilly Alderman, 42<sup>nd</sup> Ward



### CITY OF CHICAGO

# DEPARTMENT OF BUILDINGS

C':	D :4	A	1:	4:
21511	Permit	AD	DHCa	uton
$\sim$ 5.11			72.00	

APPROVAL NUMBER	APPLICATION NUMBER 100367362	ANNUAL FEE	w	L	DRAWINGS YES ATTACHED NO			
DATE OF APPLICATION	i0/11/2010	1	TYPE OF SIGN	CANOP	Y Qty:	1		
ADDRESS OF SIGN 1000 N LA SALLE DE	3, 60610-		LENGTH	FT. 30	IN. 0	HEIGHT	FT. 3	in 6
BUILDING	ORIGINAL PERMIT NUMBER		AREA	WEIGHT	weight LBS.			
TYPE OF PERMIT NEW CONS	STRUCTION (SIGN)		SIGN HEIGHT ABOV	'E GRADE/ROOF				FT. <b>9</b>
PAYER OF ANNUAL INSPECTION TRAMBAS, STACY 1333 N KINGSBURY			SHAPE OF SIGN R	EGULAR				
CHICAGO, IL 60642 (312)337-2200			1000 NORTH L	A SALLE A	PARTME	NTS		
SIGN MANUFACTURER UNKNOWN			NO. OF LAMPS TOTAL WATTAGE					
ADDRESS WHERE SIGN CAN BE SEEN	PRIOR TO ERECTION		TYPE OF LAMP			l		
			NO. OF BALLAST/	TRANSFORMERS		INPUT OF T	RANSFORMERS	
TICKET NUMBER RE	EINSPECTION CONTROL NUMBER				7	<u></u>		
TYPE OF SUPPORT FOR SIGN BI	JILDING		CONTRACTOR	WILL INSTALL		=	ADS	
SIGN BOARD SUPPORT MEMBERS	STEEL		TYPE OF SWITCH	<del></del>				
ANNUAL FEE			LOCATION OF SWITCH	-			<del></del>	
CONSTRUCTION FEE	300.00 Check	# for Zoning	SIGN LOCATION EXISTING AD	DRESS CA	NOPY FAC	CING NORT	H LA	
TOTAL FEE	300.00		SALLE DRIVE		LDG ADD	RESS) 1000	NORTH L	A
AMOUNT PAID	\$ 300.00	# for DCAP	SALLE APARTMENTS					
BALANCE DUE	3 300.00							
The undersigned corti	fy that the statements in this application are true	e and correct and that all work	done under the proposed	nermit will confr	orm to the reouir	ements of the Chic	cago Municinal C	ode
	REG. NO.		BOND. NO.			REG, NO.	o. N92382	
ELECT CONTR			SIGN ERECTOR TURK ELECT	. SIGN CO.			SiG	NER

The pennit issued on this application will authorize only signs here applied for. If other signs are to be erected they must be covered by additional permits

ADDRESS

SIGNATURE

3434 N. CICERO

CHICAGO XXX IL, 60641

City of Chicago Richard M. Daley, Mayor



Department of Buildings Richard Monocchio, Commissioner

ADDRESS

SUPERVISOR SIGNATURE

TYPE OF BUSINESS  PES CAR I WING ONLY PROPERTIES	SIGN BOND REQUIRED?	3
RES GRP LIVING Other: PROPERTIES  Name: PLANNED PROPERTY	COUNCIL ORDER REQUIRED X YES	3
Lic#:		
Renewal Date:	IS SPECIAL PERMISSION REQUIRED FROM CHIEF	ELECTRICAL
Projects Over:	YES	
Y Private Property	IF YES, ATTACH LETTER OF REQUEST	
N Public Way Grant Permit #: 1093132	I 125, ATTACT ELTTER OF REQUEST	
X Planned Development/Manufachiring PMD/PD#: PD 197  Zoning District: OTHER Other: PD197	TIME STAMP	
TYPE OF SIGN:		
ADVERTISING ILLUMINATE MOVEABLE		
X BUSINESS FLASHING		
TOTAL STREET FRONTAGE OF LOT (IN FEET) 320	-	
TOTAL AREA OF NEW SIGN (SQ.FT.) 105	-	
TOTAL AREA OF NEW SIGN (SQ.FT.)	<u>-</u> ]	
TOTAL AREA OF ALL SIGNS ON LOT (SQ.FT.)	_	
HEIGHT OF SIGN ABOVE GRADE (TO TOP) 12ft 6in	-	
DISTANCE OF CURB LINE OUTER EDGE (ft) 11	SIGN CLERK	APPROVED FOR PERMIT
DISTANCE OF STRUCTURE INNER EDGE (ft)	_	
DISTANCE FROM (ft):	REMARKS	
A. PUBLIC PARK (OVER 10 ACRES) 1,000	-	
B. EXPRESSWAY (IF LESS THAN 1,000 FT.) 9,995		
C. RESIDENCE DISTRICT (ADVERTISING SIGNS ONLY) 1,000	-	
IF REPLACEMENT SIGN OR CHANGE OF FACE, WHAT DOES THE EXISTING SIGN READ?		
Original Payee:	_	
Landmark Hold: Status:	-	
ZONING (OFFICE USE ONLY)		
	Į.	

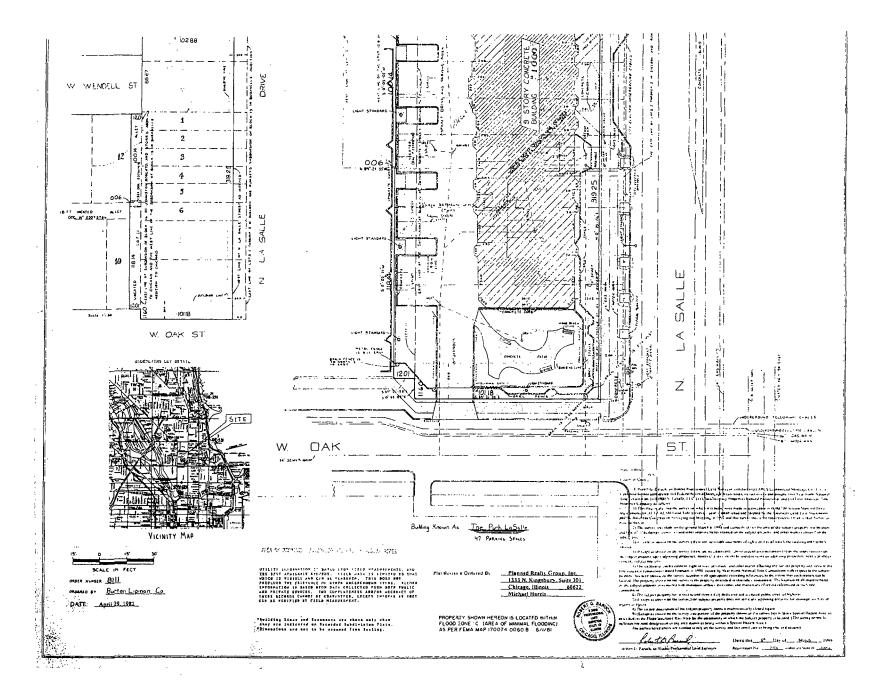
# CITY OF CHICAGO DEPARTMENT OF ZONING AND LAND USE PLANNING SIGN SITE PLAN

(ALL INFORMATION MUST BE COMPLETED AND LEGIBLE)

Site Address	s:looo	N La	Salle Dr 6	soeld			of <u>4</u> appli	cation
Sign Compa	ny: Flashtme	Inc. Dive	sion et Turk Electr	ic Stgn Co	Rep Name: <	Angela		
Phone (773	) 736 -	9300	EXT	(Below: But	ilding, streets an	d location of sign (	on lot`or struc	ture)
West	Ary was a Jag Mark Harden	W DAKZ			existing Co	WENDELL ST	* * E	East
PERMIT TO New Construction Change of Farevious Permitted TOTAL SQ Square footate Gross area of Area of all e	e. #  (Off-premise)  YPE: action - Existence	TAGE: oposed signs	206_	γγ ng e Way		SIGN CHARA Non- Illuminate Illuminated Changing Image Video Display Flashing  DISTANCE FI Curb Line: Expressway, To or Major Route (n/a if over 1000 Park (over 10 ac Residential Zon Existing Off-pre same side of street	ROM:  Il Roads  Oft) 9.999  ores) (.000)  e 1.000  emise on	
Signature:						Date:_	10-11-10	

(Revised 4/10)

W. WENDELL ST. 0209 Charles and and and the second Fill. ST Test test or to said gracel as and test 12. ior:8 W. OAK ST ż DAK ST. VICINITY MAP BEEN DE FRANCE : IN COULD IN THE HE WEST ACKES Bill





♣ N

water .ust or LOT 5.-/\_

Trades 1
(For 1 and 1007) (SCCETTER MOSTE 3).CO FEET 16 ENCERON AND SUMMER'S DEMPISE OF ALOCK 13 12
(MOSTELL'S AMBITICAT FOR CHICAGO, ID SECTION 4. TRADEST 31 MOSTE, AND IL CAST OF SECTION 7.
(MOSTELL'S AMBITICAT FOR CHICAGO, ID SECTION 4. TRADEST 31 MOSTEL (AND THE CHICAGO FEET TO SECTION AND THE CHICAGO FEET TO SEC

CALL STATES, AND A TAKEN AS A TRACT, IN THE SEMBITED OF LOT 3 AND THE MOTHER 37 NO PETT OF LOT 3, IND THE MOTHER 37 NO PETT OF LOT 3, IND THE MOTHER 37 NO PETT OF LOT 3, IND THE MOTHER 37 NO PETT OF LOT 3, IND THE MOTHER 3, INDICATE HERDING, EXCEPTION 700, ALD LOT 3, INDICATE MOTHER 3, INDICATE 3, INDICATE MOTHER 3,

agio
"M" 19174-19978 | 13.09 7007 PPALIC ALLET 18 THE EVENDINISTON OF BLOCK 16 17 TOWNSTON, 1926815, AND
TOTALS AMBITION TO CHICACO, IN SECTION 4, TOWNSTON, 19 NOTES, MARKE 10 LEAT OF THE TRIBE PRINCEPAL
TOTALS AMBITION TO CHICACO, THE SECRET OF THE TOWNSTON ASSET 10 LEAT OF THE TRIBE PRINCEPAL
TOTALS AND 12.00 PPAT FOR THE TRIBE PRINCEPAL STORY ASSET 10 LEAT OF THE ARBITION OF THE ARBITION OF THE ARBITICATION OF THE ARBIT

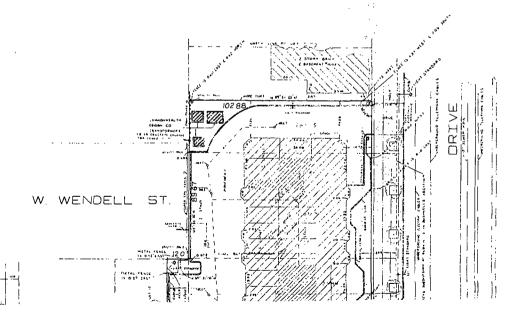
PAIGE 2

LOF 4 APE TO ESQUIP 1/7 OF LOT 3 18 SPICEOS AND SMALL'S TRADITIONS OF ELOCE 13 18 SWATCHL'S


HOST TO TO CHICAGO IN SECTION 4. TOWNERS 29 SOUTH, LOCE 13-1417 OF THE TOTAL PRINCIPAL ALTERNAT

LOCATE FOR THE SECTION OF THE CONTRACT OF THE TOTAL PRINCIPAL ALTERNAT

LOCATE FOR THE SECTION OF THE CONTRACT OF THE TOTAL PRINCIPAL PRINCIPAL ALTERNATION OF THE SECTION OF THE SECT







9' above grade

### PUBLIC WAY USE UNIT: PERMIT INFORMATION SHEET

09/09/2010 - John Mariane

DBA Name 1000 N. LA SALLE LLC

Location 1000 N. LA SALLE DR.

**Zip Code 60610** 

Account Number 356445

Site Number 1

Arcı PERMIT

Permit Type <u>CAN</u>

Permit Number 1093132

Next steps: Department of Buildings - Permit process for signs

Your Public Way Use permit number is shown above. This number is to be used for each item on your DOB application and is needed for the Buildings (DOB) online sign application located @ www.cityofchicago.org/buildings. All signs, canopies, banners, marquees and awnings require a buildings permit. Only a licensed sign erector may apply for the Buildings permit online. The Buildings permit application will ask for the Public Way Use permit number supplied above. For additional information please contact the Buildings Department at (312) 744-3400.

Please return the completed Public Way Use application to City Hall - 121 N. LaSalle Street, Chicago, IL 60602 Room 800. The completed application package must include a copy of the completed DOB application and the Public Way Use application. The Public Way Use application must contain the Alderman's signature, site plans on 8 1/2 X 11 paper, photos of the item(s), the signed Acceptance letter and a copy of the insurance certificate. For additional information please contact BACP at (312)-74-GOBfZ (312-744-6249).

# APPLICATION CHECKLIST (continued)

Acceptance Letter

### ACCEPTANCE OF GRANT OF PRIVILEGE PERMIT TERMS

Thereby understand and accept the terms and conditions relative to the issuance of the permit, and by signing below, I acknowledge the receipt of a copy of the Municipal Code of Chicago's 10-28 and 13-20 regulations, as well as all the additional requirements promulgated herein:

I understand it shall be my duty as the permit holder, and as a condition of the permit, to:

- 1. Comply with all the requirements defined within Chicago's Municipal Code, the Rules and Regulations, as well as the requirements promulgated herein;
- 2. Upon the passage of the permit ordinance at City Council, pay the non-refundable applicable Grant of Privilege annual permit fee .
- 3. Upon the submission of the permit application the applicant shall furnish the certificate of insurance; and,
- Resolve all Account Holds since failure to do so will prevent the processing of this permit application;
- 5. Install or maintain the grant of privilege after the issuance of the permit by the Commissioner of Business Affairs and Consumer Protection;

I hereby agree to accept the terms and conditions relative to issuance of the permit. I agree to renew the Certificate of Insurance at least 10 days prior to expiration of the policy. I understand that if the item or items are not constructed/maintained the permit fees will not be refunded.

I understand that failure to adhere to all conditions imposed in the permit may result in revocation of the permit.

DATE:

TITLE:

PERMIT TYPE:

,		
		·
ACCOUNT #:		SITE#
LEGAL NAME OF ENTITY: 100	ON. Lasale Lu	
BUSINESS NAME (DBA):		
BUSINESS LOCATION ADDRESS:	1000 N. LaSolle	
CITY: Cinicago	STATE: IIIinois	ZIP CODE: LOGICA TO



eppmapar

SIGNATURE

PRINT NAME





PROCESS OF OFFICE USE ONLY (Local or and Left						
DOB PERMIT #:						
AMNESTY ELIGIBLE?	□ YES	D NO				

APPLICANT INFORMAT	ION	
LEGAL NAME OF ENTITY:	DOON. LaSalle, LIC	
PERMIT MAILING ADDRESS:	333 N. Kingsbury	36)
CITY: Chica xu	STATE: DL	ZIP CODE: COCO 43
CONTACT PERSON: Stars	Trambon	TITLE:
PHONE: 32. 337. 2200	FAX: 312, 357, 0590	E-MAIL: Stau & pompartme
ert 12U		7 - 1 1 - 1
BUILDING OWNER INFO	PRMATION	
NAME: 1000 N.La	Salle uc	
ADDRESS: 1333 N. E	inspers 301	
CITY: Chicaso	STATE: Tu	ZIP CODE: 60642
PHONE: 312-331. 2200	FAX: 312.337.0590	E-MAIL: Stack & ppm apartm
-ext.126	<u> </u>	
USE OF THE PUBLIC W	AY	
1. List the proposed or existing	use below and complete the workst	neet on page 3.
Use only one application for a	all public way use type.	
TYPE HOW MANY?	BUILDING ADDRESS	
awning 1	1000 N. LaSalle	
315Y1 - 1 5	1000 N. Catalle	
proposed use(s) and its relating indicated.	f each proposed use of the public wonship to surrounding right-of-way.  Attely depict the location of the property.	
light poles, sidewalks).	7/01/	,
APPLICANT CERTIFICA		
I hereby certify that all stateme are true to the best of my know	nts made as part of the application ledge and belief.	on, and the attachments herein,
BY: Sam Front	ar ax	TITLE: 8/19/10
F.E.I.N. or SOCIAL SECURITY N	UMBER: 36 423 1183	
ALDERMAN'S APPROV		
As part of this application process whose ward your proposed use o	s, you are required to notify/obtain a f the public way is located.	approval from the Alderman in
ALDERMAN'S SIGNATURE:		•
DATE:		WARD:
		/



# APPLICATION TO USE THE PUBLIC RIGHT OF WAY



### APPLICATION WORKSHEET

- 羅 For use by NEW APPLICANTS ONLY.
- 護 For renewals obtain form from City Hall, 121 N. LaSalle St., Rm. 800 or call (312) 74 GOBIZ (744-6249)

Complete the worksheet for each use of the public way and indicate all applicable measurements.

	Exact Street (i.e. S. Stale SI.)	Quantity	Length of structure along public way	Height of structure	Depth of structure	Height above grade	Total depth over public way	Is this sign(s) Illuminated? (Y/N)	Is this an Existing Publio Way Use (Y/N)
NS CONTRACTOR	1000 N. La Salla 1000 N. La Sall	12	0	4	(g' 10'	0	0	72	<b>Y</b>
STATE COLONIES									
* GANOPIES !/ AWNINGS	1000 N LaSalb	1_	0	3'6"	191	9'	D	N	<b>Y</b>
GANOPIES									
LIGHTS									

See example of required plans beginning on page 5.

NOTE: Pursuant to section 2-154-030 of the Municipal Code of the City of Chicago the Corporation Counsel of the City of Chicago may require any such additional information from any applicant to achieve full disclosure relevant to the request for action by the City Council or other city agency. Pursuant to section 2-154-020 of the Municipal code of the City of Chicago any material change in the information required above must be provided by supplementing this statement at any time up to the time the City Council or any city agency takes action on the application.



#S807433/M751445

AUTHORIZED REPRESENTATIVE

### **IMPORTANT**

If the certificate holder is an ADDITIONAL INSURED, the policy(ies) must be endorsed. A statement on this certificate does not confer rights to the certificate holder in lieu of such endorsement(s).

If SUBROGATION IS WAIVED, subject to the terms and conditions of the policy, certain policies may require an endorsement. A statement on this certificate does not confer rights to the certificate holder in lieu of such endorsement(s).

### **DISCLAIMER**

The Certificate of Insurance on the reverse side of this form does not constitute a contract between the issuing insurer(s), authorized representative or producer, and the certificate holder, nor does it affirmatively or negatively amend, extend or alter the coverage afforded by the policies listed thereon.

ACORD 25-S (2001/08)

# **DESCRIPTIONS (Continued from Page 1)**

RE: 1940 N. Lincoln 2727 N. Clark 2756 N Pine Grove 501-509 W. Diversey 632-644 W. Addison 634-643 W. Cornelia 430-446 W. Diversey 2811-2815 N. Pine Grove 3435-3441 N. Broadway 596 W Hawthorn 515 W Briar 1049 W Oakdale 455 W Wellington 3130 N Lake Shore Drive 1120 N LaSalle 1111 N Dearborn 1133 N Dearborn