

# City of Chicago



Or2011-48

## Office of the City Clerk

## City Council Document Tracking Sheet

Meeting Date: 1/13/2011

Status: Introduced

Sponsor(s): Stone, Bernard (50)

Type: Order

Title: Issuance of Slgn(s)/Slgnboard(s) at The Holland Design

Group Inc

Committee(s) Assignment: Committee on Buildings

**City Council** Committee on Buildings (signs) ORDERED, That the Commissioner of Buildings is hereby directed to issue a sign permit to: (Contractor's name and address) THE HOLLAND DESIGN GROUP INC. 1090 BROWNET WALLONDA IL 60084 for the erection of a sign / signboard over 24 feet in height and / or ever 100 square feet (in area of one face) at: (Business NAME & ADDRESS) Fresh Farms International Market 2626 W. Devon Ave chocago, 160659 Dimensions: Length 1/3 · 3 Height 4 · 6 Height TOTAL SQUARE FOOT AREA \_ 27 / S.F. Such sign(s) shall comply with all applicable provisions of TITLE 17 of the


Such sign(s) shall comply with all applicable provisions of TITLE 17 of the Chicago Zoning Ordinance and all other applicable provisions of the Municipal Code of the City of Chicago governing the construction and maintenance of outdoor signs, signboards and structures.

Alderman, 50 Ward

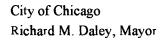


	Si	gn Permit .	<b>A</b> pplicati	on				
approval number 17689	APPLICATION NUMBER 100378546	ANNUAL FEE	WORK CODE			DRAWINGS YES ATTACHED NO		
DATE OF APPLICATION	01/12/2011		TYTE OF SIGN	CANOP	Y Qty:	5		
ADDRESS OF SIGN 2626 W DEVON AVE,	, 60659-		LENGTH	FT. 113	in. 3	HEIGHT	FT. 4	in. 6
ONICLIDE	ORIGINAL PERMIT NUMBER		AREA	sq. ft. 510		WEIGHT		LBS. 800
TYPE OF PERMIT NEW CONS	STRUCTION (SIGN)		SIGN HEIGHT ABOV	'E ORADE/1100F				FT. <b>8</b>
PAYER OF ANNUAL INSPECTION SVIGOS, MICHAEL 2626 W DEVON AVE CHICAGO, IL 60659 (773)764-3557			SHAPE OF SIGN IR SIGN WILL READ FARM FRESH	REGULAR		ARKET		
SIGNMANUFACTURER THE HOLLAND DESIGN ADDRESS WHERE SIGN CAN BE SEEN F OO DROWN ST W	· · · · · · · · · · · · · · · · · · ·		NO. OF LAMPS  5  TYTE OF LAMP	57 FLUORE	SCENT	TOTAL WATTAC	JE.	
	INSPECTION CONTROL NUMBER		NO. OF BALLAST/	TRANSFORMERS		INPUT OF TI	LANSFORMERS	
0  TYPE OF SUPPORT FOR SIGN BU	JILDING		CONTRACTOR	WILL INSTALL	N		ADS	
SIGN BOARD SUPPORT MEMBERS	STEEL		TYPE OF SWITCH	SPECIA	L			
ANNUAL FEE CONSTRUCTION FEE 1017 B FEE TOTAL FEE AMOUNT PAID BALANCE DUE	200.00	# for Zoning # for DCAP	LOCATION OF SWITCH SIGNLOCATION REPLACING E	INSIDE				
The indensimed certif	To that the statements in this application are true	and entrect and that all work	done under the nnmosed	nennit will omifr	rm to the remire	ements of the Chic	ngo Municinal (	lode .

	REG. NO.	E61610
ELECT CONTR THE HOLLAND DESIGN GROUP IN	IC.	ELECTR
ADDRESS 1090 BROWN ST. WAUCONDA, II 60084	<u> </u>	
SUPERVISOR SIGNATURE	}	



The permit issued on this application will authorize only signs here applied for. If other signs ore to be erected they must be covered by additional permits






TYPE OF BUSINESS  CONDUCTOR OF THE CONDUCTOR OF T	SIGN BOND REQUIRED?	S
COMMERCIAL Other: GROCERY  Name: FARM FRESH INTERNATIONAL MARKE	COUNCIL ORDER REQUIRED X YE	S
LiC #: Renewal Date:	IS SPECIAL PERMISSION REQUIRED FROM CHIE	F ELECTRICAL
Projects Over:	YES	
N Private Property Y Public Way Grant Permit #: 1094730	IF YES, ATTACH LETTER OF REQUEST	·
Pianned Development/Manufacturing PMD/PD#:	TIME STAMP	
Zoning District: B1 Other: -2  TYPE OF SIGN:		
ADVERTISING X ILLUMINATE MOVEABLE		
X BUSINESS FLASHING		
TOTAL STREET FRONTAGE OF LOT (IN FEET) 202		
TOTAL AREA OF NEW SIGN (SQ.FT.) 510		
TOTAL AREA OF ALL SIGNS ON LOT (SQ.FT.) 271	•	
HEIGHT OF SIGN ABOVE GRADE (TO TOP) 12ft 6in		
DISTANCE OF CURB LINE OUTER EDGE (ft) 3	SIGN CLERK	APPROVED FOR PERMIT
DISTANCE OF STRUCTURE INNER EDGE (ft) 7		
DISTANCE FROM (ft):	REMARKS	
A. PUBLIC PARK (OVER 10 ACRES)		
B. EXPRESSWAY (IF LESS THAN 1,000 FT.)		
C. RESIDENCE DISTRICT (ADVERTISING SIGNS ONLY)		
IF REPLACEMENT SIGN OR CHANGE OF PACE, WHAT DOES THE EXISTING SIGN READ?		
Original Payee:		
Landmark Hold: Status:		
ZONING (OFFICE USE ONLY)		
·		

# CITY OF CHICAGO DEPARTMENT OF ZONING AND LAND USE PLANNING SIGN SITE PLAN

(ALL INFORMATION MUST BE COMPLETED AND LEGIBLE)

Site Address: 2626 W De		of applications
Sign Company: THE HOLLANT	DESIGN GROUP INC- Rep Name:	Tom Holland
Phone (847) 524 - 8848	North	end location of sign on lot or structure)
West Away	SIDEWALK	33:9" East 5
-	2626 W. DEUDN	AVE
SIGN USE:	South TYPE OF SIGN:	SIGN CHARACTERISTICS:
Bus. ID (On-premise)	Flat Wall	Non- Illuminated
Business Lice. #	Freestanding Awning	Illuminated Changing Image
Advertising (Off-premise)	Marquee	Video Display
	High Rise Building Projecting Private	Flashing
PERMIT TYPE:	Projecting Public Way	
New Construction	Public Way Use -Permit #	DISTANCE FROM:
Change of Face  Previous Permit #	(304737)	Curb Line: 3'5" Expressway, Toil Roads
1068462	1094 130	or Major Route
TOTAL SQUARE FOOTAGE:		(n/a if over 1000 ft)  Park (over 10 acres)
Square footage of this proposed si	gn 271	Residential Zone
Gross area of all proposed signs		Existing Off-premise on
Area of all existing signs (not including proposed) on Zonir	ng Lot	same side of street:
(not including proposed) on Zonn		•
Signature :		Date: 12-23-10

(Revised 4/10)



# rade License Renewals

#### Portal Services

Online Permits

Apply For Permit

Wenego My Liteonso

View My Applications

Scheelule Apparatment

wiew Mr. Payments

Chorage Account

Chieck Application Status

المروزونيا

### Copy of Application #100378546

Edit Job Location

Address

2626 W DEVON AVE 60659

Work Being Performed

**Application Type** 

**Application Number** 

Copy of Application #100378546

#### **Description of Work**

Edit

Edit

**Estimated Cost** 

\$10,000.00

Job Description

REPLACING BUILDING CANOPY

#### Workbench Details

Edit

#### SIGN DETAILS

Sign Pennit Type\* Support Type\*

Support Material\*

Sign to Read\*

Building Steel FARM FRESH INTERNATIONAL MARKET

New Construction (Sign) 4

Sign Manufacturer\* THE HOLLAND DESIGN GROUP Drawing Approval # 17689

Test Lab

U/L

#### Type and Size of Sign

Sign Type\*

# of Signs\*

Use Type\*

Advertising Business Identification

Shape\* Irregular Length\*

113 ft 3

Height Above Grade or

RooP

Height\*

Weight\* # of faces\* 300

Painted Wall? Secondary Sign?

#### **Electrical Equipment**

√ Electrical Wbrk is Required

# of lamps*		
Total Watts*	57 855	
Buib Type*		
	((Fluorescent \$)	
# of Ballasts or Transform	* ** ***	
Input of Transformer	120	
Switch Type	(Special	
Switch Location	(inside Sign 👣	
Flashing	Yes No	
Moving Parts	¨Yes ⊴No	
Contractor Will		
Instali Feeders		
Connect Customer Lead	· de	•
	us	
Project is Over		
Public Wallnway*	· Yes No	
PWU 1094730 Permit/App	e - 1000	
#*		
Private Property*	∵Yes <sup></sup> No	
Additional Detail		
Type of business*	(Commercial Other ‡)	Describe: GROCERY
Business name	FARM FRESH INTERN	
License Account #	the state of the s	
Renewal Date:		
Zoning District*	[[51 4]] Describe: -2	
Planned Development	Yes ·· No	
or PMD*	162 - 140	
Measurements		Distances From
1410GCGI OTTIOTICO		
Total area of all signs of	on let for filt 074	
Total area of all signs of		Public park
Total street frontage of	lot (in feet)* 202	Public park Expressway if less than
_	lot (in feet)* 202 outer edge (ft)* 3	Public park Expressway if less than 1,000 ft. Residential
Total street frontage of Distance of Curb Line of	lot (in feet)* 202 outer edge (ft)* 3	Public park Expressway if less than 1,000 ft.
Total street frontage of Distance of Curb Line of Distance of Structure In	lot (in feet)* 202 outer edge (ft)* 3 nner Edge (ft)* 7	Public pack Expressway if less than 1,000 ft. Residential
Total street frontage of Distance of Curb Line of Distance of Structure In Required Docum	lot (in feet)* 202 puter edge (ft)* 3 nner Edge (ft)* 7 nents/Permissions	Public pack Expressway if less than 1,000 ft. Residential
Total street frontage of Distance of Curb Line of Distance of Structure In Required Docum Sign Bond*	lot (in feet)* 202 puter edge (ft)* 3 nner Edge (ft)* 7 nents/Permissions Yes * No	Public pack Expressway if less than 1,000 ft. Residential
Total street frontage of Distance of Curb Line of Distance of Structure In  Required Docum Sign Bond* Council Order*	lot (in feet)* 202 puter edge (ft)* 3 nner Edge (ft)* 7  nents/Permissions	Public pack Expressway if less than 1,000 ft. Residential
Total street frontage of Distance of Curb Line of Distance of Structure In Required Docum Sign Bond*	lot (in feet)* 202 puter edge (ft)* 3 nner Edge (ft)* 7  nents/Permissions	Public pack Expressway if less than 1,000 ft. Residential
Total street frontage of Distance of Curb Line of Distance of Structure In  Required Docum Sign Bond* Council Order*	lot (in feet)* 202  puter edge (ft)* 3  neer Edge (ft)* 7  nents/Permissions  Yes No  Yes No or Approval* Yes No	Public park Expressway if less than 1,000 ft. Residential
Total street frontage of Distance of Curb Line of Distance of Structure In Required Docum Sign Bond* Council Order* Chief Electrical Inspector	lot (in feet)* 202  puter edge (ft)* 3  neer Edge (ft)* 7  nents/Permissions  Yes No  Yes No or Approval* Yes No	Public pack Expressway if less than 1,000 ft. Residential
Total street frontage of Distance of Curb Line of Distance of Structure In  Required Docum Sign Bond* Council Order* Chief Electrical Inspecto Check Numbers	lot (in feet)* 202 puter edge (ft)* 3 nner Edge (ft)* 7  nents/Permissions	Public park Expressway if less than 1,000 ft. Residential
Total street frontage of Distance of Curb Line of Distance of Structure In  Required Docum Sign Bond* Council Order* Chief Electrical Inspecto Check Numbers If paying by check, please	lot (in feet)* 202 puter edge (ft)* 3 nner Edge (ft)* 7  nents/Permissions	Public park Expressway if less than 1,000 ft. Residential
Total street frontage of Distance of Curb Line of Distance of Structure In Required Docum Sign Bond* Council Order* Chief Electrical Inspector Check Numbers If paying by check, please Zoning:	lot (in feet)* 202 puter edge (ft)* 3 nner Edge (ft)* 7  nents/Permissions	Public park Expressway if less than 1,000 ft. Residential
Total street frontage of Distance of Curb Line of Distance of Structure In Required Docum Sign Bond* Council Order* Chief Electrical Inspector Check Numbers If paying by check, please Zoning:	lot (in feet)* 202 puter edge (ft)* 3 nner Edge (ft)* 7  nents/Permissions	Public park Expressway if less than 1,000 ft. Residential District
Total street frontage of Distance of Curb Line of Distance of Structure In Required Docum Sign Bond* Council Order* Chief Electrical Inspector Check Numbers If paying by check, please Zoning:	lot (in feet)* 202 puter edge (ft)* 3 nner Edge (ft)* 7  nents/Permissions	Public park Expressway if less than 1,000 ft. Residential District
Total street frontage of Distance of Curb Line of Distance of Structure In Required Docum Sign Bond* Council Order* Chief Electrical Inspector Check Numbers If paying by check, please Zoning:	lot (in feet)* 202 puter edge (ft)* 3 nner Edge (ft)* 7  nents/Permissions	Public park Expressway if less than 1,000 ft. Residential District
Total street frontage of Distance of Curb Line of Distance of Structure In Required Docum Sign Bond* Council Order* Chief Electrical Inspector Check Numbers If paying by check, please Zoning:  ontractors and Contam Acting As Contractor Type:	lot (in feet)* 202 puter edge (ft)* 3 nner Edge (ft)* 7  nents/Permissions	Public park Expressway if less than 1,000 ft. Residential District
Total street frontage of Distance of Curb Line of Distance of Structure In Required Docum Sign Bond* Council Order* Chief Electrical Inspector Check Numbers If paying by check, please Zoning:  ontractors and Contam Acting As Contractor Type:	lot (in feet)* 202 puter edge (ft)* 3 nner Edge (ft)* 7  nents/Permissions	Public park Expressway if less than 1,000 ft. Residential District
Total street frontage of Distance of Curb Line of Distance of Structure In Distance of Structure In Required Docum Sign Bond* Council Order* Chief Electrical Inspector Check Numbers If paying by check, please Zoning:  contractors and Contam Acting As Contractor Type:	lot (in feet)* 202 puter edge (ft)* 3 nner Edge (ft)* 7  nents/Permissions	Public park Expressway if less than 1,000 ft. Residential District
Total street frontage of Distance of Curb Line of Distance of Structure In Required Docum Sign Bond* Council Order* Chief Electrical Inspector Check Numbers If paying by check, please Zoning:  ontractors and Contam Acting As Contractor Type:	lot (in feet)* 202 puter edge (ft)* 3 nner Edge (ft)* 7  nents/Permissions	Public park Expressway if less than 1,000 ft. Residential District
Total street frontage of Distance of Curb Line of Distance of Structure In Required Docum Sign Bond* Council Order* Chief Electrical Inspector Check Numbers If paying by check, please Zoning:  contractors and Contam Acting As Contractor Type: SIGN ERECTOR ZELECT SUPERVISING E	lot (in feet)* 202 puter edge (ft)* 3 nner Edge (ft)* 7  nents/Permissions	Public park Expressway if less than 1,000 ft. Residential District
Total street frontage of Distance of Curb Line of Distance of Structure In Required Docum Sign Bond* Council Order* Chief Electrical Inspector Check Numbers If paying by check, please Zoning:  contractors and Contam Acting As Contractor Type: SIGN ERECTOR ZELECT SUPERVISING E	lot (in feet)* 202 puter edge (ft)* 3 nner Edge (ft)* 7  nents/Permissions	Public park Expressway if less than 1,000 ft. Residential District
Total street frontage of Distance of Curb Line of Distance of Structure In Required Docum Sign Bond* Council Order* Chief Electrical Inspector If paying by check, please Zoning: Contractors and Contractors Associated Reservising Electrical Supervising Electrical Supervising Educational Contractors	lot (in feet)* 202 puter edge (ft)* 3 nner Edge (ft)* 7  nents/Permissions	Public park Expressway if less than 1,000 ft. Residential District
Total street frontage of Distance of Curb Line of Distance of Structure In Required Docum Sign Bond* Council Order* Chief Electrical Inspector Check Numbers If paying by check, please Zoning: Contractors and Contractors and Contractor Type: SIGN ERECTOR ELECT SUPERVISING EAdditional Contracts	lot (in feet)* 202 puter edge (ft)* 3 nner Edge (ft)* 7  nents/Permissions	Public park Expressway if less than 1,000 ft. Residential District  Edit
Total street frontage of Distance of Curb Line of Distance of Structure In Required Docum Sign Bond* Council Order* Chief Electrical Inspector Check Numbers If paying by check, please Zoning: Contractors and Contam Acting As Contractor Type: SIGN ERECTOR ELECT SUPERVISING EAdditional Contacts Typo	lot (in feet)* 202 puter edge (fft)* 3 nner Edge (fft)* 7  nents/Permissions	Public park Expressway if less than 1,000 ft. Residential District
Total street frontage of Distance of Curb Line of Distance of Structure In Distance of Structure In Required Docum Sign Bond* Council Order* Chief Electrical Inspector Check Numbers If paying by check, please Zoning:  ontractors and Contactors Additional Contractors  Typo ES_PAYER	lot (in feet)* 202 puter edge (ft)* 3 nner Edge (ft)* 7  nents/Permissions	Public park Expressway if less than 1,000 ft. Residential District  Edit

#### PUBLIC WAY USE UNIT: PERMIT INFORMATION SHEET

01/07/2011 - Stan Adams

DBA Name <u>FRESH FARMS INTERNATIONAL</u>

Location <u>2626 W. DEVON AVE.</u>

Zip Code <u>60659</u>

Account Number 12018

Site Number 1

Area PERMIT

Permit Type <u>AWN</u>

Permit Number 1094730

Next steps: Department of Buildings - Permit process for signs

Your Public Way Use permit number is shown above. This number is to be used for each item on your DOB application and is needed for the Buildings (DOB) online sign application located @ www.cityofchicago.org/buildings. All signs, canopies, banners, marquees and awnings require a buildings permit. Only a licensed sign erector may apply for the Buildings permit online. The Buildings permit application will ask for the Public Way Use permit number supplied above. For additional information please contact the Buildings Department at (312) 744-3400.

Please return the completed Public Way Use application to City Hall - 121 N. LaSalle Street, Chicago, IL 60602 Room 800. The completed application package must include a copy of the completed DOB application and the Public Way Use application. The Public Way Use application must contain the Alderman's signature, site plans on 8 1/2 X 11 paper, photos of the item(s), the signed Acceptance letter and a copy of the insurance certificate. For additional information please contact BACP at (312)-74-GOBIZ (312-744-6249).

# OF THE PUBLIC WAY APPLICATION



### Sign Permit Application

- 1. Please find attached an application for the use of the public right-of-way. The LEGAL NAME of the applicant will be the entity that the permit will be issued to, as well as the entity that will be responsible for paying annual usage fees and listing the city as co-insured on liability insurance coverage relating to the public way encroachment.
- 2. This application is to be completed for any qualified permanent occupation of public way space. including encroachments on, over or under the street, sidewalk, parkway or alley.
- 3. You must include plans printed on 8-1/2 inch by 11 inch paper which display the items to be located on, over or under the public way. The exact dimensions must be clearly marked on the plans depicting the actual area of public-way affected by the encroachment.
- 4. Include photos of the existing public way encroachment, or the location of the proposed public way encroachment as well as the actual area of public-way affected by the encroachment.
- If the applicant does not have a current account number with the Department of Revenue IRIS, a Business Information Sheet (BIS) must be completed to create an account. Any questions that do not apply to your situation should be marked N/A (not applicable).
- 6. When you have completed the application together with plans and photos, you can send by mail to the location listed below.
  - NOTE: It is the responsibility of the applicant to obtain the signature of the alderman of the ward on the application where the public way use is located prior to submitting.
  - In addition, the applicant shall also obtain the appropriate construction permit(s). Please contact the Department of Buildings and/or the Department of Transportation for details.
- 7. All public way encroachments require review and approval by various City Inspecting Departments. The Public Way Unit will be responsible for obtaining such approvals.
- 8. Once approved, the Public Way Unit will prepare the necessary documents for introduction to the City Council by the alderman of the ward where the use of the public way is to exist.
- 9. After introduction to the City Council, the matter is referred to the Committee on Transportation. If passed, the matter is then sent back to the Council for full passage, at which time the Public Way Unit will notify the applicant by mail.
- 10. The notification will request the first year's annual fee, Certificate of Insurance and acceptance letter signed by applicant.
- 11. Once received, the Public Way Unit will issue and mail your permit for Public Way Use.
- 12. Permits for all privilege types are issued for (5) years and are renewable.

Please submit all of your application materials via mail to our address listed below. No faxes will be accepted.



# APPLICATION TO USE THE PUBLIC RIGHT OF WAY



APPLICANT INFORMATIO LEGAL NAME OF ENTITY: Fres & For	A	
PERMIT MAILING ADDRESS: 2626		
CITY: Mugg STATE:	INTO SCIALI	
CONTACT PERSON: Wike Suigo		1
PHONE: 173-764-3557 FAX: 1	73-764-3649 E-MAIL: DEPARTMENT	
847-9629617	73-764-3649 E-MAIL: Department of Stock Farms wat @ Stock Sumer Pr	Aireir
USE OF THE PUBLIC WAY	/ JAN 6	otection
List the proposed or existing use below Use only one application per public way	and complete the worksheet on page 3.	o / /
TYPE HOW MANY? BUILDIN	y use type.  IG ADDRESS  WAY  W. DEVON AVE	
CAN 5 262	6 W. DEVON AVE	
use and its relationship to surrounding	use of the public way, which maps to scale the proposed right-of-way. All measurements must be indicated.	
APPLICANT CERTIFICATI	ON	
I hereby certify that all statements made are true to the best of my knowledge and	as part of the application, and the attachments herein, delief.	
BY: ( Line more	5 TITLE: NGR	
F.E.I.N. or SOCIAL SECURITY NUMBER:	36-3199011	
ALDERMAN'S APPROVAL	required to notify/obtain approval from the Alderman in	
whose ward your proposed use of the publi	c way is located.	]
ALDERMANS SIGNATURE	WARD 50 DATE	
x Small time		/



City of Chicago | Department of Business Affairs and Consumer Protection | Public Way Use Unit Business Assistance Center | City Hall, Room 800 | 121 North LaSalle Street | Chicago, Illinois 60602 www.cityofchicago.org/bacp | 312.74.GOBIZ (744.6249) | 312.742.1974 (TTY)

# APPLICATION TO USE THE PUBLIC RIGHT OF WAY



#### APPLICATION WORKSHEET

For use by NEW APPLICANTS ONLY.

For renewals obtain form from City Hall, 121 N. LaSalle SL, Rm. 800 or call (312) 74 - GOBIZ (744-6249)

#### DIMENSIONS OF PUBLIC WAY USE WORKSHEET FOR SIGNS (INCLUDES MARQUEES) ONLY

Complete the worksheet for use of the public way and indicate all applicable measurements.

Exnct Street (i.e. S. State St.)	Quantity	Langth of sign structure	Høight of sign strunturø	Dapth of sign structure	Hoight abovo grado	Total dopth ovor public way	Is this sign(s) Illuminated?	Is this an Existing Public Way Uso
2626 W THYON	Ĭ C	22:0		5:0	9:6"	5:0	Y	Ÿ
<u> </u>	1	12:8	4.6"	5:0	9:6	5:0	Y	Y
	l	30:0	4:6"	5:0	9.0	5:0	Y	Y
	1	15:0"		7:6"	8'6"	7.6"	_<	Y
	1	33:9"	4.6"	5:0	9:6	5:0"	Y	7-

See example of required sign plan on page 4.

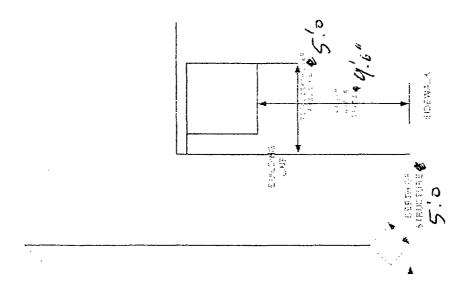
NOTE: Pursuant to section 2-154-030 of the Municipal Code of the City of Chicago the Corporation Counsel of the City of Chicago may require any such additional information from any applicant to achieve full disclosure relevant to the request for action by the City Council or other city agency. Pursuant to section 2-154-020 of the Municipal code of the City of Chicago any material change in the information required above must be provided by supplementing this statement at any time up to the time the City Council or any city agency takes action on the application.



# APPLICATION TO USE THE PUBLIC RIGHT OF WAY



## **EXAMPLE OF SIGN DRAWING**




2626 W DEVOKY AVE

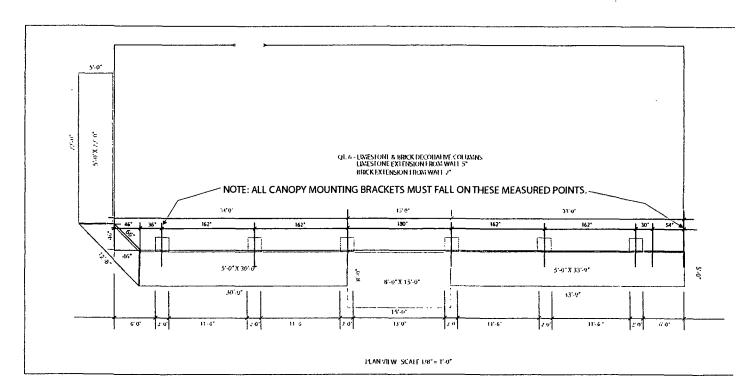
Fresh Farens
interactional winders







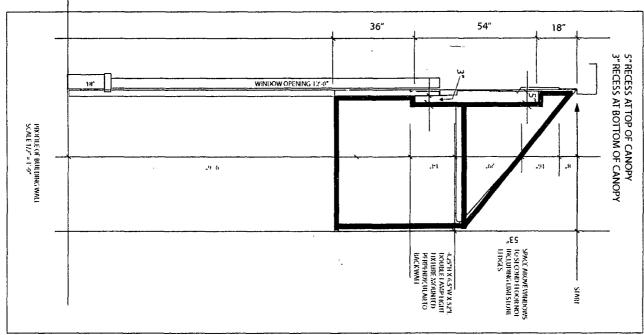












**S-2** 

SIGN TYPE: BUILDING AWNING

LOCATION: 2626 W. DEVON AVE. CHICAGO, IL.

JOB NO. 111210



SHEET NUMBER

THESE CHAMMENS AND THE PROMPTS OF THE INTELLIGIBLE SHAPPING AND ARE USE CELLOWS CHARMEN THE DESCRIPTION ATTWICE AND THE DESCRIPTION AND THE WITH A STATE OF THE CHARMEN AND THE

FRESH FARM INTERNATIONAL MARKET, CHICAGO, IL. DATE 11-12-10

DAIS 11-12-10 DRAANBY ATH SCHE AS MOTED

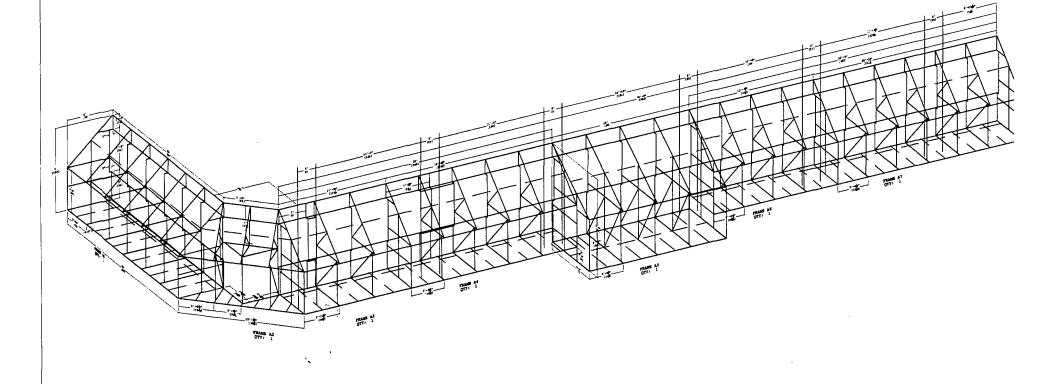


Friedly Bar Spe 8840 SAN BAR STORESAN SAN BAR STORESAN SAN

REV. 12-02-10 ATH



Al Innovations
"We Deliver Results"
TEL: 877-352-8014
FAX: 877-308-8720



Job # 270991

Fresh Farms


Date Drawn: 11-30-10 Drawn By: R Jacobs Designed Especially For:

Holland Design



Awning Innovations

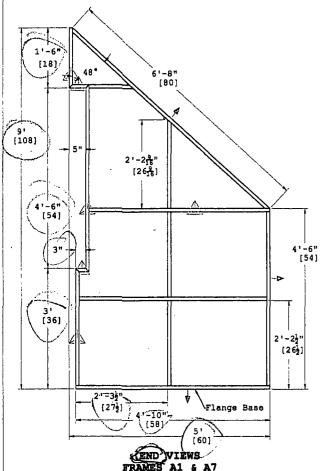
"We Deliver Results" TEL: 877-352-8014 FAX: 877-308-8720

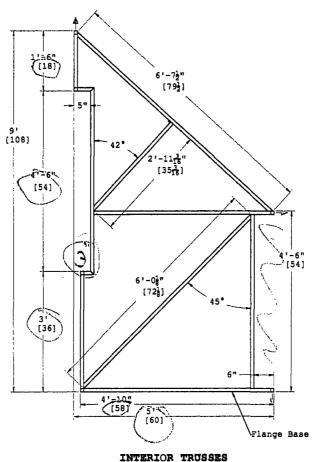




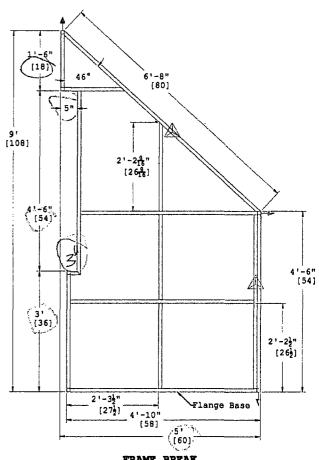
Al Innovations
"We Deliver Results"
TEL: 877-352-8014
FAX: 877-308-8720

	REVISION HISTORY				
REV	DE <b>S</b> CRIPTION	DATE	APPROVE		
01	Modified Frame Profile, Added Notch on Corner	12-03-10	RDJ		
02	Added Column Detail to ISO	12-09-10	RDJ		





FRAMES A1, A3, A4, A6 & A7



FRAME BREAK FRAMES A1 - A4, A6 6 A7

Job # 27099I Fresh Farms

Date Drawn: 11-30-10 Drawn By: R Jacobs

Designed Especially For: Holland Design One - Shed Awning Built in 7 Sections
Mill Finish Aluminum Frames
2722 Forest Green & 2751 Orange Frad

2722 Forest Green & 2751 Orange Eradilite Fabrics,

Horizontally OL Seamed CP06 - Green & CP09 - Orange Vinyl Trim

**Eradicated Graphics** 

86 Z-Clips

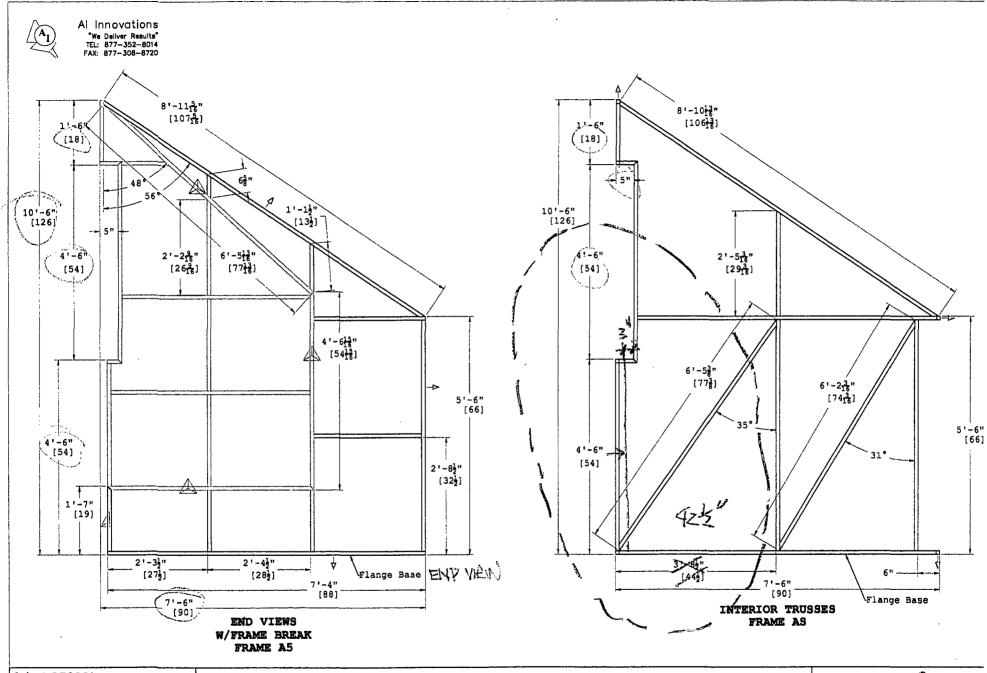
88 Pieces of T-Bar Cut to Fit

120 Pieces of White Eggcrate Cut to Fit

60 Sets of Section Bolts

Approval Signature

Date ZOAN



Job # 270991 Fresh Farms

Date Drawn: 11-30-10 Drawn By: R Jacobs Designed Especially For: Holland Design



Awning Innovations

"We Deliver Results" TEL: 877-352-8014 FAX: 877-308-8720 Approval Signature

Date



SIGN TYPS: BUILDING AWNINGS / SOULH AND EAST ELEVATIONS LOCATION: 2626 W. DEVON AVE. CHICAGO, IL

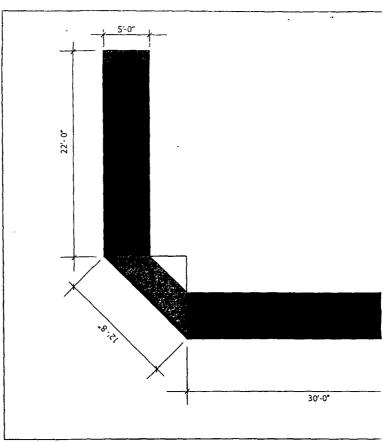
JOB NO. 11-16-10

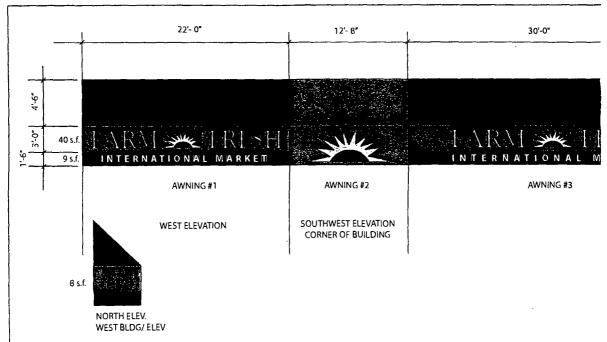
FARM FRESH INTERNATIONAL MARKET CHICAGO IL OAIE 11-16-10 DRAWN BY. ATH SCAE AS NOTED

\* THE LE CRAMMENT AND THE PROPERTY OF THE HISTORY RESIDENCE AND HIS TO CONTROL OF THE CORT THE CORT AND HIS THE CORT THE CORT THE CORT AND HIS THE CORT THE CORT AND HIS CONTROL OF THE CORT AND CONTROL OF THE HISTORY CORT AND COR



FHCHE 847 818-8948 FOR 847 818-8948





#### PLAN VIEW SCALE 1/8" = 1'-0"

