

City of Chicago

Office of the City Clerk

Document Tracking Sheet



SO2022-2049

Meeting Date:

Sponsor(s):

Type:

Title:

Committee(s) Assignment:

7/20/2022

Misc. Transmittal

Ordinance

. .

Zoning Reclassification Map No. 3-F at 421-547 W Division St, 420-546 W Elm St, 529-547 W Elm St, 528-536 W Hobbie St, 529-547 W Hobbie St, 528-546 W Oak St, 1001-1031 N Larrabee St, 1111-1175 N Larrabee St, 1000-1174 N Cambridge Ave, 1143-1175 N Cambridge Ave, 1142-1174 N Cleveland Ave, 1143-1175 N Cleveland Ave, 1142-1174 N Hudson Ave and 1143-1175 N Hudson Ave - App No. 21080 Committee on Zoning, Landmarks and Building Standards

#21080 INTRO DATE JULY 20, 2022

<u>ORDINANCE</u>

BE IT ORDAINED BY THE CITY COUNCIL OF THE CITY OF CHICAGO:

SECTION 1. Title 17 of the Municipal Code of Chicago, the Chicago Zoning Ordinance, is hereby amended by changing all of the Residential/Commercial Planned Development 1006 District symbols and indications as shown on Map No. 3-F in the area bounded by

West Division Street; the west line of North Sedgwick Avenue; West Elm Street; North Cambridge Avenue; West Oak Street; North Larrabee Street; West Hobbie Street; a line 70 feet east of and parallel to the east line of North Larrabee Street; a line 104.15 feet north of and parallel to north line of West Hobbie Street; North Larabee Street,

to those of a DX-3 Downtown Mixed-Use District.

SECTION 2. Title 17 of the Municipal Code of Chicago, the Chicago Zoning Ordinance, is

hereby amended by changing all of the DX-3 Downtown Mixed-Use District symbols and

indications as shown on Map No. 3-F in the area bounded by

West Division Street; the west line of North Sedgwick Avenue; West Elm Street; North Cambridge Avenue; West Oak Street; North Larrabee Street; West Hobbie Street; a line 70 feet east of and parallel to the east line of North Larrabee Street; a line 104.15 feet north of and parallel to north line of West Hobbie Street; North Larabee Street,

to those of Residential/Commercial Planned Development 1006, as amended, which is hereby

established in the area described above and subject to such use and bulk regulations set forth in

the Plan of Development attached hereto and to no others.

SECTION 3. This ordinance takes effect after its passage and due publication.

Common Street Address: 421-547 West Division: 420-546 West Elm Street; 529-547 West Elm Street; 528-536 West Hobbie Street; 529-547 West Hobbie Street; 528-546 West Oak Street; 1001-1031 North Larrabce Street; 1111-1175 North Larrabee Street; 1000-1174 North Cambridge Avenue; 1143-1175 North Cambridge Avenue: 1142-1174 North Cleveland Avenue; 1143-1175 North Cleveland Avenue; 1142-1174 North Hudson Avenue; 1143-1175 North Hudson Avenue

PLANNED DEVELOPMENT STATEMENTS

- 1. The area delineated herein as Planned Development Number 1006, as amended, (the "Planned Development") consists of approximately 420,996 square feet of property which is depicted on the attached Planned Development Boundary and Property Line Map (Property) and is controlled by the Applicant, Parkside Associates, LLC, an Illinois limited liability company and owned by the Chicago Housing Authority.
 - 2. The requirements, obligations and conditions contained within this Planned Development shall be binding upon the Applicant, its successors and assigns and, if different than the Applicant, the legal title holders and any ground lessors. All rights granted hereunder to the Applicant shall inure to the benefit of the Applicant's successors and assigns and, if different than the Applicant, the legal title holder and any ground lessors. Furthermore, pursuant to the requirements of Section 17-8-0400 of the Chicago Zoning Ordinance, the Property, at the time of application for amendments, modifications or changes (administrative, legislative or otherwise) to this Planned Development are made, shall be under single ownership or designated control. Single designated control is defined in Section 17-8-0400.
 - 3. All applicable official reviews, approvals or permits are required to be obtained by the Applicant or its successors, assignees or grantees. Any dedication or vacation of streets or alleys or grants of easements or any adjustment of the right-of-way shall require a separate submittal to the Department of Transportation on behalf of the Applicant or its successors, assigns or grantees.

Any requests for grants of privilege, or any items encroaching on the public way, shall be in compliance with the Planned Development.

Ingress or egress shall be pursuant to the Planned Development and may be subject to the review and approval of the Departments of Planning and Development and Transportation. Closure of all or any public street or alley during demolition or construction shall be subject to the review and approval of the Department of Transportation.

Pursuant to a negotiated and executed Perimeter Restoration Agreement ("Agreement") by and 'between the Department of Transportation's Division of Infrastructure Management and the Applicant, the Applicant shall provide improvements and restoration of all public way adjacent to the property, which may include, but not be limited to, the following as shall be reviewed and determined by the Department of Transportation's Division of Infrastructure Management:

- Full width of streets
- Full width of alleys
- Curb and gutter
- Pavement markings
- Sidewalks

Applicant Parkside Associates, LLC Address, 421-547 West Division, 420-546 West Elm Street, 529-547 West Elm Street, 528-536 West Hobbie Street; 529-547 West Hobbie Street, 528-546 West Oak Street, 1001-1031 North Larrabee Street, 1111-1175 North Larrabee Street, 1000-1174 North Cambridge Avenue; 1133-1175 North Cambridge Avenue, 1142-1174 North Cleveland Avenue, 1143-1175 North Cleveland Avenue, 1142-1174 North Hadson Avenue, 1143-1175 North Hadson Avenue, 1143-1175 North Cleveland Avenue, 1143-1175 North Cleveland Avenue, 1142-1174 North Hadson Introduced, July 20, 2022 Plan Commission, December 12, 2022

- ADA crosswalk ramps
- Parkway & landscaping

The Perimeter Restoration Agreement must be executed prior to any Department of Transportation and Planned Development Part II review permitting. The Agreement shall reflect that all work must comply with current Rules and Regulations and must be designed and constructed in accordance with the Department of Transportation's Construction Standards for work in the Public Way and in compliance with the Municipal Code of Chicago Chapter 10-20. Design of said improvements should follow the Department of Transportation's Rules and Regulations for Construction in the Public Way as well as The Street and Site Plan Design Guidelines. Any variation in scope or design of public way improvements and restoration must be approved by the Department of Transportation.

- 4. This Plan of Development consists of 17 Statements:
 - a) a Bulk Regulations Table;
 - b) a Planned Development Boundary Map;
 - c) a Zoning Map;
 - d) a Land Use Map;
 - e) Subarea Map;
 - f) the Energy Efficiency and Sustainable Development Features Exhibit as published in the City Council Journal of Proceedings on February 8, 2006 at the page numbers noted (70375 and 70376) - Provided such exhibit only relates to Buildings 1-14;
 - g) the following maps attached to the Planned Development, as published in the City Council Journal of Proceedings on February 8, 2006 at the page numbers noted
 - i. Site plan Block 1 (70382)- Except to the extent modified by minor change granted October 9, 2018 and further modified herein with respect to Subarea C
 - ii. Site plan Block 2 (70383)
 - iii. Site plan Block 3 (70384) Except to the extent modified by minor change granted March 15, 2014 with respect to Building Numbers 2 and 11
 - iv. Site plan Block 4 (70385)
 - v. Site plan Block 5 (70386) Except to the extent modified by minor change granted October 9, 2018 with respect to Building Numbers 17, 18, 31 and 32
 - vi. Site plan Block 7 (70388) Except to the extent modified by minor change granted October 9, 2018 with respect to Building Numbers 23 and 24 and further modified herein with respect to Subarea D

Applicant Parkside Associates LLC

Address 421-547 West Division, 420-546 West Elm Street, 529-547 West Elm Street, 528-536 West Hobbie Street, 529-547 West Hobbie Street, 528-546 West Oak Street, 1001-1031 North Fartabee Street, 1111-1175 North Fartabee Street, 1000-1174 North Cambridge Avenue, 1143-1175 North Cambridge Avenue, 1142-1174 North Cleveland Avenue, 1143-1175 North Cleveland Avenue, 1142-1174 North Hudson Avenue, 1143-1175 North Hudson Avenue, 1143-117

Plan Commission, December 12, 2022 -

- vii. Building Numbers 1, 4 and 6 Front Elevation, South Wing, Building Number 1 (70392)
- viii. Building Numbers 1, 4 and 6 Main Entry Elevation, Building Number 1 (70393)
- ix. Building Numbers 1, 4 and 6 Front Elevation, West Wing, Building Number 1 (70394)
- x. Building Numbers 1, 4 and 6 Side Elevations 1 and 2, Building Number 1 (70395)
- xi. Building Numbers 1, 4 and 6 Rear Elevation, West Wing, Building Number 1 (70396)
- xii. Building Numbers 1, 4 and 6 -- Rear Elevation, South Wing, Building Number 1 (70397)
- xiii. Building Numbers 2, 3 and 5 Front Elevation, Building Number 3.
 (70398) Except to the extent modified by minor change granted March 15, 2014 with respect to Building Number 2
- xiv. Building Numbers 2, 3 and 5 Side Elevation Number 2, Building Number 3 (70399) - Except to the extent modified by minor change granted March 15, 2014 with respect to Building Number 2
- xv. Building Numbers 2, 3 and 5 Rear Elevation, Building Number 3 (70400) Except to the extent modified by minor change granted March 15, 2014 with respect to Building Number 2
- xvi. Typical Townhouse Elevations, Building Number 9 (70401)
- xvii. Typical Townhouse Elevations, Building Number 14 (70402)
- xviii. Typical Townhouse Elevations, Building Number 7 (70403)
- xix. Unit U, Townhouse Front Elevation (70404)
- xx. Unit V, Townhouse Front Elevation (70405)
- xxi. Unit W, Townhouse Front Elevation (70406)
- xxii. Unit X, Townhouse Front Elevation (70407)
- xxiii. Unit Y, Townhouse Front Elevation (70408)
- xxiv. Unit Z, Townhouse Front Elevation (70409)
- xxv. Townhouse Ordinance Compliance Matrix, pages 1-6 (70410-70415)Except that all references to Building Numbers 17, 18, 19, 20, 21, 22, 23, 24, 25, 26, 27, 28, 29, 30, 31, 32 are hereby deleted
- h) Minor change granted March 5, 2014
- i) Minor change granted October 9, 2018 Except to the extent modified herein with respect to Subarea C & D, and except to the extent there are any references to Block 6 and Block 8 of the Planned Development.
- j) Site Plan Subarea C

Applicant: Parkside Associates, LLC

Address 421-547 West Division, 420-546 West Llm Street, 529-547 West Edm Street, 528-536 West Hobbie Street, 529-547 West Hobbie Street, 528-546 West Oak Street, 1001-1031 North Larrabee Street, 1111-1175 North Larrabee Street, 1000-1174 North Cambridge Avenue, 1143-1175 North Cambridge Avenue, 1142-1174 North Cleveland Avenue, 1143-1175 North Cleveland Avenue, 1143-1175 North Hudson Avenue, 1143-117

Plan Commission, December 12, 2022.

- k) Roof Plan Subarea C
- 1) Landscape Plan Subarea C
- m) Planting List Subarea C
- n) Subarea C Exterior Elevations Building 16 (South and East Elevations)
- o) Subarea C Exterior Elevations Building 16 (North and West Elevations)

Full-sized copies of the Site Plan, Landscape Plan and Building Elevations are on file with the Department of Planning and Development. In any instance where a provision of this Planned Development conflicts with the Chicago Building Code, the Building Code shall control. This Planned Development conforms to the intent and purpose of the Chicago Zoning Ordinance, and all requirements thereto, and satisfies the established criteria for approval as a Planned Development. In case of a conflict between the terms of this Planned Development Ordinance and the Chicago Zoning Ordinance, this Planned Development shall control.

- 5. The following uses shall be permitted in this Planned Development:
 - a) Subarea A: Dwelling units located above the ground floor, Dwelling units located on the ground floor, Multi-unit (3+ units) residential, Townhouse; community center; medical service; office; Accessory Parking and Accessory Uses.
 - b) Subarea B: Dwelling units located above the ground floor, Dwelling units located on the ground floor, Multi-unit (3+ units) residential, Townhouse; community center; medical service; office; Accessory Parking and Accessory Uses.
 - c) Subarea C: Dwelling units located above the ground floor, Dwelling units located on the ground floor, Multi-unit (3+ units) residential, Accessory Parking and Accessory Uses.
 - d) Subarea D: Dwelling units located above the ground floor, Dwelling units located on the ground floor, Multi-unit (3+ units) residential, Townhouse; Accessory Parking and Accessory Uses
- 6. On-Premise signs and temporary signs, such as construction and marketing signs, shall be permitted within the Planned Development, subject to the review and approval of the Department of Planning and Development. Off-Premise signs are prohibited within the boundary of the Planned Development.
- 7. For purposes of height measurement, the definitions in the Chicago Zoning Ordinance shall apply. The height of any building shall also be subject to height limitations, if any, established by the Federal Aviation Administration.
- 8. The maximum permitted floor area ratio (FAR) for the Property shall be in accordance with the attached Bulk Regulations and Data Table. For the purpose of FAR calculations and measurements, the definitions in the Zoning Ordinance shall apply. The permitted FAR

Address 421-547 West Division 420-546 West Elm Street, 529-547 West Elm Street, 528-536 West Hobbie Street, 529-547 West Hobbie Street, 528-546 West Oak Street, 1001-1031 North Larrabee Street, 1111-1175 North Larrabee Street, 1000-1174 North Cambridge Avenue, 1143-1175 North Cambridge Avenue, 1143-1175 North Cleveland Avenue, 1143-1175 North Cleveland Avenue, 1143-1175 North Cleveland Avenue, 1143-1175 North Hudson Avenue, 1143-1

Plan.Commission December 12/2022

identified in the Bulk Regulations and Data Table has been determined using a net site area of 420,996 square feet and a base FAR of 2.5.

- 9. Upon review and determination, Part II Review, pursuant to Section 17-13-0610, a Part II Review Fee shall be assessed by the Department of Planning and Development. The fee, as determined by staff at the time, is final and binding on the Applicant and must be paid to the Department of Revenue prior to the issuance of any Part II approval.
- 10. The Site and Landscape Plans shall be in substantial conformance with the Landscape Ordinance and any other corresponding regulations and guidelines, including Section 17-13-0800. Final landscape plan review and approval will be by the Department of Planning and Development. Any interim reviews associated with site plan review or Part II reviews, are conditional until final Part II approval.
- 11. Prior to the Part II Approval (Section 17-13-0610 of the Chicago Zoning Ordinance) in Sub-Area D, the Applicant shall submit a site plan, landscape plan and building elevations for Sub-Area D for review and approval by the Department of Planning and Development (DPD). Provided that the Site Plan Submittal required hereunder is in general conformance with the Planned Development and provided Applicant has timely provided all Site Plan Submittals, the Commissioner of DPD (the "Commissioner") shall issue such Site Plan Approval. The foregoing nothwithstanding, prior to the Commissioner's issuance of such Site Plan Approval, the Applicant shall present the Site Plan (as a courtesy presentation) to the Chicago Plan Commission, during a public meeting. Review and approval by DPD is intended to assure that specific development components substantially conform with the Planned Development (PD) and to assist the City in monitoring ongoing development. Sub-Area Site Plan Approval Submittals (Section 17-13-0800) need only include that portion of the Property for which approval is being sought by the Applicant. If the Applicant is seeking approval for a portion of the Property that represents less than an entire Sub-Area, the Applicant shall also include a site plan for that area of the Property which is bounded on all sides by either public Rights-of-Way or the boundary of the nearest Sub-Area. The site plan provided shall include all dimensioned and planned street Rights-of-Way.

No Part II Approval for any portion of the Property shall be granted until Site Plan approval has been granted. Following approval by DPD, the approved Sub-Area Site Plan Approval Submittals, supporting data and materials shall be made part of the main file and shall be deemed to be an integral part of the PD.

After approval of the Sub-Area Site Plan, changes or modifications may be made pursuant to the provisions of Statement 13. In the event of any inconsistency between approved plans and the terms of the PD, the terms of the PD shall govern. Any Sub Area Site Plan Approval Submittals shall, at a minimum, provide the following information:

- fully-dimensioned site plan (including a footprint of the proposed improvements);
- fully-dimensioned building elevations;

Plan Commission December 12, 2022

Applicant Parkside Associates, LLC

Address: 421-547 West Division, 420-546 West Elm Street, 529-547 West Elm Street, 528-536 West Hobbie Street, 529-547 West Hobbie Street, 528-546 West Oak Street, 1001-1031 North Larrabee Street, 1111-1175 North Larrabee Street, 1000-1174 North Cambridge Avenue, 1143-1175 North Cleveland Avenue, 1143-1175 North Cleveland Avenue, 1143-1175 North Cleveland Avenue, 1143-1175 North Hudson Avenue, 1143-11

- fully-dimensioned landscape plan(s); and,
- statistical information applicable to the subject Sub-Area, including floor area, the applicable floor area ratio, uses to be established, building heights and setbacks.

Sub Area Site Plan Approval Submittals shall include all other information necessary to illustrate substantial conformance to the PD.

- 12. The Applicant shall comply with Rules and Regulations for the Maintenance of Stockpiles promulgated by the Commissioners of the Departments of Streets and Sanitation, Fleet and Facility Management and Buildings, under Section 13-32-085, or any other provision of the Municipal Code of Chicago.
- 13. The terms and conditions of development under this Planned Development ordinance may be modified administratively, pursuant to Section 17-13-0611-A, by the Zoning Administrator upon the application for such a modification by the Applicant, its successors and assigns and, if different than the Applicant, the legal title holders and any ground lessors.
- 14. The Applicant acknowledges that it is in the public interest to design, construct and maintain the project in a manner which promotes, enables and maximizes universal access throughout the Property. Plans for all buildings and improvements on the Property shall be reviewed and approved by the Mayor's Office for People with Disabilities to ensure compliance with all applicable laws and regulations related to access for persons with disabilities and to promote the highest standard of accessibility.
- 15. The Applicant acknowledges that it is in the public interest to design, construct, renovate and maintain all buildings in a manner that provides healthier indoor environments, reduces operating costs and conserves energy and natural resources. The Applicant shall obtain the number of points necessary to meet the requirements of the Chicago Sustainable Development Policy, in effect at the time the Part II review process is initiated for each improvement that is subject to the aforementioned Policy and must provide documentation verifying compliance.
- 16. The Applicant acknowledges that it is the policy of the City to maximize opportunities for Minority and Women-owned Business Enterprises ("M/WBEs") and city residents to compete for contracts and jobs on construction projects approved through the planned development process. To assist the city in promoting and tracking such M/WBE and city resident participation, an applicant for planned development approval shall provide information at three points in the city approval process. First, the applicant must submit to DPD, as part of its application for planned development approval, an M/WBE Participation Proposal. The M/WBE Participation Proposal must identify the applicant's goals for participation of certified M/WBE firms in the design, engineering and construction of the project, and of city residents in the construction work. The city encourages goals of (i) 26% MBE and 6% WBE participation (measured against the total construction budget for the project or any phase thereof), and (ii) 50% city resident hiring (measured against the total construction work hours for the project or any phase thereof). The M/WBE Participation Proposal must include a

Address 421-547 West Division, 420-546 West Elm Street, 529-547 West Elm Street, 528-536 West Hobbie Street, 529-547 West Hobbie Street, 528-546 West Oak Street, 1001-1031 North Larrabee Street, 1111-1175 North Larrabee Street, 1000-1174 North Cambridge Avenue, 1133-1175 North Cambridge Avenue, 1142-1174 North Cleveland Avenue, 1143-1175 North

Plan Commission December 12, 2022

Applicant Parkside Associates, LLC

description of the Applicant's proposed outreach plan designed to inform M/WBEs and city residents of job and contracting opportunities. Second, at the time of the Applicant's submission for Part II permit review for the project or any phase thereof, the Applicant must submit to DPD (a) updates (if any) to the Applicant's preliminary outreach plan, (b) a description of the Applicant's outreach efforts and evidence of such outreach, including, without limitation, copies of certified letters to M/WBE contractor associations and the ward office of the alderman in which the project is located and receipts thereof; (c) responses to the Applicant's outreach efforts, and (d) updates (if any) to the applicant's M/WBE and city resident participation goals. Third, prior to issuance of a Certificate of Occupancy for the project or any phase thereof, the Applicant must provide DPD with the actual level of M/WBE and city resident participation in the project or any phase thereof, and evidence of such participation. In addition to the forgoing, DPD may request such additional information as the department determines may be necessary or useful in evaluating the extent to which M/WBEs and city residents are informed of and utilized in planned development projects. All such information will be provided in a form acceptable to the Zoning Administrator. DPD will report the data it collects regarding projected and actual employment of M/WBEs and city residents in planned development projects twice yearly to the Chicago Plan Commission and annually to the Chicago City Council and the Mayor.

17. This Planned Development shall be governed by Section 17-13-0612. Should this Planned Development ordinance lapse, the Zoning Administrator shall initiate a Zoning Map. Amendment to rezone the property to PD 1006 as approved on February 8, 2006.

1028412 9

Applicant Parkside Associates, LLC Address 421 547 West Division, 420-546 West Elm Street, 529-547 West Elm Street, 528-536 West Hobbie Street, 529-547 West Hobbie Street, 528-546 West Oak Street, 1001-1031 North Larrabee Street, 1111-1175 North Larrabee Street, 1000-1174 North Cambridge Avenue 1143-1175 North Cambridge Avenue, 1142-1174 North Cleveland Avenue, 1143-1175 North Cleveland Avenue, 1142-1174 North Hudson Avenue, 1143-1175 North Hudson Avenue, 1142-1174 North Cleveland Avenue, 1143-1175 North Cleveland Avenue, 1142-1174 North Hudson Avenue, 1143-1175 North Hudson Avenue, 1142-1174 North Fleveland Avenue, 1143-1175 North Cleveland Avenue, 1142-1174 North Hudson Avenue, 1143-1175 North Hudson Avenue, 1142-1174 North Fleveland Avenue, 1143-1175 North Cleveland Avenue, 1142-1174 North Hudson Avenue, 1143-1175 North Hudson Avenue, 1142-1174 North Fleveland, 1143-1175 North Cleveland Avenue, 1142-1174 North Hudson Plan Commission, December 12, 2022

Residential Planned Development Number 1006, as Amended Revised Bulk Regulations Table

Gross Site Area Area In public right of way	Sub Area A = $326,133$ sq. ft. (7.49 acres)Sub Area B = $246,900$ sq. ft. (5.67 acres)Sub Area C = $39,336$ sq. ft. (.90 acres)Sub Area D = $32,755$ sq. ft. (.75 acres)Total =645,124 sq. ft. (14.81 acres)Sub Area A = $114,180$ sq. ft. (2.62 acres)
	Sub Area B = $82,341$ sq. ft. (1.90 acres) Sub Area C = $14,489$ sq. ft. (.33 acres) Sub Area D = $13,118$ sq. ft. (.30 acres) Total = $224,128$ sq. ft. (5.15 acres)
Net Site Area	Sub Area A = $211,953$ sq. ft. (4.86 acres)Sub Area B = $164,559$ sq. ft. (3.78 acres)Sub Area C = $24,847$ sq. ft. (0.57 acres)Sub Area D = $19,637$ sq. ft. (0.45 acres)Total = $420,996$ sq. ft. (9.66 acres)
Floor Area Ratio	Sub Area A = FAR of 2.5 Sub Area B = FAR of 2.7 Sub Area C = FAR of .6 Sub Area D = FAR of 2.5 Total = FAR of 2.5
Maximum Number of Dwelling Units:	Sub Area A = 374 unitsSub Area B = 320 unitsSub Area C = 6 unitsSub Area D = 82 unitsTotal =782 units
Maximum Site Coverage	In accordance with Site Plan
Minimum Number of Accessory Off Street Parking Spaces:	Sub Area A = 315 spaces Sub Area B = 255 spaces Sub Area C = 12 spaces Sub Area D = Parking to be provided at a 1 parking space to 2 dwelling unit ratio pursuant to Sections 17-4-0301, 17-10-102-B, and 17-10-208 of the Chicago Zoning Ordinance

Applicant Parkside Associates, LLC

;

....

Address: 421-547 West Division, 420-546 West Elm Street, 529-547 West Elm Street. 528-536 West Hobbie Street, 529-547 West Hobbie Street, 528-546 West Oak Street, 1001-1031 North Latrabee Street; 1111-1175 North Lanabee Street, 1000-1174 North Cambridge Avenue, 1143-1175 North Cambridge Avenue, 1142-1174 North Cleveland Avenue, 1143-1175 North Cleveland Avenue: 1142-1174 North Hudson Avenue: 1143-1175 North Hudson Avenue Introduced July 20, 2022

Plan Commission, December 12, 2022

Minimum Bike Parking	Sub Area C = 6 bike spaces
· · · · · ·	Sub Area $D = 1$ bike space per dwelling unit
Off Street Loading	Sub Area D = Minimum off street loading to be provided in accordance with Section 17-10-1100 of the Chicago Zoning Ordinance
Minimum Building Setbacks:	In accordance with Site Plan.
Minimum Open Space	Sub Area D - Minimum open space to be provided in accordance with Section 17-4-0410 of the Chicago Zoning Ordinance
Minimum Building Height:	Sub Area A and Sub Area B, in accordance with existing building elevations.
	Sub Area C = 42 feet
	Sub Area $D = 100$ feet
Green Roofs	Not less than 25% of net roof area
Mid-rise Buildings:	(net roof area means roof area not covered by mechanical systems.)

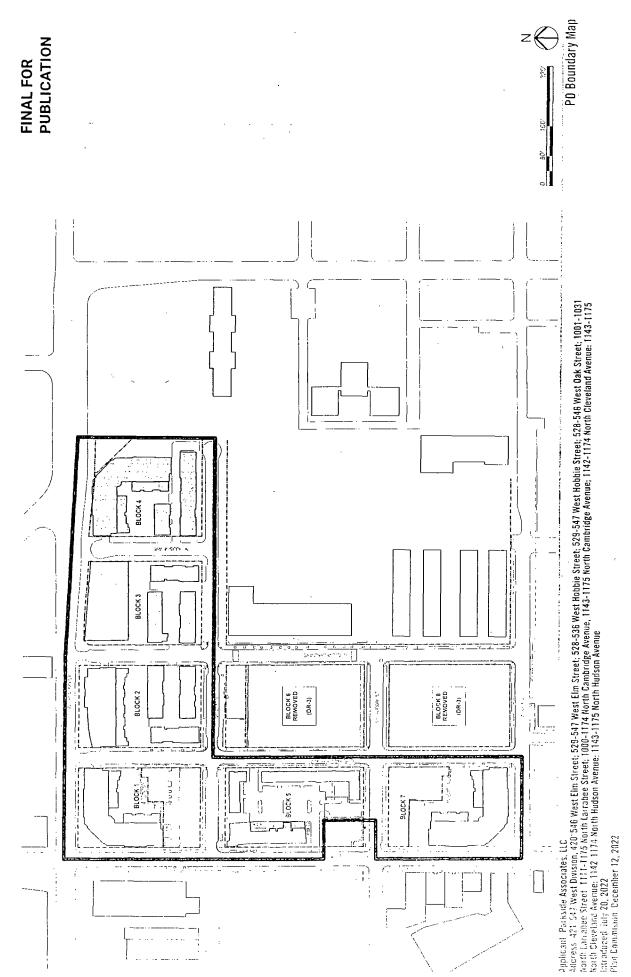
1029706.10

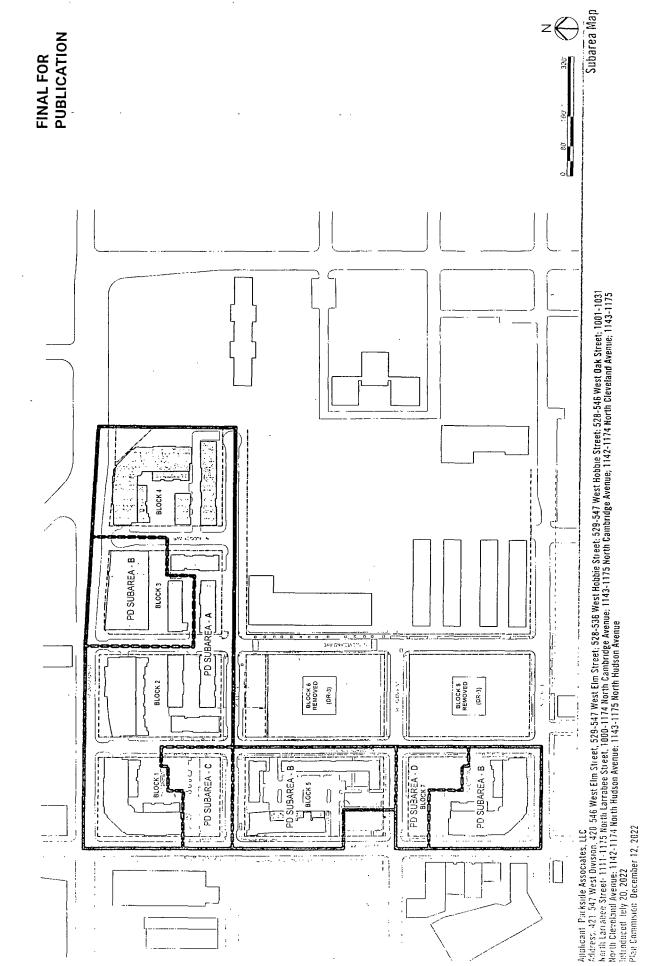
Applicant: Parkside Associates, LLC Appreare Taksue Associates, 110 Address: 421-547 West Division, 420-546 West Llm Street, 529-547 West Elin Street, 528-536 West Hobbie Street, 529-547 West Hobbie Street, 528-546 West Oak Street, 1001-1031 North Larrabee Street, 1111-1175 North Larrabee Street, 1000-1174 North Cambridge Avenue, 1143-1175 North Cambridge Avenue, 1142-1174 North Cleveland Avenue, 1143-1175 North Cleveland Avenue, 1142-1174 North Hudson Avenue, 1143-1175 North Hudson Avenue Introduced Haly 20: 2022

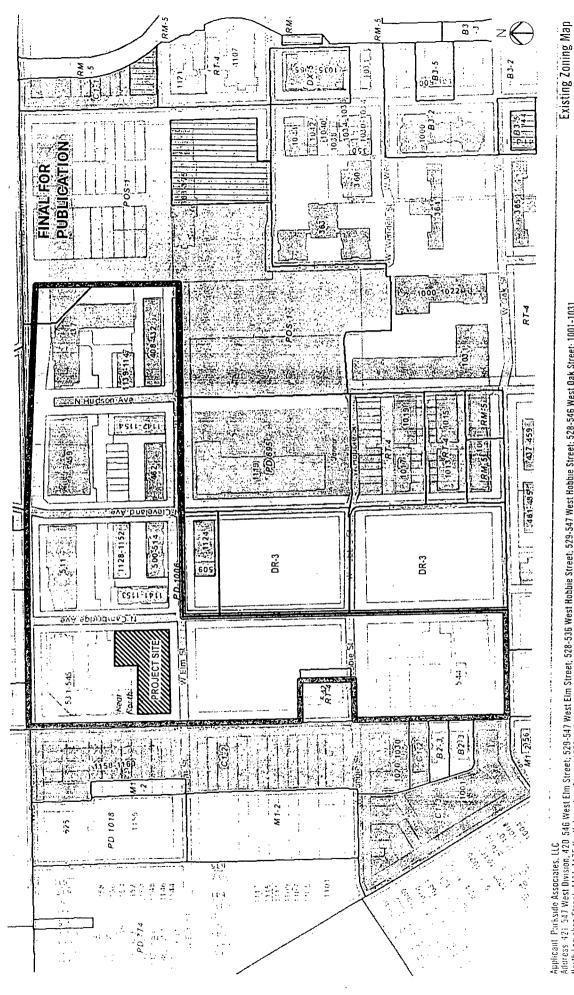
.

Plan Commission, December 12, 2022

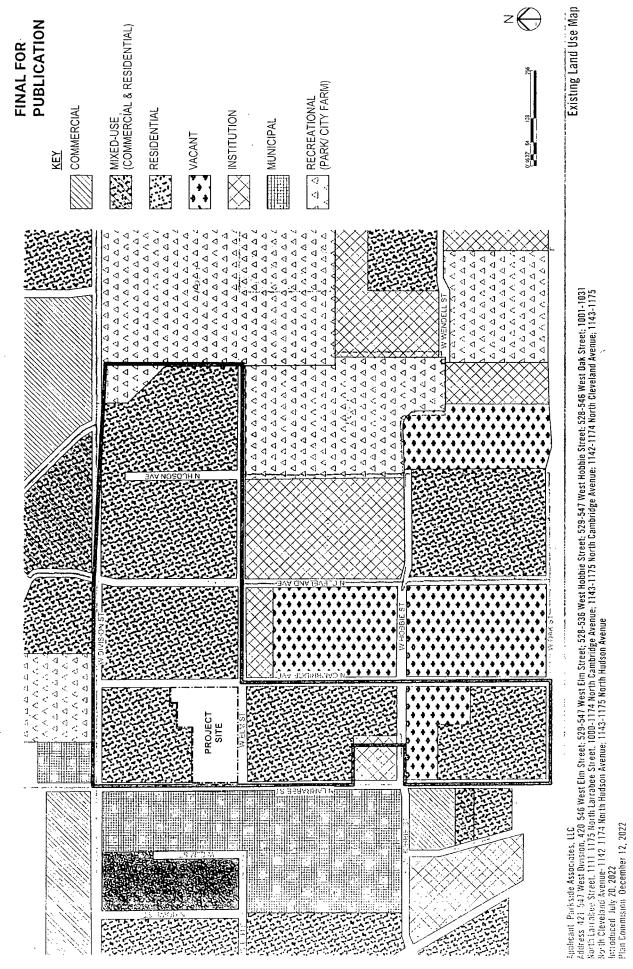
,







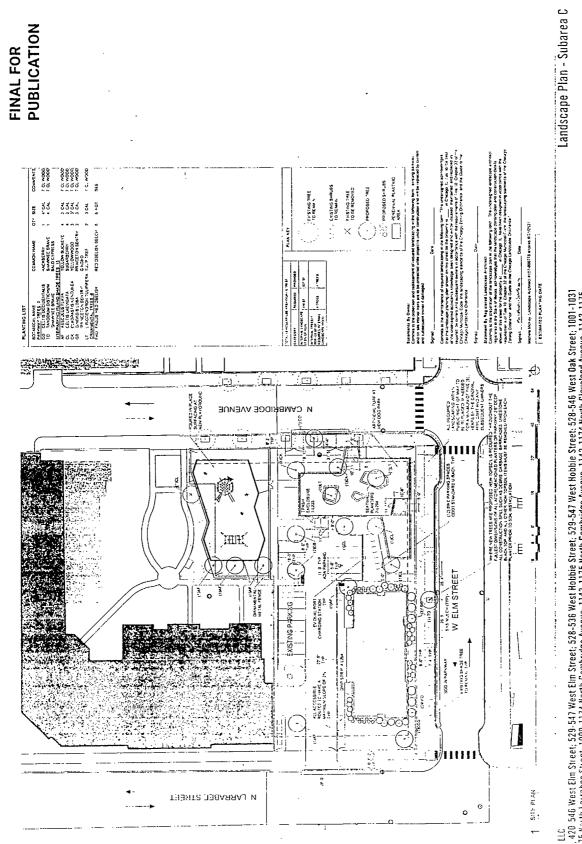


Aupficeant Parkside Associates, LLC Aduress 421 547 West Division, 420 546 West Elm Street, 529-547 West Elm Street, 528-536 West Hobbie Street, 529-547 West Hobbie Street, 1001-1031 North Larrabee Street, 1111 1175 North Larrabee Street, 1000-1174 North Cambridge Avenue, 1143-1175 North Cambridge Avenue, 1142-1174 North Cleveland Avenue, 1143-1175 North Cleveland Avenue, 1142-1174 North Hudson Avenue, 1143-1175 North Cambridge Avenue, 1142-1174 North Cleveland Avenue, 1143-1175 North Cleveland Avenue, 1142-1174 North Hudson Avenue, 1143-1175 North Cambridge Avenue, 1142-1174 North Cleveland Avenue, 1143-1175 North Cleveland Avenue, 1142-1174 North Hudson Avenue, 1143-1175 North Cambridge Avenue, 1142-1174 North Cleveland Avenue, 1143-1175 North Cleveland Avenue, 1142-1174 North Hudson Avenue, 1143-1175 North Venue









Applicant Parksde Associates, LLC Eddress 421-547 West Division, 420-546 West Elm Street, 528-536 West Hobbie Street, 529-547 West Hobbie Street, 528-546 West Oak Street, 1001-1031 Houth Charadee Street, 1111-1175 North Larrabee Street, 1000-1174 North Cambridge Avenue; 1143-1175 North Cambridge Avenue; 1142-1174 North Cleveland Avenue: 1143-1175 North Charadina Avenue, 1142-1174 North Hudson Avenue, 1143-1175 North Cambridge Avenue; 1142-1174 North Cleveland Avenue: 1143-1175 Hutroduced July 20, 2022 Plan Commission December 12, 2022

BOTANICAL NAME PARKWAY TREES	COMMON NAME	SIZE	
CELTIS OCCIDENTALIS TAXODIUM DISTICHUM 'SHAWNEE BRAVE'	HACKBERRY SHAWNEE BRAVE BALD CYPRESS	4" CAL. 4" CAL.	7' CL.WOOD 7' CL.WOOD
SITE/PARKING ISLAND SHADE TREES AESCULUS FLAVA CELTIS LAEVIGATA CLADRASTIS KENTUKEA GINGKO BILOBA PRINCETON SENTRY' HEDIODENDRON THINIDIEEA	YELLOW BUCKEYE SUGARBERY YELLOWWOOD PRINCETON SENTRY GINGKO	3" CAL. 7" CL 3" CAL. 7" CL. 3" CAL. 7" CL. 3" CAL. 7" CL. 3" CAL. 7" CL.	7: CL WOOD 7: CL.WOOD 7: CL.WOOD 7: CL.WOOD
ORNAMENTAL TREES FAGUS 'RED OBELISK'	RED OBELISK BEECH	6' HGT B&B	
DECIDUOUS AND EVERGREEN SHRUBS CEANOTHUS AMERICANUS DIERVILLA 'KODIAK RED' FOTHERGILLA 'KODIAK RED' FOTHERGILLA GARDENII HYDRANGEA QUE' PEEWEE PINUS MUGO 'SLOWNOUND' RHUS COPALLINA 'MORTON' TAXUS MEDIA 'EVERLOW' VIBURNUM PRUNIFOLIUM	S NEW JERSEY TEA KODIAK RED DIERVILLA DWARF FOTHERGILLA PEEWEE HYDRANGEA SLOWNOUND MUGO PINE PRAIRIE FLAME SUMAC EVERLOW YEW BLACKHAW VIBURNUM	########## 9999989999999999999999999999	
PERENVIALS / GROUNDCOVERS ALLIUM 'MILLENIUM' CAREX 'ICE DANCE' ECHINACEA 'PIXIE MEADOWBRITE' GEUM TRIFLORUM' PYCNANTHEMUM MUTICUM'	MILLENIUM WILD ONION ICE DANCE SEDGE PIXIE MEADOWBRITE CONEFLOWER PRAIRIE SMOKE BLUNT MOUNTAINMINT	### ##	
KUUBECKIA FULGIUA LITLE SUZY SESLERIA AUTUMNALIS SPOROBOLUS HETEROLEPSIS 'TARA' 'PURPLE DOME'	LITTLE SUZY BLACK-EYED SUSAN AUTUMN MOORE GRASS PRAIRIE DROPSEED TARA' PURPLE DOME ASTER	### # 2.2.2. 2	
CLIMBING VINES CLEMATIS VIRGINIANA	VIRGIN'S BOWER		

;

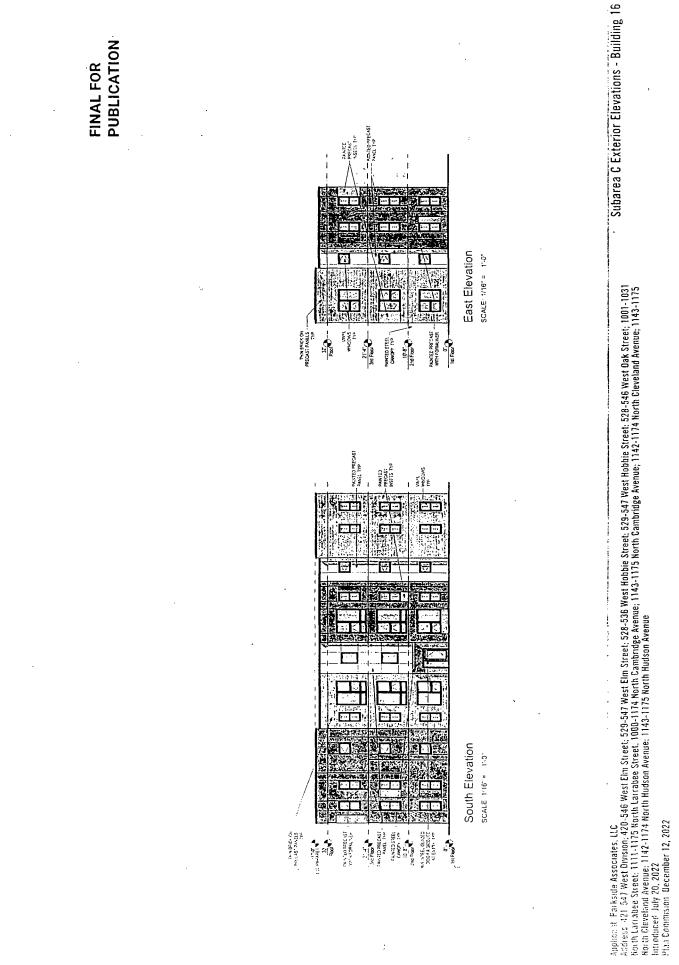
.


2

r

•

Applicant Packarde Associates, LLC
Address 421 543 West Division, 420 546 West Elm Street, 528-536 West Hobbie Street, 529-547 West Hobbie Street; 528-546 West Dak Street; 1001-1031
North Landber Street 1111-1125 North Larrabee Street, 1900-1174 North Cambridge Avenue, 1143-1175 North Cambridge Avenue, 1142-1174 North Cleveland Avenue, 1143-1175
North Cleveland Avenue, 1142-1174 North Hudson Avenue, 1143-1175 North Cambridge Avenue, 1142-1174 North Cleveland Avenue, 1143-1175
North Cleveland Avenue, 1142-1174 North Hudson Avenue, 1143-1175 North Cambridge Avenue, 1142-1174 North Cleveland Avenue, 1143-1175
North Cleveland Avenue, 1142-1174 North Hudson Avenue, 1143-1175
North Cleveland Avenue, 1142-1174 North Hudson Avenue, 1143-1175
North Commission Good Avenue, 1142-1174 North Hudson Avenue
North Cleveland Avenue, 1142-1174 North Hudson Avenue, 1143-1175
North Commission Good Avenue, 1142-1174 North Cleveland Avenue, 1143-1175
North Cleveland Avenue, 1142-1174 North Cleveland Avenue, 1143-1175
North Commission Good Avenue, 1142-1175
North Hudson Avenue, 1143-1175
North Commission Good Avenue, 1142-1175
North Commission Good Avenue, 1143-1175
North North Cleveland Avenue, 1143-1175
North Commission Good Avenue, 1142-1175
North Hudson Avenue, 1143-1175
North Commission Good Avenue, 1143-1175
North North Cleveland Avenue, 1143-1175
North Commission Good Avenue, 1143-1175
North Commission Good Avenue, 1142-1174
North Cleveland Avenue, 1143-1175
North Commission Good Avenue, 1143-1175
North North Cleveland Avenue, 1143-1175
North Cleveland Avenue
North Cleveland Avenue
North Cleveland







Application #21080 To: Clerk

DEPARTMENT OF PLANNING AND DEVELOPMENT CITY OF CHICAGO

MEMORANDUM

To: Alderman Tom Tunney Chairman, City Council Committee on Zoning

From: Maurice D. Cox

Chicago Plan Commission

Date: December 12, 2022

Re: Proposed Amendment to Residential Commercial Planned Development No. 1006 (421-547 West Division Street, et al.)

On December 12, 2022, the Chicago Plan Commission recommended approval of the proposed amendment to Residential Commercial Planned Development No. 1006 (RCPD No. 1006), submitted by Parkside Associates, LLC. The applicant proposes to amend the development boundary by removing a portion of land. The remaining amended RCPD No. 1006 boundary will be rezoned from RCPD No. 1006 to DX-3 (Downtown Mixed-Use District), and then back to RCPD No. 1006, as amended. The applicant will redefine the subareas of the planned development for phased development of the site. Block 1 (Sub-Area C) is proposed to contain 6 dwelling units in a 42'-tall walk-up building with 12 accessory parking spaces. Block 7 (Sub-Area D) will be subject to future site-plan approval for a building with a maximum of 82 dwelling units and a height of 100'. The overall Floor Area Ratio (FAR) of the site will be 2.5. A copy of the proposed ordinance, planned development statements, bulk table, and exhibits are attached. I would very much appreciate your assistance in having this introduced at the next possible City Council Committee on Zoning.

Also enclosed is a copy of the staff report to the Plan Commission which includes the Department of Planning and Development, Bureau of Zoning recommendation and a copy of the resolution. If you have any questions in this regard, please do not hesitate to contact Emily Thrun at 312-744-0756.

Cc: PD Master File (Original PD, copy of memo)