

City of Chicago



O2022-3915

Office of the City Clerk

Document Tracking Sheet

Meeting Date:

12/14/2022

Sponsor(s):

Misc. Transmittal

Type:

Ordinance

Title:

Zoning Reclassification Map No. 3-H at 1912 W Division St -

App No. 22051T1

Committee(s) Assignment:

Committee on Zoning, Landmarks and Building Standards

Final for Publication

ORDINANCE

BE IT ORDAINED BY THE CITY COUNCIL OF THE CITY OF CHICAGO:

SECTION 1. That the Chicago Zoning Ordinance be amended by changing all of the RT4 Residential Two-Flat, Townhouse & Multi-Unit District & B3-2 Community Shopping District symbols and indications as shown on Map. No. 3-H in the area bounded by:

A line 136 feet north of and parallel to West Division Street; a line 99 feet west of and parallel to North Wolcott Street; West Division Street; and a line 123.67 feet west of and parallel to North Wolcott Avenue.

to those of a B2-3 Neighborhood Mixed-Use District

SECTION 2. This ordinance shall be in force and effect from and after its passage and due publication.

Address of Property: 1912 West Division Street

Malto . Weating

Type 1 Narrative and Plans
Zoning Map Amendment
1912 Division LLC
1912 West Division Street
RT4 Residential Two-Flat, Townhouse & Multi-Unit District &
B3-2 Community Shopping District
to a B2-3 Neighborhood Mixed-Use District
Narrative & Plans

Due to an error in the boundary description included as part of the subject property's Type 1 zoning amendment to the B2-3 Neighborhood Mixed-Use District approved on April 27, 2022 ("Original Type 1 Zoning Amendment"), the applicant, 1912 Division LLC ("Applicant") has filed a Type 1 Zoning Amendment to correct this error ("Current Type 1 Zoning Amendment"). The Applicant's Original Type 1 Zoning Amendment failed to include the call "West Division Street", in the subject property's boundary description. The Applicant is filing the Current Type 1 Zoning Amendment solely in order to rectify this error, as the plans for Applicant's proposed development remain the same as approved as part of the Original Type 1 Zoning Ordinance.

Applicant plans to redevelop the subject property with a new four-story, mixed-use building containing retail space and a total of seven (7) dwelling units as more specifically described below.

The subject property, located within a RT4 Residential Two-Flat, Townhouse & Multi-Unit District & B3-2 Community Shopping District, consists of 3,280 sq. ft., and is vacant and unimproved. The Applicant is seeking to redevelop the subject property with a new four-story, mixed-use building containing a) retail space (1,149 sq. ft.) located within the first floor; b) an ADA accessible dwelling unit located within the rear of the first floor; and c) six (6) dwelling units located within the 2nd-4th floors (with 2 DU/floor). Due to the existing utility involvements located within the rear of the Subject Property, the Applicant is unable to provide on-site parking at the rear of the proposed mixed-use building.

The subject property is located within a Pedestrian Street and within 2,400 feet from the CTA Division Blue Line station located at North Milwaukee Avenue and West Division Street; thereby qualifies as a Transit Served Location ("TSL"). The Applicant is seeking to waive its required seven (7) parking spaces, in accordance with Section 17-10-0102(B)(1) of the Chicago Zoning Ordinance ("Zoning Ordinance").

To qualify for reduction of the above standard, Applicant's proposed development:

- a) Must be located in a transit-served location, which it is as set forth above.
- b) Must comply with the standards of Section 17-3-0500 pertaining to pedestrian streets and pedestrian retail streets, as shown on the accompanying Type 1 plan set, as the proposed building meets the design standards set forth in Section 17-3-0504.
- c) Must comply with the general goals set forth in the Transit Friendly Development Guide: Station Area Typology and any other station-specific plans, designs or guidelines adopted by the Chicago Plan Commission; the Transit Friendly Development Guide defines "transit friendly development" on page 2 as "Development which is oriented towards and integrated with adjacent transit. The development incorporates accessibility and

al for Palacation

ì

connectivity and is a multiuse mix of dense development that generates significant levels of transit riders." Applicant's proposed building will provide a residential dévelopment on a site, of which no improvement currently exists, and whose proposed residential units will be marketed to those individuals who seek to live within close proximity to public transit.

- d) Must actively promote public transit and alternatives to automobile ownership. In furtherance of alternate transportation, the Applicant shall provide seven (7) bike spaces within a secure bike storage room, for the use and enjoyment of its residents and guests.
- e) Must include enhancements to the pedestrian environment that are not otherwise required. Please note the additional tree as reflected in enclosed rending (southeast view).

In order to permit Applicant's proposed mixed-use building and waiver of seven (7) parking spaces, the Applicant secured approval of Original Type 1 Zoning Amendment on April 27, 2022.


In accordance with 17-13-0303(C) of the Chicago Zoning Ordinance, please refer to the specific details regarding Applicant's proposed development, which are unchanged from Applicant's Original Type 1 Zoning Amendment, approved on April 22, 2022 by Chicago City Council:

- a) Lot area: 3,280 sq. ft.
- b) Floor Area Ratio: 2.6
- c) Proposed Retail Space: 1,149 sq. ft.
- d) Minimum Lot Area: 940 sq. ft. per dwelling unit
- e) Parking: zero (seeking waiver per Section 17-10-0102-B (1))
- f) Property setbacks:
 - Front = 0'
 - Side: 0'
 - East: 3 ft.
 - West 0 ft.
 - Rear: 16 ft. (Applicant will seek Administrative Adjustment for rear setback relief upon approval of Type 1 Zoning Ordinance)g
- g) Height: 45 fcct

	Serting sections				
SHEET LIST	Participal Participal Personal				
HS	He Der	OMORO	To the man the state of it is been children to the state of the state	Darent Tarket Lands of the Control Lands of the Con	A second Colors A seco

1912 W Division

1912 W DIVISION STREET CHICAGO, IL 60622



ISSUED FOR ZONING REVIEW, AUGUST 16, 2022

JWNER LK ENTERPRISES TOO W. CORTUMD STREET SUITE 20: A0622

PROJECT DESCRIPTION

The construction of the attention assets asset as a structure in the standard and a structure in the standard as a structure in the st

LOCATION MAP

ARCHITECT FITGERALD 200 W. ADAWS ST. SUITE 21

APPLICABLE CODES

THE COMMENT OF THE CODES

OUC SCOPE OF WORK
MEDDED AN CONTINCED A LEGAL OUR RESERVANCED CONTINUENTS AND CONTINUENTS AND

ACCESSIBILITY COMPLIANCE STATEMENT

UTILITY LOCATIONS

Application and the state of the state

Managed and a control of the control





GENERAL NOTES

THE CONTROL OF THE STATE OF THE TRACK CHARLES TO THE CONTROL OF THE TRACK CHARLES TH

The control of the co

The control of the co THE STATE OF THE S

The cold is consistent and in the cold in

PROSECTIVE AND AND PROSECTION AS PROSECTION WITHIN THE PROSECTION STATE PRODUCTION AND PROFESSIONS OF AN ASSESSION OF THE PROSECTION OF TH ing a Statement of the second second

A LECTION OF OUR PROBERT THE CONTROL PROPERTY OF CONTROL OF THE CO

LIST OF ABBREVIATIONS

EGEND		\\\\\\\\\\\\\\\\\\\\\\\\\\\\\\\\\\\\\\	7	11111		7777	1		Trans.			2			\$						į
MATERIAL LEGEND		11. July 000 1	1							- Del	7777				11.03 mail (5.1.2.)					- C	
NS	10 - 12 - 13	J (m 5. 146)	********	*******	17.50 1.50	U. Crusação	43 18 18 4, 4 3 18, 11.51	light rive	STEPHENT SIN	MARSHAN City work	7 4	TOWNS THE PERSON NAMED IN	NOT BE CONTRACT F	1,000,1	150.441	401 10 804.0	DACCHILL.	Silvasil 111 MON	44.45 16 34.45	******	
	ı																				
BREVIATIONS		;		;	ž,	C 54 54 54 30 4 144.01	į	5	N 3C	š	š	ŧ	'2	9	ă,	÷	8	5	5	ž	

C4 DIAGRAM - LEVEL 1

❖ SYMBOL LEGEND DRIVE COMME Tomanos ()

Inches 18 Comments of the control of

PART TOWAYG TDON IND STEDON KONIONA MOCHANIER ROCK HURELS 2000 210. POLYTONI GENGS STHOIG TAG 9 (441 × #QQ4 Caster Strat ⊡-| ⊴ · ...

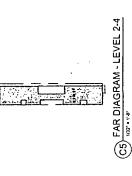
				BUL	DING AR	BUILDING AREA SUMMARY	MARY					
		Pres 4:00			And the second section in the	1777				Per print the pass and in the		
į	į	STREET AND PARTY		_		1	ļ	j	*****	1	3	
101141	1	112	1			-	Ł	Ĺ	٠	١		1
11111	1	14.		П	Ĺ	1		-		1		
0,111.0	7.71	441	1.01		ı		,	-	ļ	٤	2	
41.41	1		11,241	-	,	,	,		[١,	1
è			Ė	2	1.1	,					;;	٤
1	1	A No	2	11211	41	7(1)	-1 (1)	3.0	2	-	1	
			1			E I						
			Ś	DIVERTING OINE COUNT	3							
3	1	*******		1	1	Section ! Bearing Statem Par	Pr. 1 become	100.000	1	r		
41111				-	-		П	•		1		
2 5		-		•	-	-	•			1.0.1		
17.10		-			1		-			2		
	-	-			-	-						
1		-	-	-	-	-	-					
FLOOI	FLOOR AREA RATIO	RATIO										
1111	11.5	111 La Late 100 100 100 100 100 100 100 100 100 10										
COSTACL INTERN	14											
400												
100	1	,,,										
200	==	23			٠.,							
5	ž	20.0										
10113		2										
TER LIBRING	1	Hanti Hanti										

FitzGerald

1912 W Div.sion 1912 W Division STREET CHICAGO, IL 60627

21045

PLK CNTERPRISES Commissions



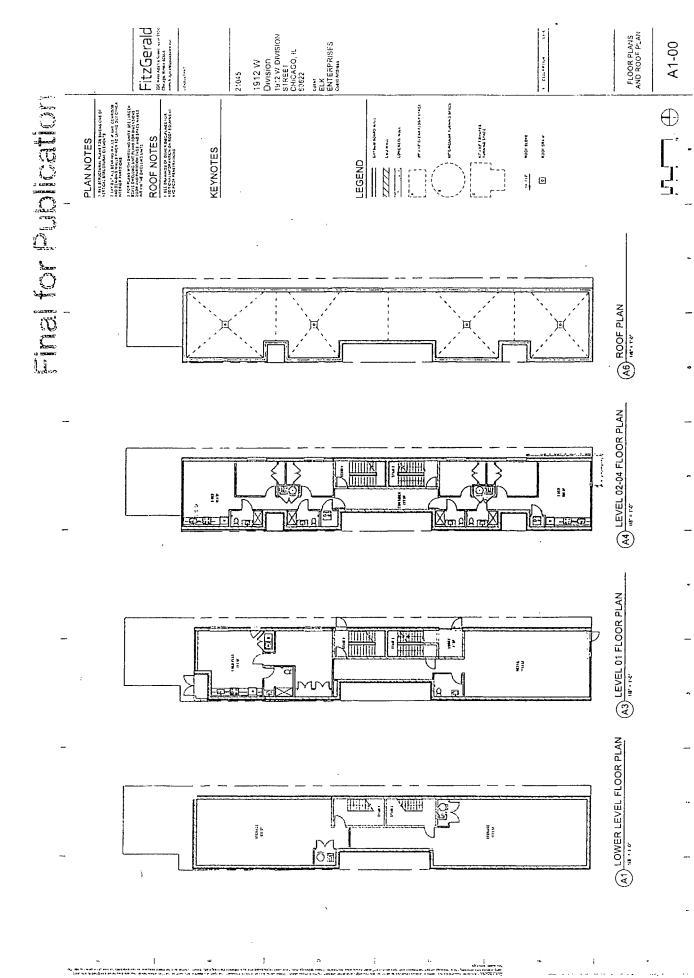
	CODE MATRIX - CHICAGO			i
001,0071)0	4Omet 0	d POPPER I	Part (L'A)	l
Asto contrasant				ľ
(Davie 1974)		10		l
At the median star	CENTRACK THE PUBLICATION	COMMENCED AND IN BICKWICK		
Amband ber bac tamarand prijot.				U
15 miben Dr. 3 110 va 1 nCestes				1
2000 000				L
1107107111	P(0, 11 to 10 11 11 11 11 11 11 11 11 11 11 11 11			
01 4=10	1. Carlo 1. M. V.	11(1)		H
(brane of ping 1, paners				
THE PARTY OF	1 - 1 - 1 - 1 - 1 - 1 - 1 - 1 - 1 - 1 -			÷
1,000	91 m2m 9 rel 1 4 e.d. 10 Falan	a rather sweet, 3 o tall.	_	5_
4) sa				ı,
	2.4	11-1		F,
See Light Same		3		ı
Co Ting Company	****	1		ŀ
1				ı
Contraction of the Contraction In the				
11,000		136.7 (74.7) 136.7		ì

2017-1-12

GENERAL NOTES.
ABBREVIATIONS.
LEGENDS, BUILDING
SUMMARY AND
CODE MATRIX

G0-00

FitzGerald 1912 W Division 1912 W DIVISION STREET CHICAGO R 60622 A0-00 ELK ENTERPRISES Control SITE PLAN #21.0×733 0 21045 Final for Publication SITE NOTES He since the transmitter of the since the si KEYNOTES LEGEND ⊕⊗**○**⊡ freing Comunication (Sport of 10 spens A4 SITE PLAN



FitzGerald Amenican control of the	A2-00
ELEVATION NOTES Control of the cont	<u>[</u>]
SOUTH ELEVATION (c) SOUTH ELEVATION (d) EAST ELEVATION (A) MORTH ELEVATION (A) EAST ELEVATION (A) EAST ELEVATION	