

City of Chicago

Office of the City Clerk Document Tracking Sheet



SO2022-2755

١

Meeting Date:

Sponsor(s):

Type:

Title:

Committee(s) Assignment:

9/21/2022

Misc. Transmittal

Ordinance

Zoning Reclassification Map No. 4-G at 1600 S Laflin St -App No. 21141T1 Committee on Zoning, Landmarks and Building Standards

FINAL FOR PUBLICATION

ORDINANCE

BE IT ORDAINED BY THE CITY COUNCIL OF THE CITY OF CHICAGO: SECTION 1. Title 17 of the Municipal Code of Chicago, the Chicago Zoning Ordinance is hereby amended by changing all of the M1-2 and M1-3 Limited Manufacturing/ Business Park District symbols as shown on Map No. 4-G in the area bounded by:

West 16th Street; South Laflin Street; The alley next South of and parallel to West 16th Street; The alley next East of and parallel to South Ashland Avenue; A line 77 feet North of and parallel to West 17th Street; A line 103.06 feet Northwesterly from a point 109.32 feet East of and parallel to South Ashland Avenue along the previous said line to a point 96 feet South and parallel to West 16th Street and 65.45 feet East of and parallel to South Ashland Avenue; And a line 65.45 feet East of and parallel to South Ashland Avenue,

To those of a B2-5 Neighborhood Mixed-Use District

SECTION 2. This Ordinance takes effect after its passage and due publication.

Common address of property: 1600 South Laflin Street, Chicago

FINAL FOR FUBLICATION

SUBSTITUTE NARRATIVE AND PLANS FOR TYPE 1 ZONING AMENDMENT FROM M1-2 AND M1-3 TO B2-5 AT PILSEN FOUNDRY LOFTS 1600 S LAFLIN AVENUE/1501 W 16TH STREET CHICAGO, IL 60608-2123

a.) PROPOSED LAND USE

THE PILSEN FOUNDRY LOFTS PROJECT CONSISTS OF THE ALTERATION AND CONVERSION OF THE HISTORIC 1902 OTIS ELEVATOR FOUNDRY INTO 84 RENTAL DWELLING UNITS WITH 19 OPEN AND 23 GARAGE PARKING SPACES AND 1 LOADING BERTH

b.) PROJECT'S FLOOR AREA RATIO

WITH A LOT AREA OF 61,810 SQFT AND A PROPOSED FLOOR AREA 161,000 SQFT THE PROJECT FAR WILL BE 2.60

c.) PROJECT'S DENSITY (LOT AREA PER DWELLING UNIT)

WITH A LOT AREA OF 61,810 SQFT AND 84 UNITS THE MINIMUM LOT AREA PER DWELLING UNIT WILL BE 736 SQFT

d.) OFF-STREET PARKING

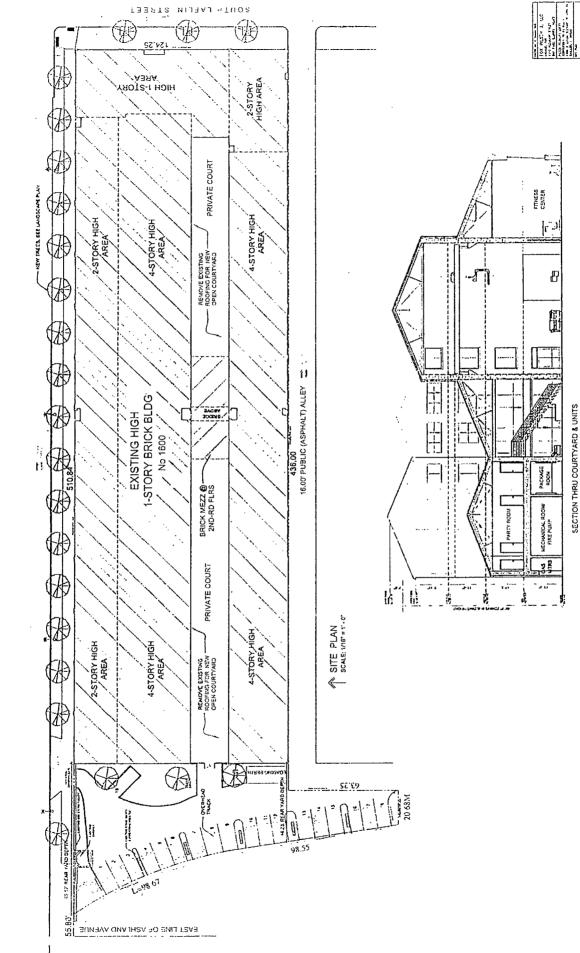
19 OPEN AND 23 GARAGED (TOTAL 42) OFF-STREET PARKING SPACES

e.) SETBACKS

THERE ARE 0.0FT FRONT AND SIDEYARD SETBACKS. THE NORTHERN REARYARD SETBACK (ALONG 16TH STREET) IS 89.52 FT AND THE SOUTHERN REAR YARD SETBACK (AN EXTENSION OF THE PUBLIC ALLEY) IS 46.23 FT.

f.) BUILDING HEIGHT

THE EXISTING BUILDING HEIGHT IS 46.85 FT



A0.1

Maver Jeffers Gillespic Architect

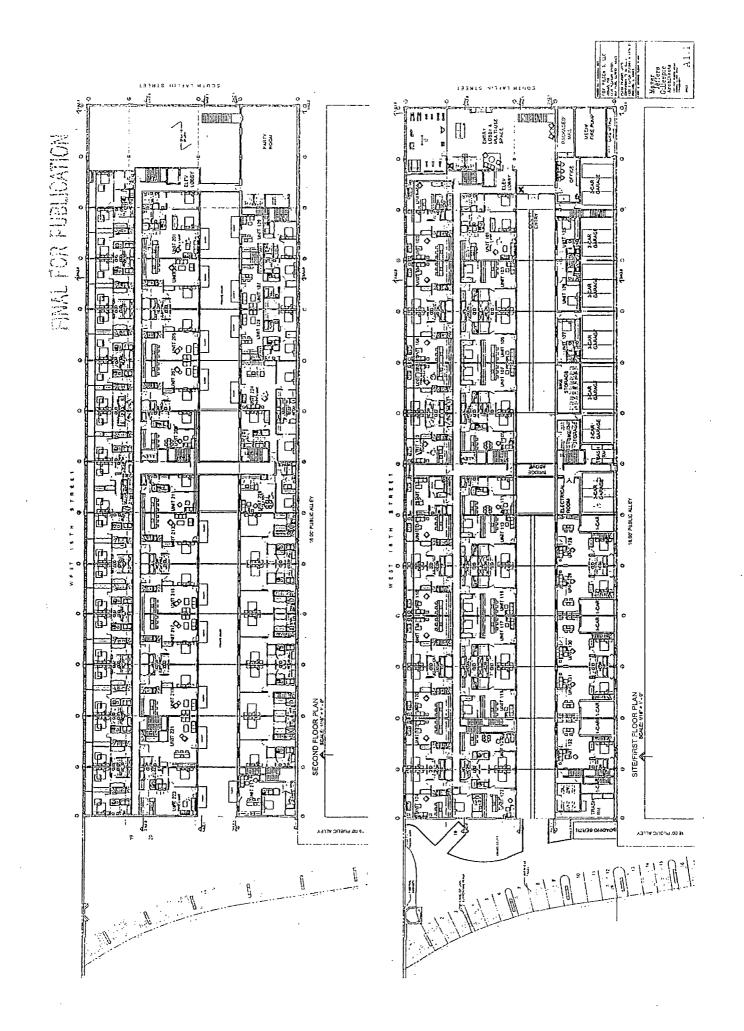
₿

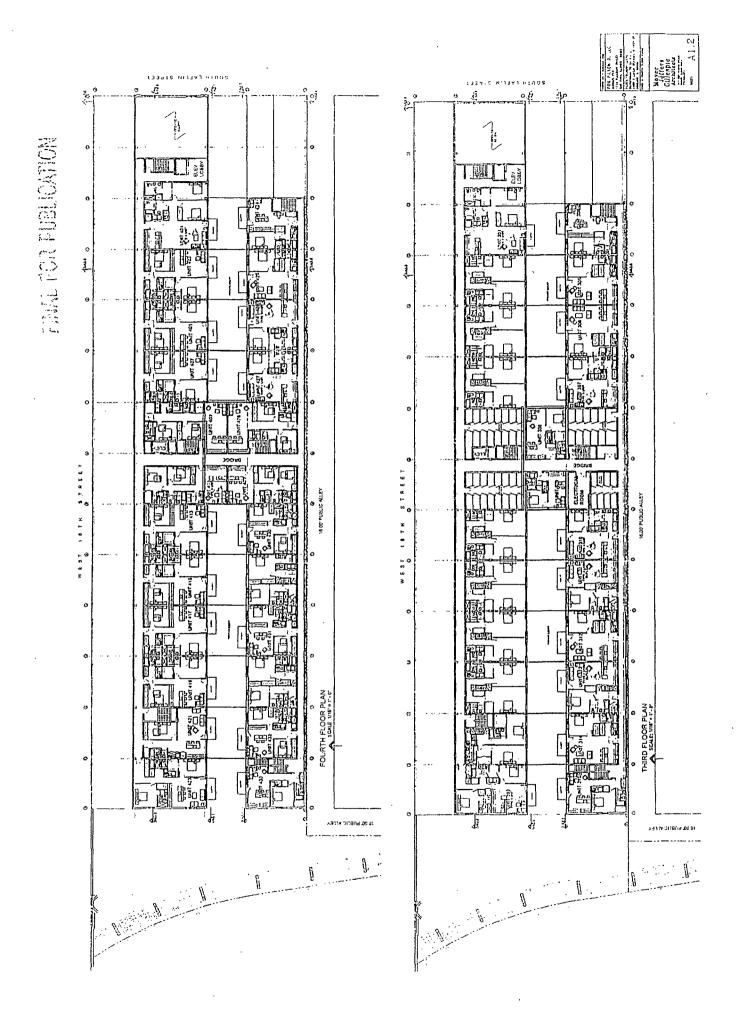
SECTION THRU COURTYARD & UNITS

ſ,

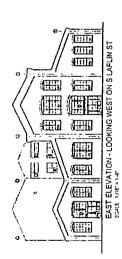
FINAL FOR FUBLICATION

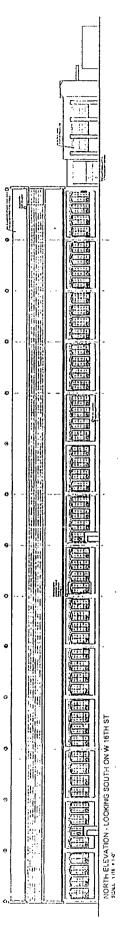
.,.






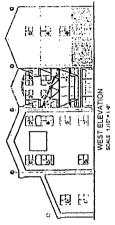
FINL FOR FUELIORION







SOUTH ELEVATION - LOOKING NORTH FROM ALLEY



Part of the second seco

A2.1

Myer Jeffers Gillespie Arshidet

FINAL FOR FUELICATION

0	1.		<u>(</u> 7	
o			() - 高	-1
		<u> </u>		E,
			:1!: :	fi)
0 -			Īč,	Ē.
			副	911) 14 1
0-		Ta	11.	
~			E.	i le
0	11			ŦĴ.
	L H		阳	
o	-97	1-		1.1
	125		P	19
0				
		,		12
			-	14
8	<u>}</u>			rii F
	[] }			н) (
۰.0	-			
		ן) וי ער		
	ĮŲ	ļ0	ĘŲ?	Hų
0		H.		1 3
			ĥĒ	1. 1
•	193 - 193		민원의	1 6,
		6	14	
	FQ.			
	ų.			38
	ĥ		ųĐ	
٥				
	- 1 A.	3		P
0-				· · · · · · · · · · · · ·
*		. .		-
	Į,		尳	
0	년.	· ·	<u>. </u>	. [

.

1/A2.1 NORTH COURTYARD ELEVATION/SECTION

c	
0.	
۰.0	
0	
	[] LARY NETF 등 같~! [
c	
۰.0	
0	
۰.	
0.	
0	
0	
c	
0	
	, i

2//2.1 SOUTH COURTYARD ELEVATION/SECTION