

City of Chicago



SO2022-3366

Office of the City Clerk

Document Tracking Sheet

Meeting Date:

10/26/2022

Sponsor(s):

Misc. Transmittal

Type:

Ordinance

Title:

Zoning Reclassification Map No. 2-G at 1012-1024 W

Jackson Blvd/1015-1027 W Adams St - App No. 21176

Committee(s) Assignment:

Committee on Zoning, Landmarks and Building Standards

ORDINANCE

BE IT ORDAINED BY THE CITY COUNCIL OF THE CITY OF CHICAGO:

SECTION 1. Title 17 of the Municipal Code of Chicago, the Chicago Zoning Ordinance, is hereby amended by changing all of the DS-3 Downtown Service District symbols and indications as shown on Map No. 2-G in the area bounded by:

West Adams Street; a line 149.47 feet west of South Morgan Street; West Quincy Street; a line 120 feet west of South Morgan Street; West Jackson Boulevard; a line 256.32 feet west of South Morgan Street; West Quincy Street; and a line 293.59 feet west of South Morgan Street

to those of a DX-5 Downtown Mixed-Use District which is hereby established in the area described above.

SECTION 2. Title 17 of the Municipal Code of Chicago, the Chicago Zoning Ordinance, is hereby amended by changing all the current DX-5 Downtown Mixed-Use District symbols and indications as shown on Map No. 2-G in the area bounded by:

West Adams Street; a line 149.47 feet west of South Morgan Street; West Quincy Street; a line 120 feet west of South Morgan Street; West Jackson Boulevard; a line 256.32 feet west of South Morgan Street; and a line 293.59 feet west of South Morgan Street

to those of a Residential Business Planned Development which is hereby established in the area described above.

SECTION 3. This Ordinance shall be in force and effect from and after its passage and due publication.

Property Address:

1012-24 West Jackson Boulevard/1015-27 West Adams Street

RESIDENTIAL BUSINESS PLANNED DEVELOPMENT STATEMENTS

- 1. The area defineated herein as Residential Business Planned Development Number _____, ("Planned Development") consists of approximately 53,168 square feet of property which is depicted on the attached Planned Development Boundary, Property Line and Sub-Area Map ("Property") and is owned or controlled by the Applicant, 1016 W Jackson LLC.
- 2. The requirements, obligations and conditions contained within this Planned Development shall be binding upon the Applicant, its successors and assigns and, if different than the Applicant, the legal title holders and any ground lessors. All rights granted hereunder to the Applicant shall inure to the benefit of the Applicant's successors and assigns and, if different than the Applicant, the legal titleholder and any ground lessors. Furthermore, pursuant to the requirements of Section 17-8-0400 of the Chicago Zoning Ordinance, the Property, at the time of application for amendments, modifications or changes (administrative, legislative or otherwise) to this Planned Development are made, shall be under single ownership or designated control. Single designated control is defined in Section 17-8-0400 of the Zoning Ordinance.
- 3. All applicable official reviews, approvals or permits are required to be obtained by the Applicant or its successors, assignees or grantees. Any dedication or vacation of streets or alleys or grants of easements or any adjustment of the right-of-way shall require a separate submittal to the Department of Transportation on behalf of the Applicant or its successors, assigns or grantees.

Any requests for grants of privilege, or any items encroaching on the public way, shall be in compliance with the Planned Development.

Ingress or egress shall be pursuant to the Planned Development and may be subject to the review and approval of the Departments of Planning and Development and Transportation. Closure of all or any public street or alley during demolition or construction shall be subject to the review and approval of the Department of Transportation.

Pursuant to a negotiated and executed Perimeter Restoration Agreement ("Agreement") by and between the Department of Transportation's Division of Infrastructure Management and the Applicant, the Applicant shall provide improvements and restoration of all public way adjacent to the property, which may include, but not be limited to, the following as shall be reviewed and determined by the Department of Transportation's Division of Infrastructure Management:

- Full width of streets
- Full width of alleys
- Curb and gutter
- Pavement markings
- Sidewalks
- ADA crosswalk ramps
- Parkway & landscaping

Applicant: 1016 W Jackson LLC

Address: 1012-24 West Jackson Boulevard/1015-27 West Adams Street

The Perimeter Restoration Agreement must be executed prior to any Department of Transportation and Planned Development Part II review permitting. The Agreement shall reflect that all work must comply with current Rules and Regulations and must be designed and constructed in accordance with the Department of Transportation's Construction Standards for work in the Public Way and in compliance with the Municipal Code of Chicago Chapter 10-20. Design of said improvements should follow the Department of Transportation's Rules and Regulations for Construction in the Public Way as well as The Street and Site Plan Design Guidelines. Any variation in scope or design of public way improvements and restoration must be approved by the Department of Transportation.

- 4. This Plan of Development consists of eighteen (18) Statements: a Bulk Regulations Table; an Existing Zoning Map; an Existing Land-Use Map; a Planned Development Boundary, Property Line and Sub-Area Map; an overall Site Plan; Ground Floor Plan; Sub-Area A Floor Plans and Roof Plans; and Building Elevations, all submitted herein. In any instance where a provision of this Planned Development conflicts with the Chicago Building Code, the Building Code shall control. This Planned Development conforms to the intent and purpose of the Zoning Ordinance, and all requirements thereto, and satisfies the established criteria for approval as a Planned Development. In case of a conflict between the terms of this Planned Development Ordinance and the Zoning Ordinance, this Planned Development Ordinance shall control.
- 5. The following uses are permitted in the area delineated herein as a Residential Business Planned Development:

Sub-Area A and Sub-Area B: Cultural Exhibits and Libraries; Animal Services (except kenneling); Artist Work or Sales Space; Business Equipment Sales and Service; Business Support Services (except as more specifically regulated); Communication Service Establishments; Eating and Drinking Establishments (all and including at-grade and above-grade outdoor patio and liquor sales); Indoor Special Event including incidental liquor sales; Financial Services (excluding payday loan stores, pawn shops and drive-thru facilities); Food and Beverage Retail Sales (including incidental liquor sales); Hotel/Motel; Medical Service; Office; Personal Service; Repair or Laundry Service, Consumer; Retail Sales; Participant Sports and Recreation (subject to Site Plan approval); Artisan Manufacturing, Production and Industrial Services; Co-located Wireless Communications Facilities; Residential units; accessory parking and accessory uses.

- 6. On-Premise signs and temporary signs, such as construction and marketing signs, shall be permitted within the Planned Development, subject to the review and approval of the Department of Planning and Development. Off-Premise signs are prohibited within the boundary of the Planned Development.
- 7. For purposes of height measurement, the definitions in the Zoning Ordinance shall apply. The height of any building shall also be subject to height limitations, if any, established by the Federal Aviation Administration.
- 8. The Applicant acknowledges that the project has received a bonus FAR on the Subarea A portion of the property only in the amount of 3.1, pursuant to Sec. 17-4-1000 of the Zoning Ordinance. With this bonus FAR, the total overall FAR for the Planned Development is 8.1. In exchange for the bonus FAR, the Applicant is required to make a corresponding payment, pursuant to Sections 17-4-1003-

Applicant: 1016 W Jackson LLC

Address: 1012-24 West Jackson Boulevard/1015-27 West Adams Street

B & C, prior to the issuance of the first building permit for any building in the Planned Development; provided, however, if the Planned Development is constructed in phases, the bonus payment may be paid on a pro rata basis as the first building permit for each subsequent new building or phase of construction. The bonus payment will be recalculated at the time of payment (including partial payments for phased developments) and may be adjusted based on changes in median land values in accordance with Section 17-4-1003-C.3

The bonus payment will be split between three separate funds, as follows: 80% to the Neighborhoods Opportunity Fund, 10% to the Citywide Adopt-a-Landmark Fund and 10% to the Local Impact Fund. In lieu of paying the City directly, the Department may: (a) direct developers to deposit a portion of the funds with a sister agency to finance specific local improvement projects; (b) direct developers to deposit a portion of the funds with a landmark property owner to finance specific landmark restoration projects; or, (c) approve proposals for in-kind improvements to satisfy the Local Impact portion of the payment.

9. The Applicant acknowledges and agrees that the rezoning of the Property from the DS-3 Downtown Service District to the DX-5 Downtown Mixed-Use District and then to this Residential Business Planned Development ("PD") Number ____ is an "entitlement" that triggers the requirements of Section 2-44-085 of the Municipal Code of Chicago (the "ARO"). The PD is located in a "downtown district" within the meaning of the ARO and permits the construction of 370 dwelling units in Subarea A and 50 dwelling units in Subarea B. The Applicant intends to construct a 370-unit rental building in Subarea A (the "Project"). This statement addresses ARO compliance for the Project. Compliance with the ARO for Subarea B will be determined in the future if a residential development project is proposed.

Developers of rental projects in downtown districts with 30 or more units must provide between 10 percent and 20 percent of the units in the residential development as affordable units, depending on the average depth of affordability provided, as described in subsection (F)(2) of the ARO. Regardless of the applicable percentage of affordable units in the rental project, developers must construct at least 25 percent of the affordable units on-site and another 25 percent on-site or off-site (collectively, the "Required Units"), and may satisfy the balance of their affordable housing obligation through: (a) the establishment of additional on-site or off-site affordable units; (b) payment of a fee in lieu of the establishment of on-site or off-site affordable units; or (c) any combination thereof. All on-site affordable units must be accessible dwelling units, as required under subsection (W)(10) of the ARO, and developers must give preference in leasing accessible units to people with disabilities, as specified in the ARO rules. All off-site affordable units must have at least two bedrooms and must be located in a downtown district, inclusionary housing area, or community preservation area. Whether on-site or off-site, developers must give preference in leasing affordable units of two bedrooms or more to multi-person households, as specified in the ARO rules. If a residential project is located in a transit-served location, off-site units must be located in a substantially comparable transit-served location.

The Applicant for Subarea A has elected the 20 percent option as set forth in the chart in subsection (F)(2) of the ARO. As a result, the Applicant's affordable housing obligation for Subarea A is 74 affordable units (20% of 370) and half of those affordable units are Required Units. The Applicant of Subarea A has agreed to satisfy its affordable housing obligation by providing all 74 affordable

Applicant: 1016 W Jackson LLC

Address: 1012-24 West Jackson Boulevard/1015-27 West Adams Street

units in the rental building in Subarca A, as set forth in the Affordable Housing Profile (AHP) attached hereto. The Applicant agrees that the affordable rental units must be affordable to households with a range of incomes averaging 60 percent of the Chicago Primary Metropolitan Statistical Area Median Income (AMI), as updated annually, provided that (x) the maximum income level for any affordable unit may not exceed 80 percent of the AMI, (y) at least one-third (or 25 units) must be affordable to households at or below 50 percent of the AMI, of which one-sixth (or 4 of the 25 units) must be affordable to households at or below 40 percent of the AMI, and (z) all income levels must be multiples of 10 percent of the AMI.

If the Applicant requests any material change to its method of compliance with the ARO, such as locating affordable units off-site instead of on-site or changing the target affordability level after the passage of this PD, DOH may adjust the AHP as requested, in accordance with the ARO, without amending the PD, provided however, the Applicant must update and resubmit the revised AHP to DOH for review and approval and, at DOH's request, provide an informational presentation to Plan Commission on such change. Prior to the issuance of any building permits for any residential building in the PD, including, without limitation, excavation or foundation permits, the Applicant must execute and record an Inclusionary Housing Agreement ("IHA") in accordance with subsection (N) of the ARO. The terms of the IHA and any amendments thereto are incorporated herein by this reference. The Applicant acknowledges and agrees that the IHA will be recorded against Subarea A of the PD, and will constitute a lien against such property. The Commissioner of DOH may enforce remedies for any breach of this Statement 9, including any breach of any IHA, and enter into settlement agreements with respect to any such breach, subject to the approval of the Corporation Counsel, without amending the PD.

This statement does not include all ARO requirements and options. It is intended to provide an overview of the application of the ARO to this PD. In the event of any conflict between this statement and the terms and conditions of the ARO, the ARO shall govern.

- 10. Upon review and determination, "Part II Review", pursuant to Section 17-13-0610 of the Zoning Ordinance, a Part II Review Fee shall be assessed by the Department of Planning and Development ("DPD"). The fee, as determined by staff at the time, is final and binding on the Applicant and must be paid to the Department of Revenue prior to the issuance of any Part II approval.
- 11. The Site and Landscape Plans shall be in substantial conformance with the Landscape Ordinance and any other corresponding regulations and guidelines, including Section 17-13-0800. Final landscape plan review and approval will be by the DPD. Any interim reviews associated with site plan review or Part II reviews, are conditional until final Part II approval.
- 12. The Applicant shall comply with Rules and Regulations for the Maintenance of Stockpiles promulgated by the Commissioners of the Departments of Streets and Sanitation, Fleet and Facility Management and Buildings, under Section 13-32-085, or any other provision of the Municipal Code of Chicago.
- 13. The terms and conditions of development under this Planned Development ordinance may be modified administratively, pursuant to section 17-13-0611-A of the Zoning Ordinance, by the Zoning

Applicant: 1016 W Jackson LLC

Address: 1012-24 West Jackson Boulevard/1015-27 West Adams Street

Administrator upon the application for such a modification by the Applicant, its successors and assigns and, if different than the Applicant, the legal title holders and any ground lessors.

- 14. The Applicant acknowledges that it is in the public interest to design, construct and maintain the project in a manner which promotes, enables and maximizes universal access throughout the Property. Plans for all buildings and improvements on the Property shall be reviewed and approved by the Mayor's Office for People with Disabilities to ensure compliance with all applicable laws and regulations related to access for persons with disabilities and to promote the highest standard of accessibility.
- 15. The Applicant acknowledges that it is in the public interest to design, construct, renovate and maintain all buildings in a manner that provides healthier indoor environments, reduces operating costs and conserves energy and natural resources. For any new construction, the Applicant shall obtain the number of points necessary to meet the requirements of the Chicago Sustainable Development Policy, in effect at the time the Part II review process is initiated for each improvement that is subject to the aforementioned Policy and must provide documentation verifying compliance.
- 16. The Applicant acknowledges that it is the policy of the City to maximize opportunities for Minority and Women-owned Business Enterprises ("M/WBEs") and city residents to compete for contracts and jobs on construction projects approved through the planned development process. As there are existing improvements within Sub-Area B of the PD which have been previously constructed, the obligations contained within this Statement only shall apply to the improvements in Sub-Area A of the PD. To assist the city in promoting and tracking such M/WBE and city resident participation, an applicant for planned development approval shall provide information at three points in the city approval process. First, the applicant must submit to DPD, as part of its application for planned development approval, an M/WBE Participation Proposal. The M/WBE Participation Proposal must identify the applicant's goals for participation of certified M/WBE firms in the design, engineering and construction of the project, and of city residents in the construction work. The city encourages goals of 26% MBE and 6% WBE participation (measured against the total construction budget for the project or any phase thereof), and (ii) 50% city resident hiring (measured against the total construction work hours for the Sub-Area A improvements or any phase thereof). The M/WBE Participation Proposal must include a description of the Applicant's proposed outreach plan designed to inform M/WBEs and city residents of job and contracting opportunities. Second, at the time of the Applicant's submission for Part II permit review for the Sub-Area A improvements or any phase thereof, the Applicant must submit to DPD (a) updates (if any) to the Applicant's preliminary outreach plan, (b) a description of the Applicant's outreach efforts and evidence of such outreach, including, without limitation, copies of certified letters to M/WBE contractor associations and the ward office of the alderman in which the project is located and receipts thereof; (c) responses to the Applicant's outreach efforts, and (d) updates (if any) to the applicant's M/WBE and city resident participation goals. Third, prior to issuance of a Certificate of Occupancy for the Sub-Area A improvements or any phase thereof, the Applicant must provide DPD with the actual level of M/WBE and city resident participation in the project or any phase thereof, and evidence of such participation. In addition to the forgoing, DPD may request such additional information as the department determines may be necessary or useful in evaluating the extent to which M/WBEs and city residents are informed of and utilized in planned development projects. All such information will be provided in a form acceptable to the Zoning Administrator. DPD will report the data it collects regarding

Applicant: 1016 W Jackson LLC

Address: 1012-24 West Jackson Boulevard/1015-27 West Adams Street

projected and actual employment of M/WBEs and city residents in planned development projects twice yearly to the Chicago Plan Commission and annually to the Chicago City Council and the Mayor.

17. Prior to the Part II Approval (Section 17-13-0610 of the Chicago Zoning Ordinance) in Sub-Area B, the Applicant shall submit a site plan, landscape plan and building elevations for Sub-Area B for review and approval by the DPD. Review and approval by DPD is intended to assure that specific development components substantially conform with this PD and to assist the City in monitoring ongoing development. Sub-Area Site Plan Approval Submittals (Section 17-13-0800) need only include that portion of the Property for which approval is being sought by the Applicant. If the Applicant is seeking approval for a portion of the Property that represents less than an entire Sub-Area, the Applicant shall also include a site plan for that area of the Property which is bounded on all sides by either public Rights-of-Way or the boundary of the nearest Sub-Area. The site plan provided shall include all dimensioned and planned street Rights-of-Way.

No Part II Approval for any portion of the Property shall be granted until Site Plan approval has been granted. Following approval by DPD, the approved Sub-Area Site Plan Approval Submittals, supporting data and materials shall be made part of the main file and shall be deemed to be an integral part of the PD.

After approval of the Sub-Area Site Plan, changes or modifications may be made pursuant to the provisions of Statement 13. In the event of any inconsistency between approved plans and the terms of the PD, the terms of the PD shall govern. Any Sub-Area Site Plan Approval Submittals shall, at a minimum, provide the following information:

- fully-dimensioned site plan (including a footprint of the proposed improvements);
- fully-dimensioned building elevations;
- fully-dimensioned landscape plan(s); and,
- statistical information applicable to the subject Sub-Area, including floor area, the applicable floor area ratio, uses to be established, building heights and setbacks.

Sub-Area B Site Plan Approval Submittals shall include all other information necessary to illustrate substantial conformance to the PD.

18. This Planned Development shall be governed by Section 17-13-0612 of the Zoning Ordinance. Should this Planned Development ordinance lapse, the Commissioner of the Department of Planning and Development shall initiate a Zoning Map Amendment to rezone the property to a DX-5 Downtown Mixed-Use District.

Applicant: 1016 W Jackson LLC

Address: 1012-24 West Jackson Boulevard/1015-27 West Adams Street

RESIDENTIAL BUSINESS PLANNED DEVELOPMENT PLAN OF DEVELOPMENT BULK REGULATIONS AND DATA TABLE

NET SITE AREA: Sub-Area A: Sub-Area B:	53,168.00 25,855.00 27,313.00	sq. ft.
AREA REMAINING IN THE PUBLIC RIGHT-OF-WAY: Sub-Area A: Sub-Area B:	11,780.37 5,727.33 6,053.04	sq. ft.
GROSS SITE AREA: Sub Area A: Sub Area B:	64,948.37 31,582.33 33,366.04	sq. ft.
MAXIMUM FLOOR AREA RATIO: Sub-Area A: (Base FAR = 5.0 + transfer of surplus Base FAR from Su Sub-Area B: (Existing Base FAR = 1.36 + Bonus FAR available for factorise for the surplus Base FAR = 1.36 + Bonus FAR available for factorise factorise for factorise for factorise for factorise for factorise factorise for factorise fac		8.10 11.95 4.46
MAXIMUM NUMBER OF DWELLING UNITS: (these unit counts are based upon a required 40% mix of efficiency units) Sub-Area A: Sub-Area B:		420 370 50
MAXIMUM HOTEL KEY COUNT: (For each hotel key added to the project, the dwelling unit count will be re in a 1 to 1 ratio) Subarca A: Subarca B:	educed accordingly	350 250 100
MAXIMUM BUILDING HEIGHT: Sub-Area A: Sub-Area B:		95 feet 50 feet
MINIMUM NUMBER OF ACCESSORY OFF-STREET PARKING: Sub-Area A: Sub-Area B:		125 0
MINIMUM NUMBER OF OFF-STREET LOADING BERTHS: Sub-Area A: Sub-Area B:		2 0
MINIMUM NUMBER OF BICYCLE PARKING SPACES: Sub-Area A: Sub-Area B:		350 0
MINIMUM SETBACKS FROM PROPERTY LINE:	In accordance with the Site	Plan

Applicant:

1016 W Jackson LLC

Address:

1012-24 West Jackson Boulevard/1015-27 West Adams Street

	FINAL
ARO Affo	rdable Housing Profile Form (AHP) ts_that, are_subject_to_the_ARO_More information is online at
Submit this form for project	ts that are subject to the ARO. More information is online at
10th Floor, Chicago, IL 60602	e returned to the Department of Housing (DOH), 121 N LaSalle Street, E-mail: ARO@cityofchicago.org
Date: 12-14-22 DEVELOPMENT INFORMATION Development Name: 1016 W Development Address: 1012-24 Zoning Application Number, if a	ON . Jackson 4 W. Jackson Blvd./1015-27 W. Adams St.
REQUIRED ATTACHMENTS	the AHP will not be reviewed until all required docs are received
✓ ARO Web Form comp	oleted and attached - or submitted online on
eliminary 🗸 ARO "Affordable Unit	Details and Square Footage" worksheet completed and attached (Excel)
eliminary 🛛 If ARO units proposed	l, Dimensioned Floor Plans with affordable units highlighted are attached (pdf
☐ If ARO units proposed	are off-site, required attachments are included (see next page)
☐ If ARO units are CHA	Authorized Agency units, signed acceptance letter is attached (pdf)
DEVELOPER INFORMATION Developer Name 1016 W Jack Developer Contact Anthony H Developer Address 2211 N. E Email anthony@mavrekdeve Attorney Name Acosta Ezgur,	Hrusovsky Elston Ave., Suite 306 , Chicago, IL 60614 Blopment.com Developer Phone 847-917-3065
TIMING Estimated date marketing will be Estimated date of building permit Estimated date ARO units will be	* Fall 2023
*the in-lieu fee, recorded covens	ant and \$5,000 per unit administration fee (for off-site units) are required propermits, including the foundation permit.
PROPOSED UNITS MEET REQU	IREMENTS (to be executed by Developer & ARO Project Manager)
	12/16/22
Developer or their agent	Date 01/25/2023
ARO Project Manager	



ARO Web Form

Applicant Contact Information

Name: Anthony Hrusovsky

Email: anthony@mavrekdevelopment.com

Development Information

Are you rezoning to downtown?: Yes

Is your project subject to the ARO Pilots?: 2021 ARO

Address Submitted Date: 10/19/2022

Number From: 1012 Number To: 1024 Direction: W

Street Number: Jackson Blvd. Postal Code: 60607

Development Name

1016 W. Jackson

Information

Ward :25 ARO Zone: Downtown

Details

ARO trigger: Downtown Planned Development

Total units: 370

Development type: Rental TSL Project : TSL Applies Submitted date: 12/15/2022

Requirements

Affordable units: 74 ARO Units (20% of 370 total dwelling units)

How do you intend to meet your required obiligation?

On-Site: 74 Off-Site: 0

On-Site to CHA or Authorized agency: 0 Off-Site to CHA or Authorized agency: 0

Total Units: 74 In-Lieu Fee Owed: 0

All 74 units will be made affordable to households at a weighted average of 60% of the AMI in accordance with the ARO Rules.

This is a preliminary approved AHP. Prior to the issuance of any building permits for any residential building in Subarea A, the Applicant must execute and record an affordable housing agreement. This includes re-submitting this Affordable Housing Profile to DOH for review and approval subject to all requirements of Section 2-44-085 of the Chicago Municipal Code.

Project Name 1016 W. Jackson	21176	Address 1012-24 West Jackson Boulevard	Rental	4.05
Project Name	Zoning Application number, if applicable 21176	Address	Is this a For Sale or Rental Project? Rental	Anticipated average psf rent/price? 4.05

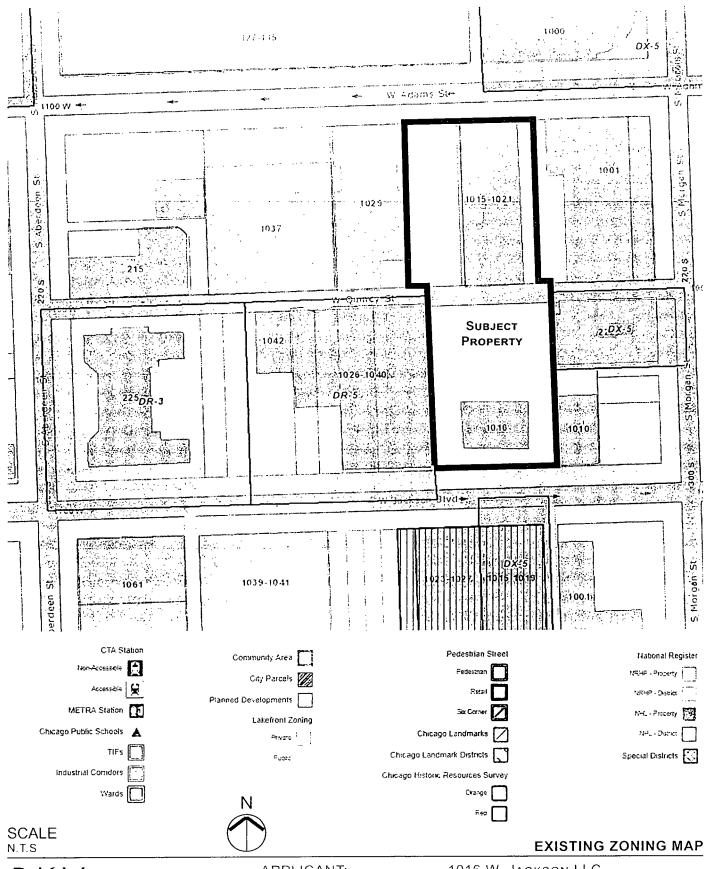
Total Units in Project Total Affordable units

			Summary	ιγ			
		market rate			ARO		
unit type	how many?	% of total	avg. square footage	how many?*	% of total	avg. square footage	affordable v market square footage*
Studio	117	40%	222	53	%6E	498	%98
One-bedroom	138	47%	069	35	47%	909	87%
Two-bedroom	41	14%	266	10	14%	913	%26
Three-bedroom	0	-		0	•		
Four-bedroom.	.0		•	0	•		·

₽.
œ
v
=
=
a
et
≖
-
Ε
9
2
ᅜ
2
Ε
s
≓
\Box
3
0
8
_
ž
ed AR
sed AR
ed AR
osed ARI
posed AR
oposed AR
oposed AR
oposed AR
oposed AR
oposed AR
with proposed ARI
ts with proposed AR
ojects with proposed ARI
rojects with proposed ARI
ojects with proposed ARI
rojects with proposed ARI

Charles III	יייניו אוסף סבים עווים מוווים	an complete man
	Market:Rate Units	Affordable Units Research Control of the Control of
Parking	TOD:	15。TOD 12.10 18.10 18.10 18.10 18.10 18.10 18.10 18.10 18.10 18.10 18.10 18.10 18.10 18.10 18.10 18.10 18.10 1
Laundry	Ves_T/8/0	yes - T/B/D. in accordance w/ARO Rules
Appliances	yes - [7 /8/0	ves. T/B/D; in accordance w/ARO; Rules
Refrigerator age/EnergyStar/make/model/color	yes - 17/8/0	yes - T/8/D; in accordance w/ARO:Rules
Dishwasher		10 00 V
age/EnergyStar/make/model/color		Yes 7 (/ D/U), maccol dalice (W/Andings)
Stove/Oven		(100 A)
age/EnergyStar/make/model/color	Yes = 1/8/ U.P.	Yes :: (/b/ilitatcoldalite;w/Andinutes
Microwave	100 Can	10 /0 /V
age/EnergyStar/make/model/color	Ves 2/2/2002 http://www.	Ves FIVOLD III accoludite W/ARO nules
Bathroom(s)		新教育 化多数 100 mm
how many?	1/8/0	T/B/D, in accordance w/ARO Rules
Half bath? Full bath?	A. 1985年 (1987年 1988年 1	
Kitchen countertops	100 A	2 12 10 0 0 0 0 0 0 0 0 0 0 0 0 0 0 0 0
material		(b) Usulliaccol dallice, w/ AND, holes
Flooring	A PARTY OF THE PAR	17B/D 19 Secondance w/ABO Billes
ınaterial	2000年1900年1900年1900年1900年1900年1900年1900年	Section of the sectio
HVAC	1/8/6 表示 深层 上導性 化银器	T/B/D, in accordance w/ARO Rules 👾
Other	人工知識。我是新进到物情是整	东京都市,这都是新世纪 林 园(医国家建筑型建筑)。但是我的影响

^{*}ARO unit percentages, by unit type, should reflect corresponding market rate percentages (for example, if 10% of market rate units are studios, roughly 10% of ARO units can be studios)
**the average affordable square footage should be 85% or greater of market-rate square footage for comparable unit type. Off-site units must meet minimum unit sizes specified in the Design Guidelines



R K O U P

APPLICANT:

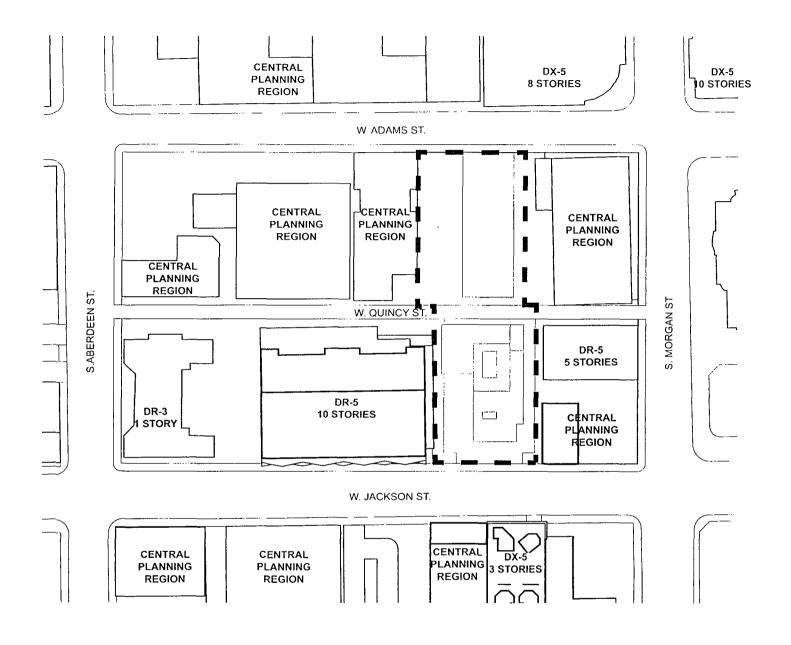
ADDRESS

INTRODUCTION PLAN COMMISSION 1016 W. JACKSON LLC

1012-24 WEST JACKSON BOULEVARD 1015-27 WEST ADAMS STREET

OCTOBER 26, 2022

FEBRUARY 16, 2023



SCALE 1' = 120'-0"





EXISTING LAND USE MAP

APPLICANT:

LICANI.

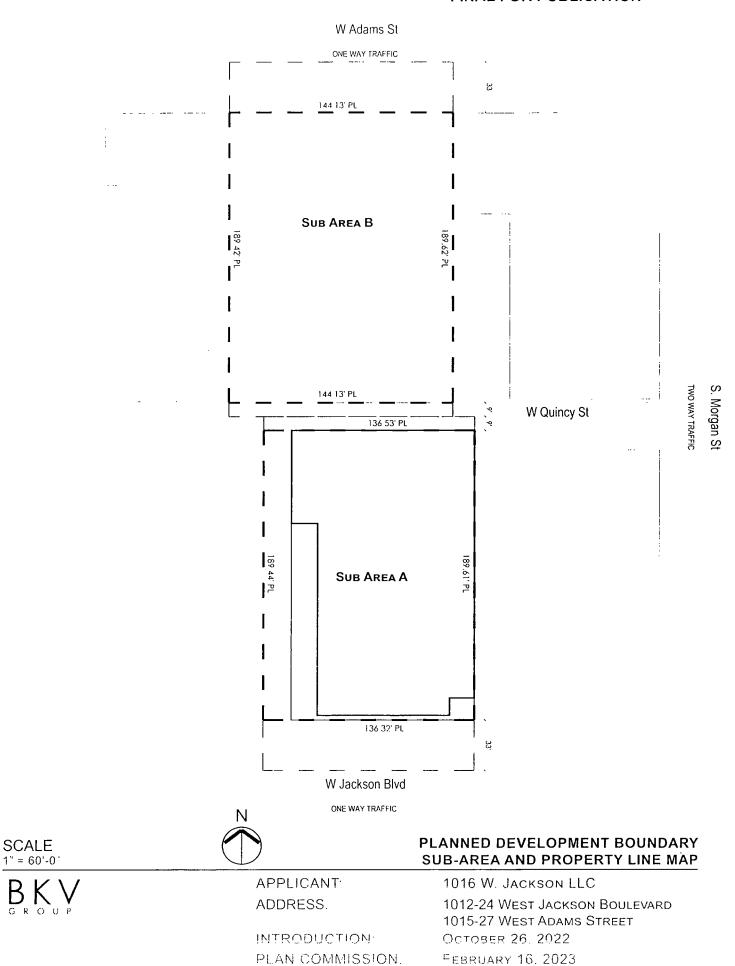
1016 W. Jackson LLC

ADDRESS:

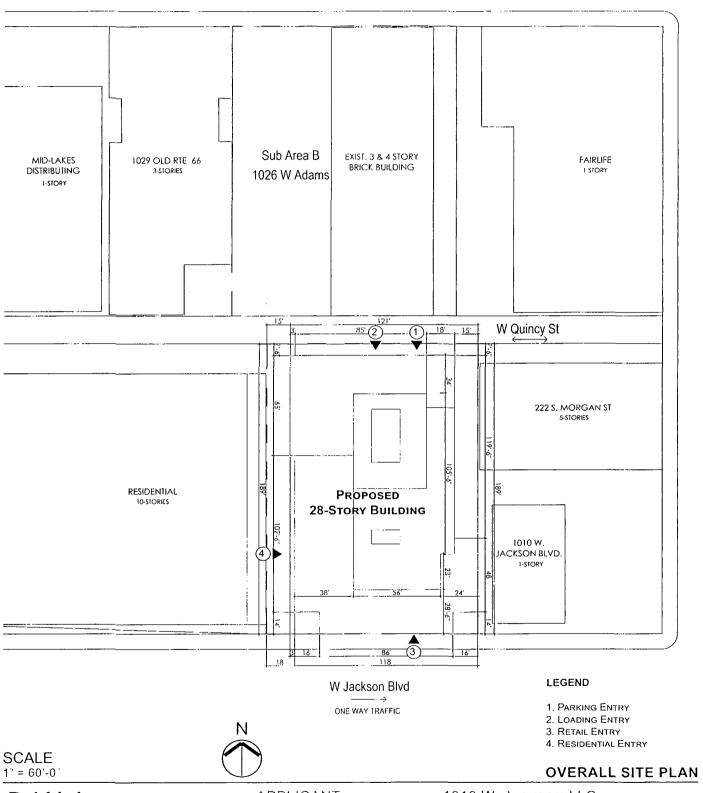
1012-24 West Jackson Boulevard

1015-27 WEST ADAMS STREET

INTRODUCTION: PLAN COMMISSION:



W Adams St



BKV GROUP

APPLICANT ADDRESS:

1016 W. JACKSON LLC

1012-24 WEST JACKSON BOULEVARD

1015-27 WEST ADAMS STREET

INTRODUCTION: OCTOBER 26 2022 PLAN COMMISSION FEBRUARY 16, 2023

QTY	ESCHEDULE BOTANICAL NAME	COMMON NAME	ROOT	SIZE	REMARKS			EXISTING BUILDING		į	
Ì	DE TREES		T	Ţ -	matching heads 6-	7 inin		EXISTING BOILDING	* 4	ļ	
3	Cellis occidentalis	Common Hackberry	B&B	1	clear branch height matching heads, 6	7 min			<u>.</u>	_ :	_
	Gymnocladus dioicus 'Espresso'	Espresso Kentucky Coffeetree	1888	14" ca!	clear branch height			W QUINCY ST (TWO	D-WAY) 🗲		
<u>GE</u> 1	NERAL NOTES ALL GRATED AT GRADE PLA	NTERS WILL BE 4'X10' WITH /									
	TO FRAMES IS PROHIBITED			<u></u>			<u> </u>	<u> </u>	<u> </u>		
	SECURED TOGETHER FROM PANEL THROUGH THE BOLT	LUGS AND		1:	[:		1		, 23	2:	
2	MANUFACTURER'S '%" BOLTI 4" LAYER OF 1" BLACK LAVA							i i		-	
-	THROUGHOUT THE GRATE OF THE AT-GR	OPENING AND THE FULLEST ADE PLANTER IS REQUIRED		_			j	- 20			`.
	LÉAVE NO VOIDS BETWEEN	SOIL AND GRATE	100	1			Ì	ì			`
3	NEW TOPSOIL IS REQUIRED DIMENSIONS OF ALL AFORE PARKWAY 2'-6" DEEP ALL C	THROUGHOUT THE FULLEST MENTIONED PLANTERS OR					1	`			Ν,
	AS DEBRIS, GARBAGE, BAR TOP, AND ALL OTHER NON-	RICADES, LIMESTONE, BLACK					1	, 10'	_		٠,
	REMOVED FROM EACH PLAI INSTALLATION.				4/ 🖺	. <u> </u> 	1111111111	=		⋍⋰⋼ ∤⋄	٠.
4	ALL REQUIRED LANDSCAPIN		Ν,				пини				٠. ٔ
	RIGHT-OF-WAY TO BE REPL MINIMUM OF FIVE (5) YEARS APPLICANT AND ANY SUBSI	BY THE ORIGINAL					011111111			 	<u>, </u>
	AFFEIGNAL MAD MAT 3000	Eddent Owners			٠		11111111111			jì.	٠.,
			٠,	1	in i	1		`~51			
					· / · •	I		,]		· .
			**								٠.
			_			•					-
			EXISTING BUILDING			- 1					
			TING	'	~24 ;	•		= =			
			BUIL	`		1/2					
			.DINC	١.							
			3		1711	>			== == =		
					1/1/						
					PRO	- / i					
			٠,		PAVING						
					16						
			` .		3.4					1	
							recon.		S	■ 6 9	
					!		300 HAC	Exis	A X	G rumoc Liseres K* COFF	
						13 E.M.	KINELINI SOCOO	₩. 	BUILDING ABOVE PHOPERTY LINE CONCRETE VALK X 10 TREE GRATE	, COLLEGES ON PANESPOLICES ON PANESPOLICES	
						ra(es	COA -		NG ABOVE -	ALCY SECON	
							\	_			
					, 	- - -	/ /.		14//		
				-	— `````	~~V=~	1: Av	- 1. Com	1	1 stral	
			1				7:	NEW CONCRETE SIDEWALA	1. 12		7
											}
			{	ب ذ	4-544	·	, , , , ,	15 4 5 12.00	<u></u>	1. 1. 1. 1. 1. 1. 1. 1. 1. 1. 1. 1. 1. 1	5
				`:3	<u> </u>						
					s c			W JACKSON BLVD (ON	E-WAY) →		

LANDSCAPE PLAN



APPLICANT.

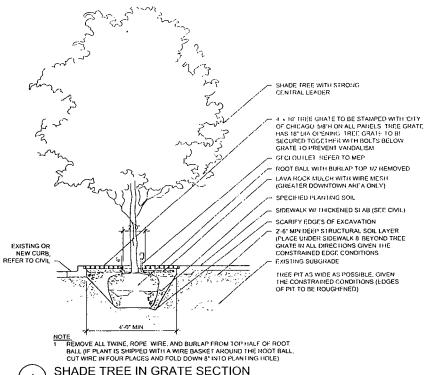
ADDRESS.

1016 W. JACKSON LLC

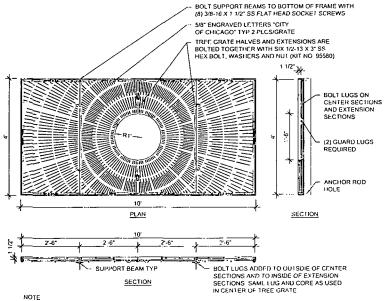
1012-24 West Jackson Boulevard

1015-27 West Adams Street

INTRODUCTION
PLAN COMMISSION:



SHADE TREE IN GRATE SECTION NOT TO SCALE



NOTE

1 ALL GHATES MUST BE SECURED FROM BENEATH EACH GRATE PANEL WITH MANUFACTURER'S 1/2*
BOLTING HARDWARE SECURING GRATES TO FRAMES IS PROHIBITED

2 LAVA ROCK MUST BE 1* BLACK LEAVING NO VOIDS BETWEEN SOIL AND BOTTOM SIDE OF GRATES

TREE GRATE DETAIL

SITE DETAILS



APPLICANT:

ADDRESS:

INTRODUCTION:

PLAN COMMISSION

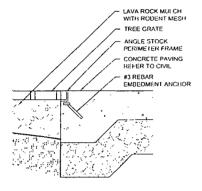
1016 W. JACKSON LLC

1012-24 WEST JACKSON BOULEVARD

1015-27 West Adams Street

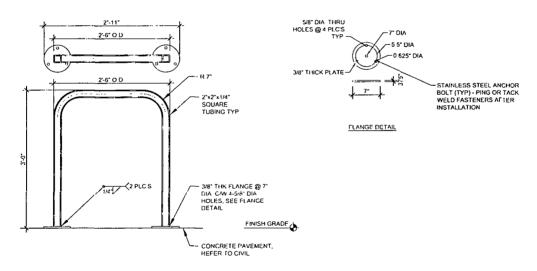
OCTOBER 26, 2022

FEBRUARY 16, 2023



NOTE
1 INSTALL PER MANUFACTURER'S RECOMMENDATIONS

TREE GRATE AT CONCRETE DETAIL 3 3/4" = 1'-0"



CDOT STANDARD U-RACK BIKE RACK 1" = 1'-0"

SITE DETAILS

APPLICANT:

ADDRESS

1016 W. JACKSON LLC

1012-24 WEST JACKSON BOULEVARD

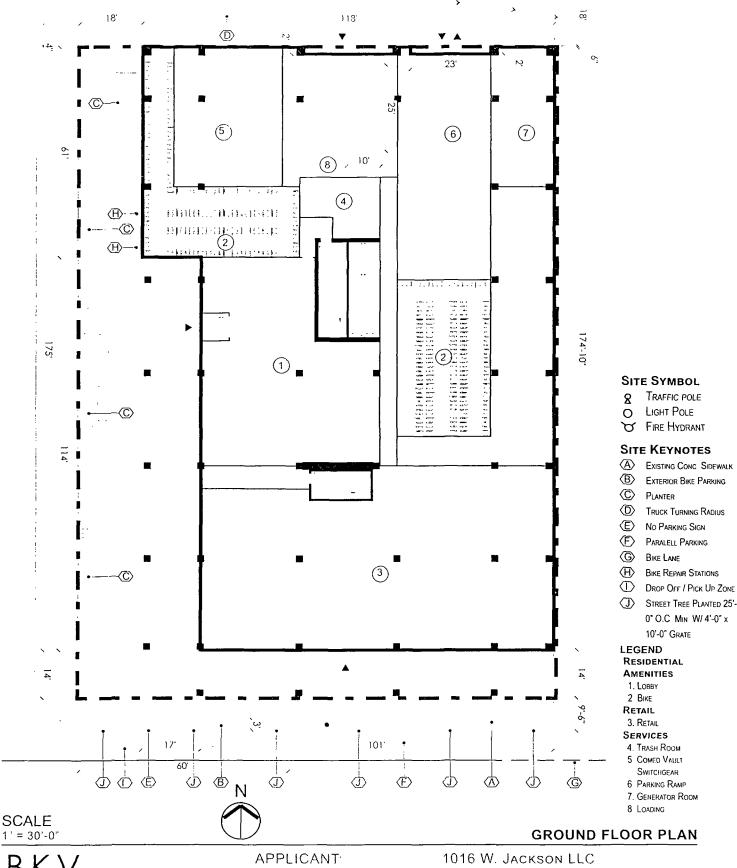
1015-27 WEST ADAMS STREET

OCTOBER 26, 2022

PLAN COMMISSION.

INTRODUCTION

FEBRUARY 16, 2023

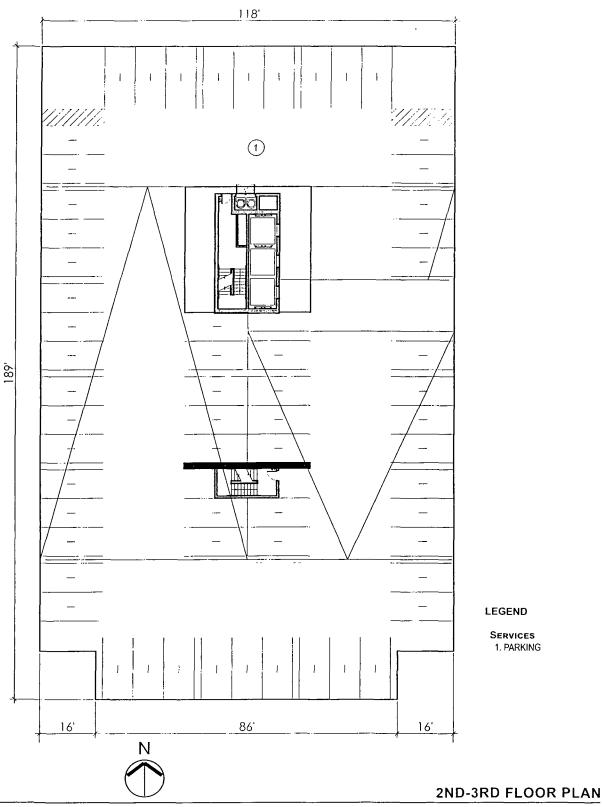


GROUP

ADDRESS

INTRODUCTION PLAN COMMISSION

1012-24 West Jackson Boulevard 1015-27 WEST ADAMS STREET OCTOBER 26, 2022 FEBRUARY 16, 2023



BKV GROUP

SCALE 1' = 30'-0"

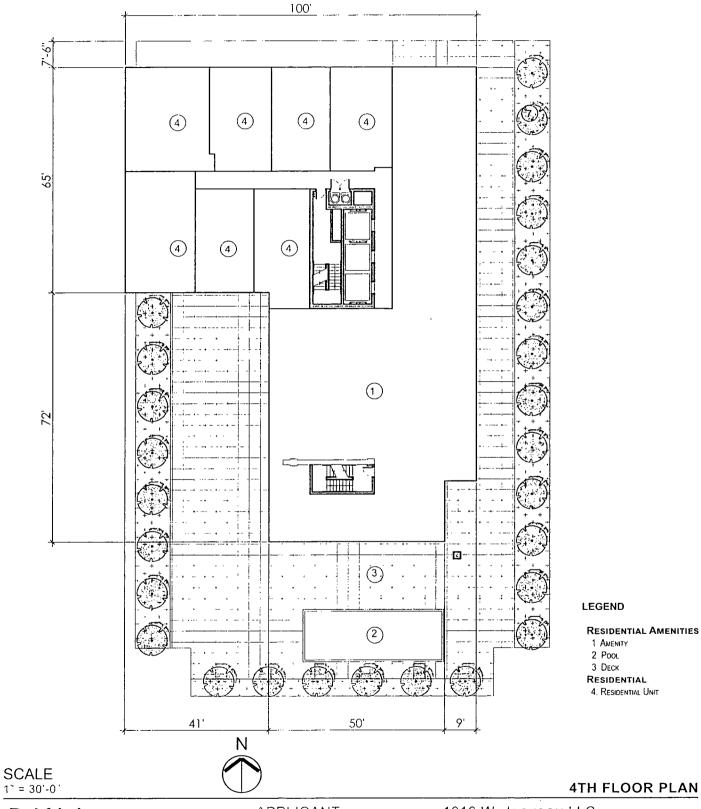
1016 W. Jackson LLC

1012-24 WEST JACKSON BOULEVARD 1015-27 WEST ADAMS STREET

OCTOBER 26, 2022 FEBRUARY 16, 2023

APPLICANT: ADDRESS:

INTRODUCTION: PLAN COMMISSION



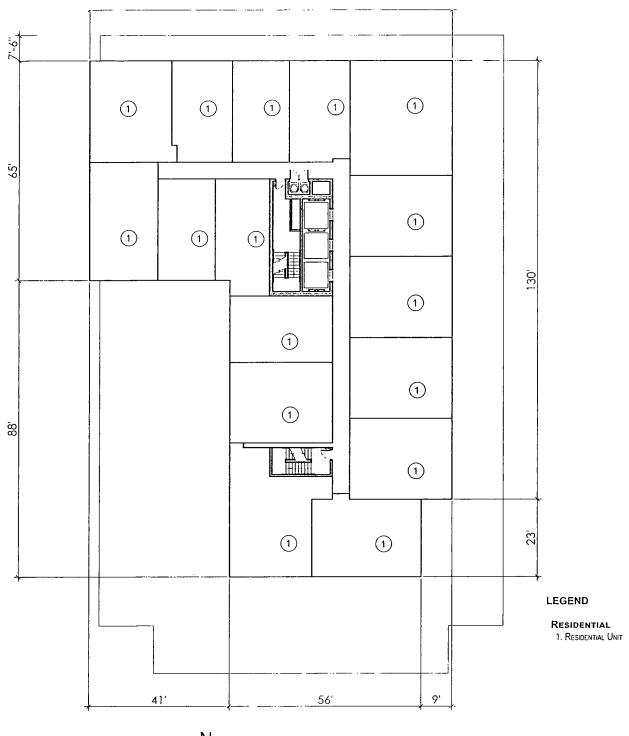
 $B_{G-R} \bigvee_{O=U-P}$

APPLICANT ADDRESS

INTRODUCTION: PLAN COMMISSION

1016 W. JACKSON LLC

1012-24 WEST JACKSON BOULEVARD 1015-27 WEST ADAMS STREET



SCALE 1" = 30'-0



5TH-13TH TYP. FLOOR PLAN

 B_{GROUP}

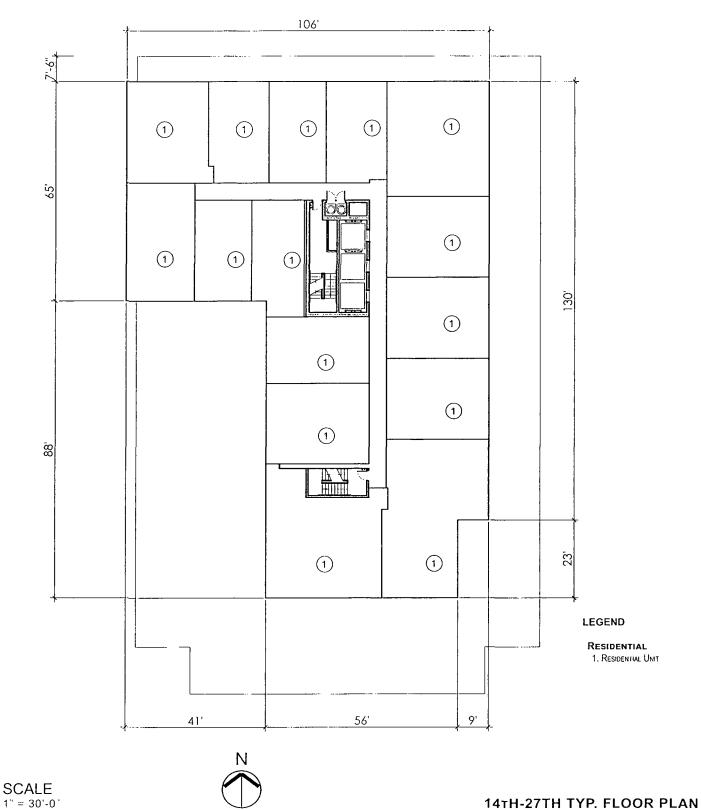
APPLICANT ADDRESS:

INTRODUCTION

1016 W. JACKSON LLC

1012-24 West Jackson Boulevard 1015-27 West Adams Street

INTRODUCTION OCTOBER 26, 2022 PLAN COMMISSION: FEBRUARY 16, 2023



BKV

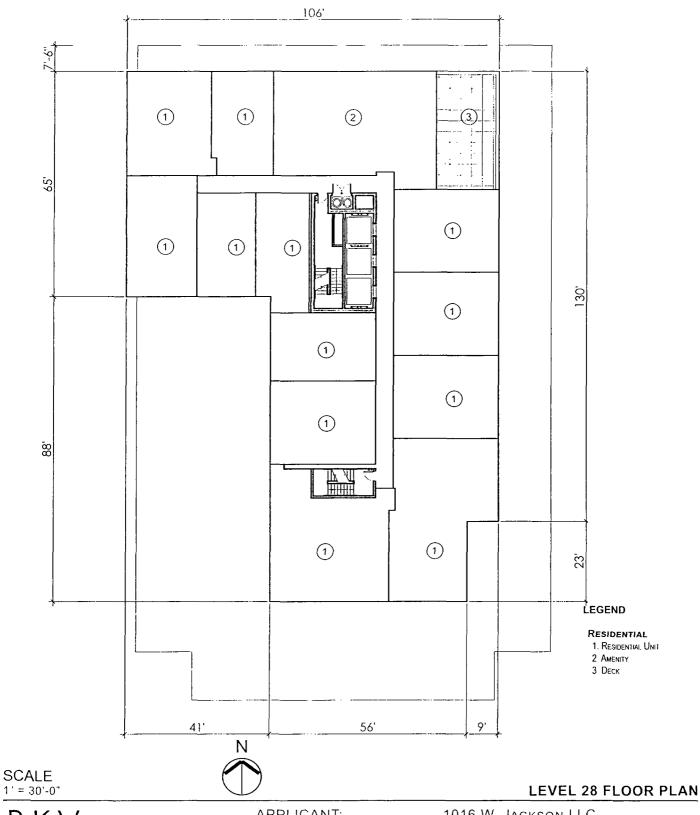
APPLICANT ADDRESS:

INTRODUCTION:

PLAN COMMISSION.

1016 W. JACKSON LLC

1012-24 West Jackson Boulevard 1015-27 West Adams Street



BK V

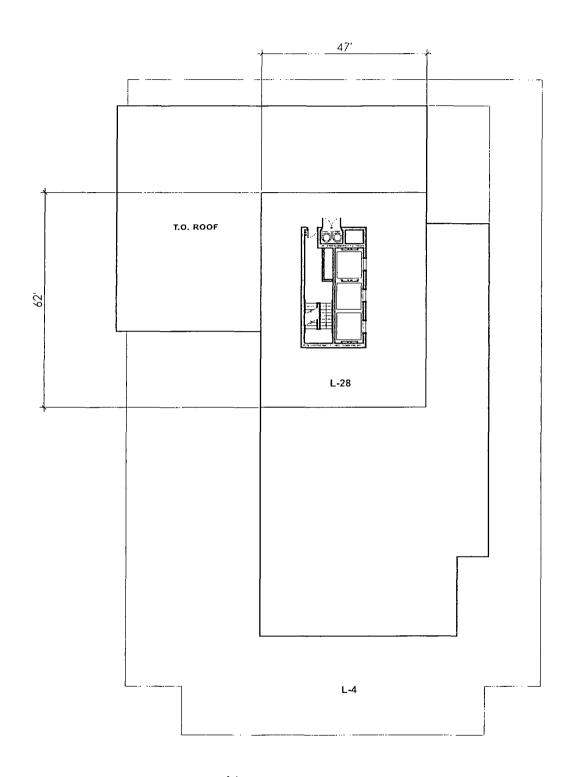
APPLICANT:

ADDRESS:

INTRODUCTION: PLAN COMMISSION: 1016 W. JACKSON LLC

1012-24 WEST JACKSON BOULEVARD

1015-27 WEST ADAMS STREET









ROOF PLAN

APPLICANT:

ADDRESS.

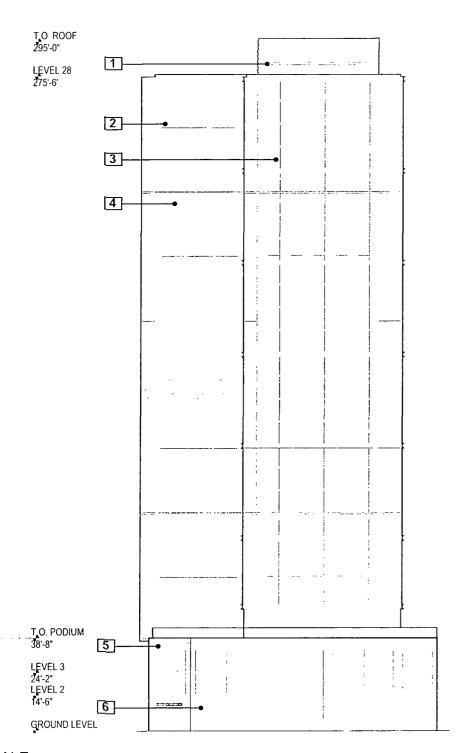
!NTRODUCTION: PLAN COMMISSION: 1016 W. JACKSON LLC

1012-24 WEST JACKSON BOULEVARD

1015-27 WEST ADAMS STREET

MATERIAL LEGEND

- 1. METAL SCREEN WALL
- 2. METAL PANEL
- 3. GLASS TYPE 1
- 4. Glass Type 2
- 5. PAINTED METAL
- 6. STOREFRONT GLASS
- 7. METAL LOUVER
- 8. Garage Door
- 9. Mural



SCALE 1" = 60'-0"

APPLICANT:

ADDRESS:

INTRODUCTION PLAN COMMISSION:

1016 W. JACKSON LLC

1012-24 West Jackson Boulevard

SOUTH ELEVATION

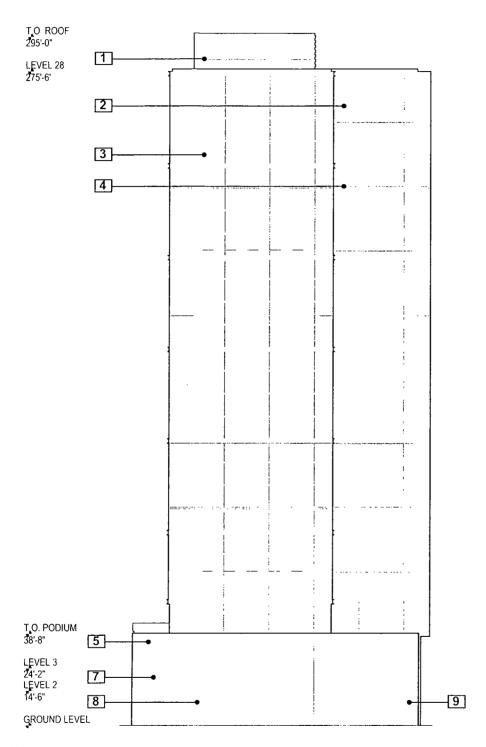
1015-27 WEST ADAMS STREET OCTOBER 26, 2022

EEBRUARY 16, 2023



MATERIAL LEGEND

- 1 METAL SCREEN WALL
- 2 METAL PANEL
- 3 GLASS TYPE 1
- 4 GLASS TYPE 2
- 5. PAINTED METAL
- 6. STOREFRONT GLASS
- 7. METAL LOUVER
- 8. GARAGE DOOR
- 9. MURAL



SCALE 1" = 60'-0'

NORTH ELEVATION



APPLICANT: ADDRESS:

INTRODUCTION

PLAN COMMISSION

1016 W. JACKSON LLC 1012-24 WEST JACKSON BOULEVARD 1015-27 WEST ADAMS STREET

MATERIAL LEGEND 1. METAL SCREEN WALL 2. METAL PANEL 3. GLASS TYPE 1 4. GLASS TYPE 2 5. PAINTED METAL 6. STOREFRONT GLASS T.O. ROOF 295'-0" 7. METAL LOUVER 8. Garage Door 2 9. Mural LEVEL 28 275'-6' 4 3 2 T.O. PODIUM 38'-8" [5] LEVEL 3 24'-2" LEVEL 2 14'-6" [6]

SCALE 1' = 60'-0'

EAST ELEVATION



GROUND LEVEL

APPLICANT: ADDRESS:

.

1016 W JACKSON LLC

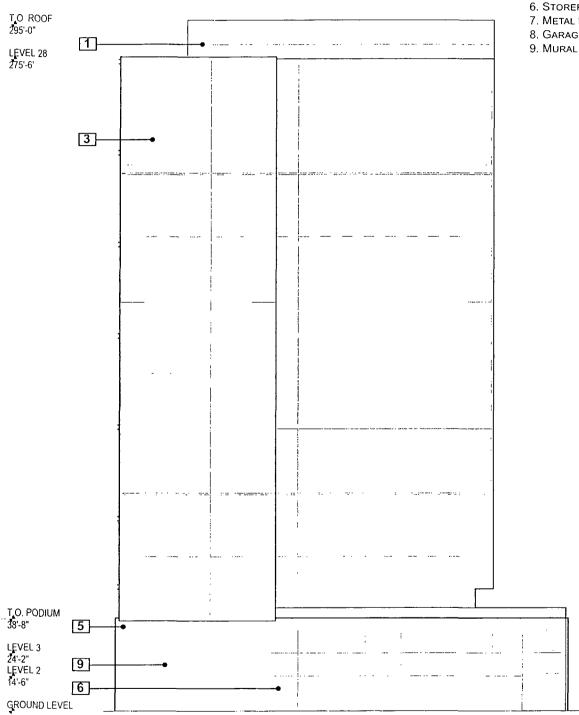
1012-24 WEST JACKSON BOULEVARD

1015-27 West Adams Street

INTRODUCTION PLAN COMMISSION.

MATERIAL LEGEND

- 1. METAL SCREEN WALL
- 2 METAL PANEL
- 3. GLASS TYPE 1
- 4. GLASS TYPE 2
- 5. PAINTED METAL
- 6. STOREFRONT GLASS
- 7. METAL LOUVER
- 8. GARAGE DOOR



SCALE 1" = 60'-0"

GROUP

APPLICANT:

ADDRESS:

INTRODUCTION PLAN COMMISSION **WEST ELEVATION**

1012-24 West Jackson Boulevard 1015-27 WEST ADAMS STREET

OCTOBER 26 2022 FEBRUARY 16, 2023

1016 W. JACKSON LLC



DEPARTMENT OF PLANNING AND DEVELOPMENT CITY OF CHICAGO

MEMORANDUM

To: Alderman Thomas Tunney

Chairman, City Council Committee on Zoning

From:

Maurice D. Cox

Chicago Plan Commission

Date: February 16, 2023

Re: Proposed Residential Business Planned Development at 1016 W. Jackson Blvd.

(Application #21176)

On February 16, 2023, the Chicago Plan Commission recommended approval of a proposed Residential Business Planned Development submitted by 1016 W Jackson LLC. A copy of the proposed ordinance, planned development statements, bulk table and exhibits are attached. I would very much appreciate your assistance in having this introduced at the next possible City Council Committee on Zoning.

Also enclosed is a copy of the staff report to the Plan Commission which includes the Department of Planning and Development, Bureau of Zoning and Land Use recommendation and a copy of the resolution. If you have any questions in this regard, please do not hesitate to contact me at 312-744-9476.

Cc: Noah Szafraniec

PD Master File (Original PD, copy of memo)