

City of Chicago



Or2023-198

Office of the City Clerk

Document Tracking Sheet

Meeting Date: 5/24/2023

Sponsor(s): Waguespack (32)

Type: Order

Title: Issuance of permits for sign(s)/signboard(s) at 1720 N.

Damen Ave. -- Permit No. 101011912

Committee(s) Assignment: Committee on Zoning, Landmarks and Building Standards

CITY COUNCIL COMMITTEE ON ZONING, LANDMARKS AND BUILDING STANDARDS

COUNCIL ORDER

RE: Approval of sign over 100 square feet in area or over 24 feet above grade
ORDERED, that the City Council hereby approves the following sign application submitted by:
Applicant*: IVY Hall, LLC (* The Applicant is the owner of the real property or the business tenant of the real property. Do not list the sign contractor, sign erector, sign company or advertising entity in the above space.)
This Order approves the following sign in accordance with Municipal Code of Chicago Section 13-20-680:
Address of Sign: 1720 N Damen Ave Chicago, IL 606 47
Zoning District: C2-2
DOB Sign Permit Application #: 101011912
Sign Details: 1. On-premise OR Off-premise
2. Static sign X OR Dynamic-image display sign
3. Number of sign faces 2
4. Projecting over the public way Y (Yes or No) If yes, Public Way Use #: BACP1779397
5. Dimensions: Length 3 feet 0 inches Height 8 feet 2 inches
Total square feet in area: $\frac{25}{\text{feet}} \frac{0}{\text{inches}}$
6. Height above grade: 18 feet 0 inches
7. Elevation (side of building or lot where the sign will be erected):
8. Name of Sign Contractor/Erector: Flashtric
To be legal, such sign shall comply with all provisions of Title 17 of the Chicago Municipal Code ("Zoning Ordinance") and all other provisions of the Municipal Code governing the permitting, construction and maintenance and removal of signs and sign structures. Failure of the applicant and the applicant's successors to comply shall be grounds for invalidation or revocation of the sign permit.
Alderman Ward

CERTIFIED SURVEY, INC. PLAT OF SURVEY

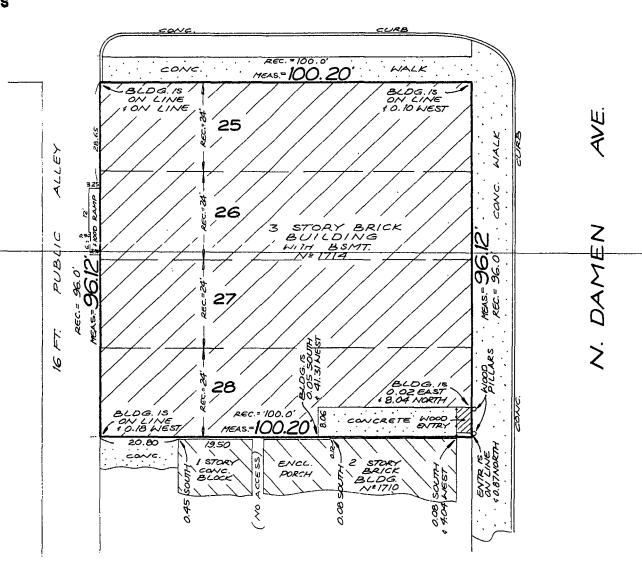
PHONE: (847) 823-9500 FAX: (847) 823-9502

W X E

LOTS 25, 26, 27 AND 28 IN BLOCK 1 IN BRADWELL'S ADDITION, SAID ADDITION BEING A SUBDIVISION OF PART OF THE NORTH 1/2 OF THE SOUTH 1/2 OF THE SOUTHWEST 1/4 OF SECTION 31, TOWNSHIP 40 NORTH, RANGE 14 EAST OF THE THIRD PRINCIPAL MERIDIAN, IN COOK COUNTY, ILLINOIS.

W. ST. PAUL

AVE.



BUILDING LINES AND EASEMENTS ARE SHOWN ONLY WHERE THEY ARE SO RECORDED IN THE MAPS OTHERWISE REFER TO YOUR DEED OR ABSTRACT

ORDER NO 060690

SCALE: FEET

DATE AUGUST 2, 2006

ORDERED BY CITTA DEVELOPMENT

DECIMALS OF A FOOT AND THEIR EQUIVALENT IN INCHES AND FRACTIONS THEREO 02 = -1/4" 08 = 1" 58 = 7" 03 = 3/8* 17 = 2" 67 = 8" 04 = 1/27 25 = 3-75 = 9" 83 = 10" $05 = 5/8^{\circ}$ 33 = 4" 06 = 3/4* 42 = 5 92 = 11" 1 00 = 12*




COMPARE ALL POINTS BEFORE BUILDING BY SAME AND AT ONCE REPORT ANY DIFFERENCE

STATE OF ILLINOIS S

THIS PROFESSIONAL SERVICE CONFORMS TO THE CURRENT ILLINOIS MINIMUM STANDARDS SS FOR A BOUNDARY SURVEY, MONUMENTS NOT SET PER REQUEST OF CLIENT

WE, CERTIFIED SURVEY CO DO HEREBY CERTIFY THAT WE HAVE SURVEYED THE ABOVE DESCRIBED PROPERTY AND THAT THE PLAT HEREON DRAWN IS A CORRECT REPRESENTATION OF SAID SURVEY

PROFESSIONAL ILLINOIS LAND SURVEYOR LICENSE EXPIRES NOVEMBER 30, 2008



SIGN & LIGHTING COMPANY

DESIGN INFO:

DATE: 3/23/23

VERSION:

FONT:

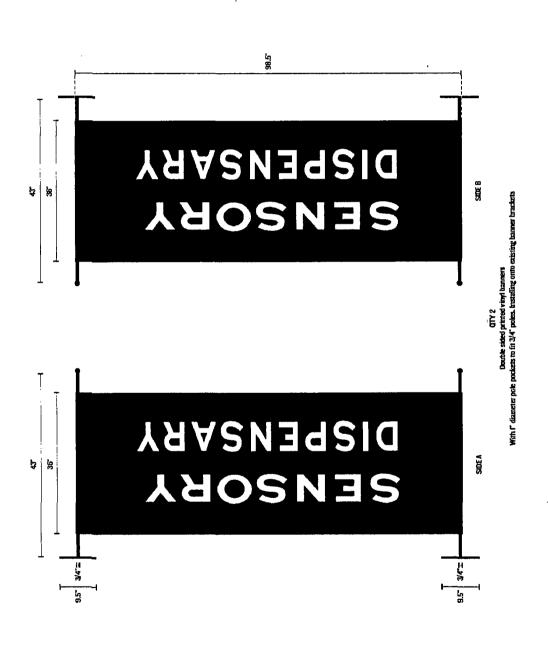
COLOR PALETTE

ADDRESS: 1720 N Damen Chicago, IL 60647

CLIENT INFO:

NOTES:

Shop Drawings



DATE: DESIGN INFO:
FONT:
VERSION: COLOR PALETTE

FLASHTRI

CLIENT INFO: ADDRESS:

1720 N Damen Ave Chicago, IL 60647

VOTES:

shop Drawings