

Office of Chicago City Clerk



Or2011-472

Office of the City Clerk

City Council Document Tracking Sheet

Meeting Date:

Sponsor(s):

Type:

Title:

Committee(s) Assignment:

5/4/**20**11

Reilly, Brendan (42)

Order

Issuance of permit for Sign(s)/Signboard(s) at 73 W Monroe St Committee on Buildings

ş

Committee on Buildings City Council Meeting May, 4 2011 Alderman Brendan Reilly, 42nd Ward Sign Order

ORDERED, That the Commissioner of Buildings is hereby directed to issue a sign permit to:

Ail-American Sign Co., Inc. 5501 West 109th Street Oak Lawn, IL. 60453

For the erection of a sign/signboard over 24 feet in height and/or over 100 square feet (in area of one face) at:

73 West Monroe Street Chicago, IL 60654

Dimensions: length <u>31'6" (W)</u>

Height above grade/roof to top of sign <u>16 feet</u>

Total Square Foot Area

Elevation

25

<u>North</u>

126 square feet

height <u>4'(H)</u>

Such sign shall comply with all applicable provisions of TITLE 17 of the Chicago Zoning Ordinance and all other applicable provisions of the Municipal Code of the City of Chicago governing the construction and maintenance of outdoor signs, signboards and structures.

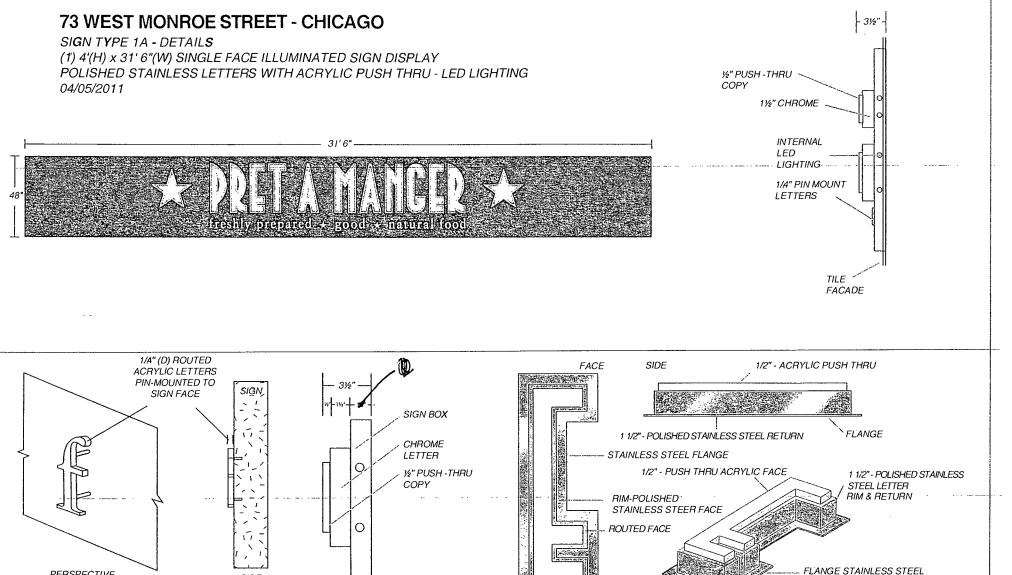
Brendan Reilly Alderman, 42nd Ward

PRETA MANCER 🖈

PERSPECTIVE

SIDE

SIDE




3000 SKETCH ND. DATE **All-American Sign Co., Inc.** NOTE: THIS IS AN ORIGINAL UNPUBLISHED DRAWING, CREATED BY ASC, INC. IT IS SUBMITTED FOR YOUR PERSONAL USE IN CONNECTION SCALE ACCOUNT Design · Fabrication · Installation · Maintenance WITH A PROJECT BEING PLANNED FOR YOU BY ASC, INC. IT IS NOT TO 499 5501 W. 109th Street Oak Lawn, IL 60453 BE SHOWN TO ANYONE OUTSIDE YOUR ORGANIZATION, NOR IS IT TO BE DRAWN BY MM ADDRESS 708/ 499-3000 Fax: 708/ 499-3943 REPRODUCED, COPIED, OR EXHIBITED IN ANY FASHION. .08 0 www.allamericansign.com SALESMAN CITY, STATE

\star PRETAMANCER \star

73 WEST MONROE STREET - CHICAGO

SIGN TYPE 1A (1) 4'(H) x 31' 6"(W) SINGLE FACE ILLUMINATED SIGN DISPLAY POLISHED STAINLESS LETTERS WITH ACRYLIC PUSH THRU - LED LIGHTING 04/05/2011



- Well

35. Tr

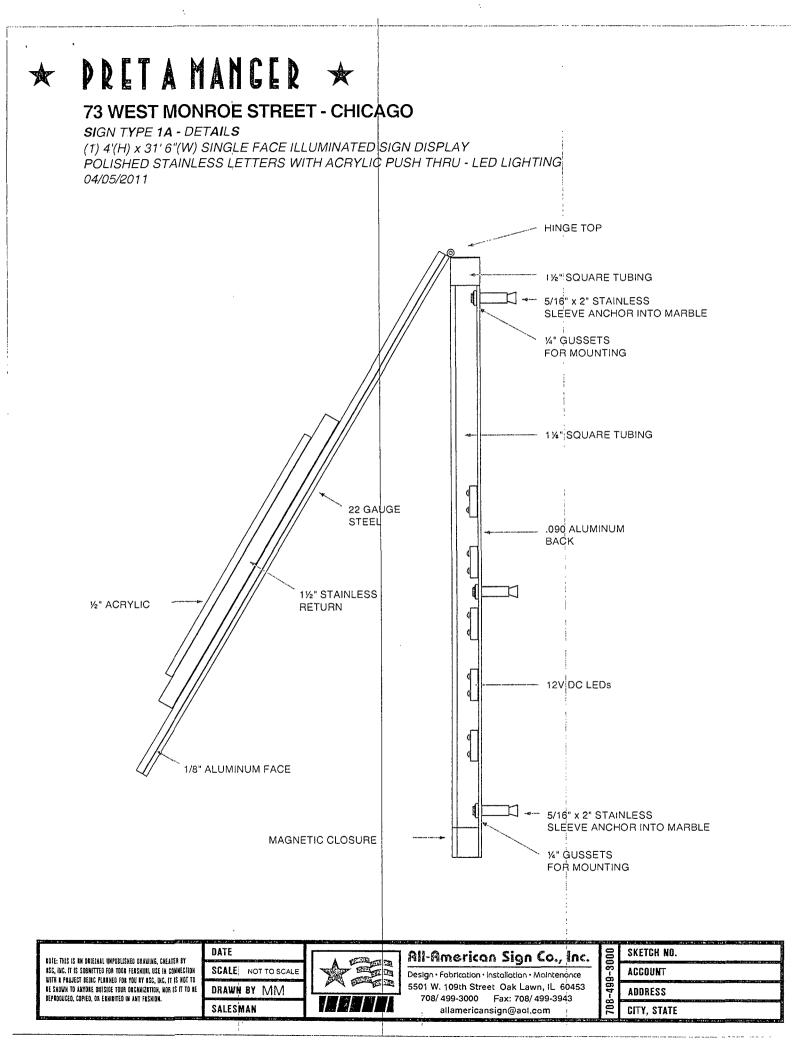
NOTE: THIS IS AN ORIGINAL UNPUBLISHED DRAWING, CREATED BY ASC, INC. IT IS SUBMITTED FOR YOUR PERSONAL USE IN CONNECTION WITH A PROJECT BEING PLANNED FOR YOU BY ASC, INC. IT IS NOT TO BE SHOWN TO ANYONE DUTSIDE YOUR ORGANIZATION. NOR IS IT TO BE REPRODUCED, COPIED. OR EXHIBITED IN ANY FASHION.

	R
DATE	
SCALE	
DRAWN BY MM	
SALESMAN	

All-American Sign Ca., Inc.

Design · Fabrication · Installation · Maintenonce 5501 W. 109th Street Oak Lawn, IL 60453 708/ 499-3000 Fax: 708/ 499-3943 www.allamericansign.com

-	
000	SKETCH ND.
9-30	ACCDUNT
708-499-3000	ADDRESS
708	CITY, STATE
_	

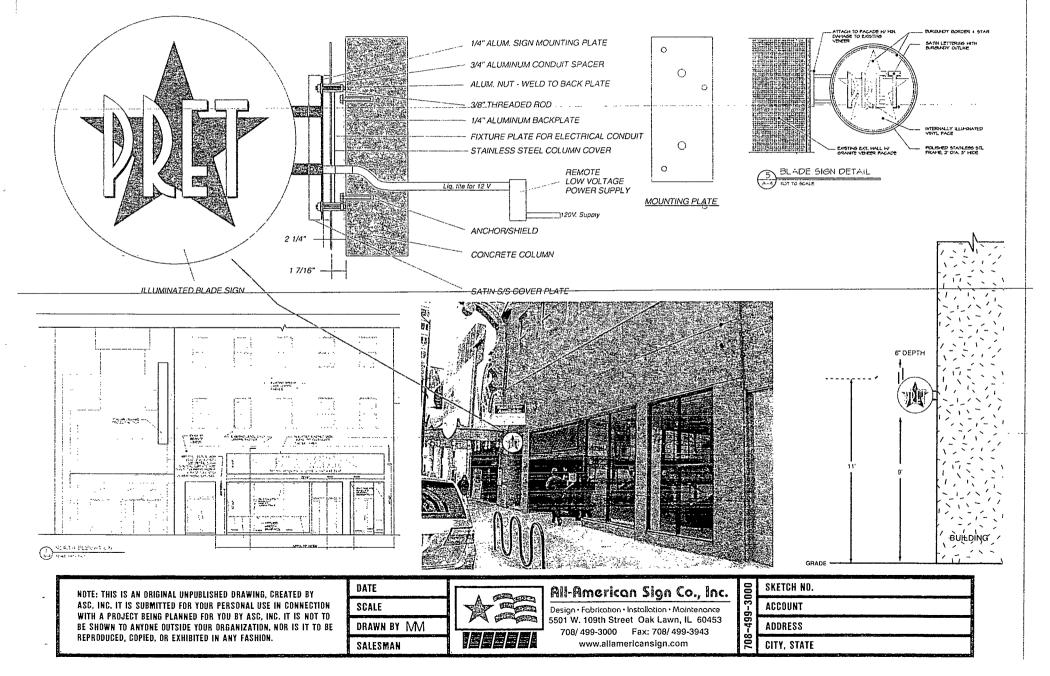


* PRETAMANCER *

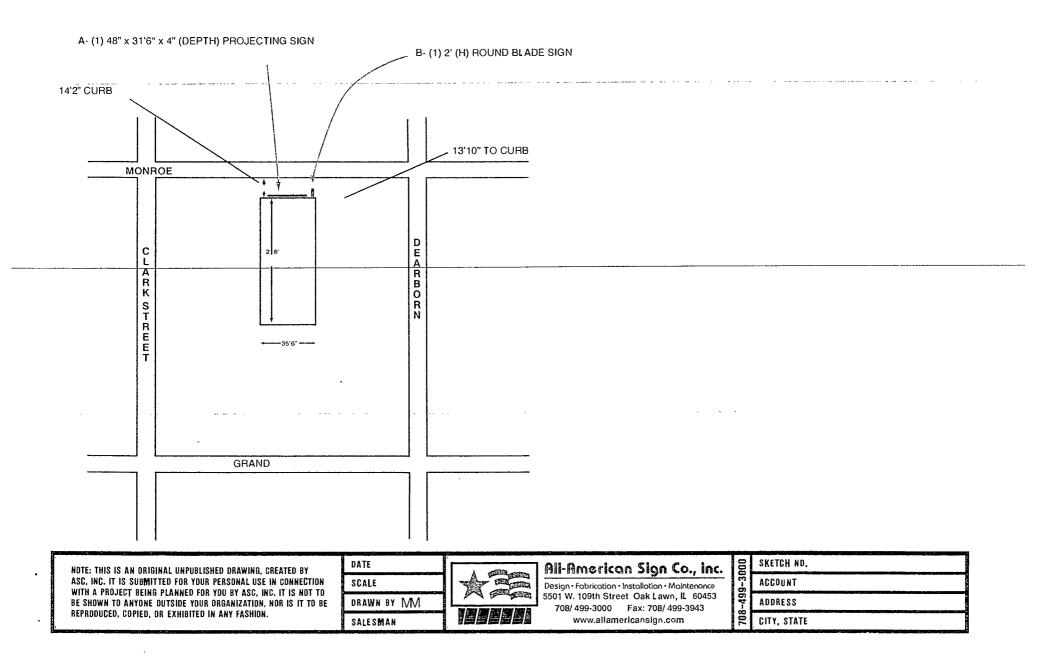
73 WEST MONROE STREET - CHICAGO

SIGN TYPE 2

(1) 2' DIAMETER INTERNALLY ILLUMINATED BLADE SIGN 04/05/2011



★ PRETAMANCER ★ 73 WEST MONROE STREET - CHICAGO



				DECEIVE	
	NT INFOR			M APR 1 8 2011	LE .
	····			MONROE, INC	
	-			moadway 7th Froom	
	> yoek_	1		ew hork ZIP CODE: 10003	
CONTACT PER		<u>~</u> .		· · · · · · · · · · · · · · · · · · ·	/
PHONE: 646	- 998-20	0/FAX: 6	16 -	-728-0858 E-MAIL: juseph. iazzetta@prei	, d
	HE PUBL		,		
				complete the worksheet on page 3.	
	e application per				
TYPE	HOW MANY?	BUILDIN	g ade	DRESS	
SIEN	1	72	W.	MONROE	
SIGN	1	72	w.	MONROE	
					1
2. Please encl		f proposed	use of		
use and its	ose one sketch o relationship to su	rrounding ri	ght-of	of the public way, which maps to scale the proposed of-way. All measurements must be indicated. ocation of the property line and public facilities (meters,	
use and its The prints s light poles,	ose one sketch o relationship to su hould also accura sidewalks).	rrounding ri ately depict	ght-of	of the public way, which maps to scale the proposed of-way. All measurements must be indicated.	
use and its The prints s light poles, APPLICAI	ose one sketch o relationship to su hould also accura sidewalks). NT CERTIF	rrounding ri ately depict	ght-of the lo DN	of the public way, which maps to scale the proposed of-way. All measurements must be indicated.	
use and its The prints s light poles, APPLICAI I hereby certify are true to the	ose one sketch o relationship to su hould also accura sidewalks). NT CERTIF	rrounding ri ately depict FICATI(ents made a	ght-of the lo DN as par	of the public way, which maps to scale the proposed of-way. All measurements must be indicated. ocation of the property line and public facilities (meters, art of the application, and the attachments herein, ef.	
use and its The prints s light poles, APPLICAI I hereby certify	ose one sketch o relationship to su hould also accura sidewalks). NT CERTIF	Trounding ri ately depict TCATI(ents made and	ght-of the lo DN as par belie	of the public way, which maps to scale the proposed of-way. All measurements must be indicated. location of the property line and public facilities (meters, art of the application, and the attachments herein, ef.	
use and its The prints s light poles, APPLICAI I hereby certify are true to the BY:	ose one sketch o relationship to su hould also accur sidewalks). NT CERTIF that ali stateme best of my know	Trounding ri ately depict TCATI(ents made ledge and	ght-of the lo DN as par belie	of the public way, which maps to scale the proposed of-way. All measurements must be indicated. ocation of the property line and public facilities (meters, art of the application, and the attachments herein, ef.	
use and its The prints s light poles, APPLICAI I hereby certify are true to the BY: F.E.I.N. or SOC	ose one sketch o relationship to su hould also accurs sidewalks). NT CERTIP that ali stateme best of my know	Trounding ri ately depict FICATI(ents made a viedge and NUMBER:	ght-of the lo DN as par belie	of the public way, which maps to scale the proposed of-way. All measurements must be indicated. location of the property line and public facilities (meters, art of the application, and the attachments herein, ef.	
use and its The prints s light poles, APPLICAI I hereby certify are true to the BY: F.E.I.N. or SOC	ose one sketch o relationship to su hould also accur sidewalks). NT CERTIF that ali stateme best of my know HAL SECURITY I	FICATIC TICATIC TICATIC TICATIC TICATIC TICATIC TICATIC TICATIC TICATIC TICATIC TICATIC TICATIC	ght-of the lo DN as par belief	of the public way, which maps to scale the proposed of-way. All measurements must be indicated. ocation of the property line and public facilities (meters, art of the application, and the attachments herein, ef. <u>TITLE:</u> M (MSTRUCTON) 2-2191414	
use and its The prints s light poles, APPLICAI I hereby certify are true to the BY: F.E.I.N. or SOC ALDERMA As part of this a	ose one sketch o relationship to su hould also accur sidewalks). NT CERTIF that ali stateme best of my know HAL SECURITY I	FICATIC TICATI	ght-of the lo DN as par belief <u>52</u>	of the public way, which maps to scale the proposed of-way. All measurements must be indicated. ocation of the property line and public facilities (meters, art of the application, and the attachments herein, ef. $\underline{TITLE:} \qquad (MSTRUCTON)$ $\underline{2 - 2191414}$ red to notify/obtain approval from the Alderman	
use and its The prints s light poles, APPLICAI I hereby certify are true to the BY: F.E.I.N. or SOC ALDERMA As part of this a	ose one sketch o relationship to su should also accurs sidewalks). NT CERTIF that ali stateme best of my know HAL SECURITY I N'S APPR pplication proces your proposed us	FICATIC TICATI	ght-of the lo DN as par belief <u>52</u>	of the public way, which maps to scale the proposed of-way. All measurements must be indicated. ocation of the property line and public facilities (meters, art of the application, and the attachments herein, ef. $\underline{TITLE:} \qquad (MSTRUCTON)$ $\underline{2 - 2191414}$ red to notify/obtain approval from the Alderman	
use and its The prints s light poles, APPLICAI I hereby certify are true to the BY: F.E.I.N. or SOC ALDERMA As part of this a in whose ward y	ose one sketch o relationship to su should also accurs sidewalks). NT CERTIF that ali stateme best of my know HAL SECURITY I N'S APPR pplication proces your proposed us	FICATIC TICATI	ght-of the lo DN as par belief <u>52</u>	of the public way, which maps to scale the proposed of-way. All measurements must be indicated. ocation of the property line and public facilities (meters, art of the application, and the attachments herein, ef. <u>TITLE:</u> $\underline{IITLE:}$ $\underline{IITLE:}$ $\underline{IITLE:}$ $\underline{IITLE:}$ $\underline{IITLE:}$	

.

Page 2 of 3

APPLICATION TO USE THE PUBLIC RIGHT OF WAY



APPLICATION WORKSHEET

B For use by NEW APPLICANTS ONLY.

2

🗃 🛛 For renewals obtain form from City Hall, 121 N. LaSaile St., Rm. 800 or call (312) 74 - GOBIZ (744 - 6249)

DIMENSIONS OF PUBLIC WAY USE WORKSHEET

Use for all public way encroachments except canopies, signs (including marquees) and sidewalk cafés.

Complete the worksheet for use of the public way and indicate all applicable measurements.

Exact Street (i.e. S. State St.)	Quantity	Length	Width	Depth	Height	ls this an Existing Public Way Use (Y/N)
72 W. MONROE	1	31'6"	4'	4"	/2'	~
72 W. MONROE 72 W. MONROE	1	2'	2'	6"	9'	<i>▶</i>
					<u> </u>	

Describe in detail how the public way is to be used together with the description of location.

4'(4) × 31'6"(W) SIGN MOUNTED FLAT ON WALL

	· ·
(1) Z'(H) - ROUND - BLADE	SIGN

NOTE: Pursuant to section 2-154-030 of the Municipal Code of the City of Chicago the Corporation Counsel of the City of Chicago may require any such additional information from any applicant to achieve full disclosure relevant to the request for action by the City Council or other city agency. Pursuant to section 2-154-020 of the Municipal code of the City of Chicago any material change in the information required above must be provided by supplementing this statement at any time up to the time the City Council or any city agency takes action on the application.



2 City of Chicago | Department of Business Affairs and Consumer Protection | Public Way Use Unit Business Assistance Center | City Hall, Room 800 | 121 North LaSalle Street | Chicago, Illinois 60602 BUSINESS AFFAIRS & DUSINESS ASSISTANCE CENTER | CITY 1 2019 1 201