

# Office of the City Clerk



O2012-7647

# Office of the City Clerk

# City Council Document Tracking Sheet

**Meeting Date:** 

Sponsor(s):

Type:

Title:

.

Committee(s) Assignment:

10/31/2012

Emanuel, Rahm (Mayor)

Ordinance

West Grand Redevelopment Project Area (Exhibit B Terminated) Committee on Finance



ł

### OFFICE OF THE MAYOR

CITY OF CHICAGO

RAHM EMANUEL

October 31, 2012

### TO THE HONORABLE, THE CITY COUNCIL OF THE CITY OF CHICAGO

Ladies and Gentlemen:

At the request of the Commissioner of Housing and Economic Development, l transmit herewith ordinances repealing or terminating various TIF Districts.

Your favorable consideration of these ordinances will be appreciated.

Very truly yours,

Emanuel

Mayor

S.\SHARED\Finance\Gaynor New\Housing & Econ Dev\2012 TIF Terminations-Repeals-Expirations\West Grand\termination ordinance 1.doc

#### ORDINANCE

WHEREAS, the City Council of the City of Chicago (the "City") adopted ordinances in accordance with the Tax Increment Allocation Redevelopment Act, 65 ILCS 5/11-74.4-1 et seq. (the "Act") on June 10, 1996: (1) approving a tax increment redevelopment project and plan for the West Grand Redevelopment Project Area (the "Area"); (2) designating the Area as a tax increment financing district; and (3) adopting tax increment allocation financing for the Area; and

WHEREAS, pursuant to Section 8 of the Act, when redevelopment projects costs for a redevelopment project area, including without limitation all municipal obligations financing redevelopment project costs incurred under the Act, have been paid, all surplus funds then remaining in the special tax allocation fund for a redevelopment project area designated under the Act shall be distributed by being paid by the municipal treasurer to the State of Illinois Department of Revenue, the municipality and the county collector; first to the Department of Revenue and the municipality in direct proportion to the tax incremental revenue received from the State of Illinois and the municipality less any annual surplus distribution of incremental revenue previously made; with any remaining funds to be paid to the county collector who shall immediately thereafter pay said funds to the taxing districts in the redevelopment project area in the same manner and proportion as the most recent distribution by the county collector to the affected districts of real property taxes from real property in the redevelopment project area; and

WHEREAS, furthermore, pursuant to Section 8 of the Act, upon the payment of all redevelopment project costs, the retirement of obligations, the distribution of any excess monies pursuant to Section 8 of the Act, and final closing of the books and records of the redevelopment project area, the municipality shall adopt an ordinance dissolving the special tax allocation fund for the redevelopment project area and terminating the designation of the redevelopment project area as a redevelopment project area under the Act; and

WHEREAS, furthermore, pursuant to Section 8 of the Act, municipalities shall notify affected taxing districts prior to November 1 if a redevelopment project area is to be terminated by December 31 of that same year; and

WHEREAS, the City has, prior to November 1, 2012, notified the affected taxing districts of the proposed termination of the Area as a redevelopment project area, in accordance with the provisions of the Act; and

WHEREAS, with respect to the Area, by December 31, 2012 all redevelopment projects for which redevelopment project costs have been paid or incurred shall be completed, all obligations relating thereto shall be paid and retired, and, subject to Section 3 of this Ordinance, all excess monies, if any, shall be distributed; and

WHEREAS, subject to Section 3 of this Ordinance, the City shall accomplish the final closing of the books and records of the Area; and

WHEREAS, in accordance with the provisions of Section 8 of the Act, the City desires to dissolve the special tax allocation fund for the Area (the "Special Fund") and terminate the designation of the Area as a redevelopment project area as of December 31, 2012; now, therefore,

### BE IT ORDAINED BY THE CITY COUNCIL OF THE CITY OF CHICAGO:

Section 1. The above recitals are incorporated herein and made a part hereof.

Section 2. The designation of the Area legally described on <u>Exhibit A</u> attached hereto and otherwise depicted on <u>Exhibit B</u> attached hereto shall be terminated as of December 31, 2012. The list of parcels comprising the Area is attached hereto as Exhibit C.

Section 3. Notwithstanding Section 2 hereof, it is anticipated that the City will continue to receive incremental property taxes for assessment year 2011/collection year 2012. Accordingly, although the designation of the Area is repealed by Section 2 hereof, the City will continue to maintain the Special Fund for the limited purpose of receiving any remaining incremental property taxes for assessment year 2011/collection year 2012. Pursuant to the Act, upon receipt of such taxes, the City shall calculate and declare surplus revenue, and shall return surplus revenue to the Cook County Treasurer in a timely manner for redistribution to the local taxing districts that overlap the Area. Thereupon, the Special Fund shall be considered to be dissolved.

Section 4. The method of calculating and allocating property tax increment by the County of Cook pursuant to the Act for the parcels listed on <u>Exhibit C</u> shall be terminated from and after December 31, 2012.

Section 5. The Commissioner of the Department of Housing and Economic Development (the "Commissioner"), or a designee thereof, is authorized to execute any documents and take any steps necessary to terminate the designation of the Area pursuant to this Ordinance and the Act on behalf of the City, and the previous execution of any documents and the previous taking of any steps necessary to terminate the designation of the Area pursuant to the Act by the Commissioner, or a designee thereof, on behalf of the City are hereby ratified.

Section 6. This Ordinance shall be in full force and effect upon its passage.

Section 7. If any section, paragraph, clause or provision of this Ordinance shall be held invalid, the invalidity of section, paragraph, clause or provision shall not affect any of the other provisions of this Ordinance.

Section 8. All ordinances (including but not limited to the three ordinances identified in the first recital hereof), resolutions or orders, or parts thereof, in conflict with the provisions of this Ordinance are hereby repealed to the extent of their conflict.

#### Exhibit "A".

#### Legal Description.

Lot 1 in Robert Volk's Subdivision according to the plat thereof recorded November 9, 1927 as Document No. 9836413, together with part of Lot 1 in Owners' Division according to the plat thereof recorded March 16, 1926 as Document No. 9208703, together with adjoining streets and alleys, all the west half of the northeast quarter of Section 31, Township 40 North, Range 13, East of the Third Principal Meridian in Cook County, Illinois, described as follows:

beginning at the northeast corner of Lot 24 in Robert Volk's Subdivision aforesaid; thence on an assumed azimuth of 359 degrees, 18 minutes, 07 seconds along the east line of Lot 23 and its northerly extension 174.01 feet to the centerline of Fullerton Avenue; thence on an azimuth of 90 degrees, 00 minutes, 31 seconds along said centerline of Fullerton Avenue 545.56 feet to the west line of the east 50 feet of the west half of the northeast quarter of Section 31 aforesaid; thence on an azimuth of 179 degrees, 18 minutes, 04 seconds along said west line 270.09 feet to a line drawn 10.00 feet south of and parallel with the south face of the brick wall of a one-story brick building on Lot 1 in Owners' Division aforesaid; thence on an azimuth of 270 degrees, 00 minutes, 18 seconds along said line 366.00 feet to the west line of the east 416 feet of the northwest quarter of Section 31 aforesaid; thence on an azimuth of 359 degrees, 18 minutes, 07 seconds along said west line 96.10 feet to the northeast corner of Lot 2 in Robert Volk's Subdivision aforesaid; thence on an azimuth of 270 degrees, 00 minutes, 31 seconds along said north line and its westerly extension 179.56 feet to the point of beginning, containing 2.986 acres of land.

### Exhibit "B".

#### Street Boundary Description Of The Area.

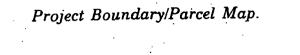
The Area is bounded by West Grand/West Fullerton Avenues on the north, a public alley and private roadway easement on the south, the Chicago, Milwaukee and St. Paul Railroad on the east, and Normandy Avenue on the west. Exhibit B, Area Map (see attached)

4

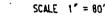


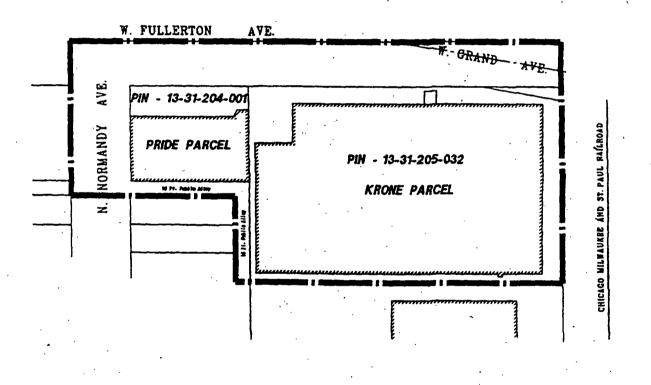
6/10/96

### Exhibit "C".









B SERVICE PROJECT BOLHOURT

# MAP 1

PROJECT BOUNDARY / PARCEL MAP N. NORMANDY AVE. AND W. FULLERTON AVE.

MACKIE	CONSULTA	NTS, INC.
9575 N., HIGGING KOND, SUITE 500, NOSEMONT, U., GODIO Phone 700-696-1400 FAX 700-696-1410		
(JEBIC)G	PLANCES	52HC265
	A AN ANY PROVIDENT	

23100

# Exhibit C, List of Parcels within the Area

5

### 13-31-204-001-0000 13-31-205-032-0000