

Office of the City Clerk



Or2012-702

Office of the City Clerk

City Council Document Tracking Sheet

Meeting Date:

Sponsor(s):

Type:

Title:

Committee(s) Assignment:

11/15/2012

Burns, William D. (4)

Order

Issuance of permits for sign(s)/signboard(s) at 5244 S Lake Park Ave Committee on Zoning, Landmarks and Building Standards

City Council Meeting Date: 11-15-2012 **Committee on Buildings**

(signs)

ORDERED, That the Commissioner of Buildings is hereby directed to

issue a sign permit to: (Contractor's name and address)

Flashtric Signs, Inc., 3434 N. Cicero Avenue, Chicago Illinois 60641

for the erection of a sign / signboard over 24 feet in height and / or over 100

square feet (in area of one face) at: (Business NAME & ADDRESS)

Premises Address for Sign: Current Address for Zoning and Sign Application is 5244 S. Lake Park Avenue. Future Address (per House Certificate and subject building's Building Permit is 5235 South Harper Court)

Business/Tenant Name: University of Chicago

Sign Type: Wall Sign on East Elevation (Application 100464359)

Dimensions: Length 29' Height 5'-10"

Height above grade / roof to top of sign _164'-10"

TOTAL SQUARE FOOT AREA 169 s.f.

Such sign(s) shall comply with all applicable provisions of TITLE 17 of the

Chicago Zoning Ordinance and all other applicable provisions of the Municipal

Code of the City of Chicago governing the construction and maintenance of

outdoor signs, signboards and structures.

Ndh- P- R-

		MEN	T OF	: BI	UII	LDI	N	GS
APPROVAL NUMBER	APPLICATION NUMBER 100464359	ANNUAL FEE	Application work code		DRAWINGS YES			
DATE OF APPLICATION	10/26/2012		TYPE OF SIGN	FLAT OR	вох			
ADDRESS OF SIGN 5244 S LAKE PARK	X AVE, 60615-		LENGTH	^{FT} 29	и 0	HEIGHT	FT 5	וא 10
BUILDING	ORIGINAL PERMIT NUMBER		AREA	sq ft 169		WEIGHT		LBS 875
TYPE OF PERMIT NEW CONSTRUCTION (SIGN)			SIGN HEIGHT ABOVE GRADE/ROOF			ft 159		
PAYER OF ANNUAL INSPECTION HENNESSY, JAMES			SHAPE OF SIGN REGULAR					
1658 E 53RD ST CHICAGO, IL 60615			SIGN WILL READ (LOGO) UNIVERSITY OF CHICAGO					
(773)702-0895								
SIGN MANUFACTURER POBLOCKI			NO. OF LAMPS TOTAL WATTAGE 120					
ADDRESS WHERE SIGN CAN BE SEI	EN PRIOR TO ERECTION		TYPE OF LAMP	OTHER		·		
			NO. OF BALLAST/TH		·		RANSFORMER	
TICKET NUMBER	REINSPECTION CONTROL NUMBER		7 120					
TYPE OF SUPPORT FOR SIGN	BUILDING		CONTRACTOR W	ILL INSTALL		FEEDERS CUSTOMER LE	ADS	
SIGN BOARD SUPPORT MEMBERS	STEEL		Type of switch	KNIFE				
ANNUAL FEE			LOCATION OF SWITCH OUTSIDE SIGN					
CONSTRUCTION FEE 1017 B FEE TOTAL FEE	400.00 Check #	# for Zoning	SIGN LOCATION EAST ELEVATION BUILDING SIGN: TOP LEFT CORNER OF BUILDING FACING LAKE PARK AVE. SET BACK FROM PROPERTY LINE AND IS 159'4" HEIGHT ABOVE GRADE.					
AMOUNT PAID BALANCE DUE	200.00 Check : \$ 200.00	# for DCAP						
The undersigned ce	rtify that the statements in this application are true a	and correct and that all work	done under the proposed p	ermit will conform	to the require	ements of the Chic	ano Municipal	Code
·	······································		Г ————————————————————————————————————		<u> </u>			. <u> </u>

	REG. NO	E93407	BOND NO.	REG. NO	N92382	
ELECT CONTR SUPERIOR ONE ELECTRIC, INC.		ELECTR	SIGN ERECTOR TURK ELECT. SIGN CO.		SIGNER	
ADDRESS			ADDRESS			
756 BURR OAK DR.			3434 N. CICERO AVE			
WESTMONT, IL 60559-			CHICAGO XXX IL, 60641			
SUPER VISOR SIGNATURE			SIGNATURE			

The permit issued on this application will authorize only signs here applied for. If other signs are to be crected they must be covered by additional permits

City of Chicago Rahm Emanuel, Mayor



Department of Buildings

Michael Merchant, Commissioner

٠

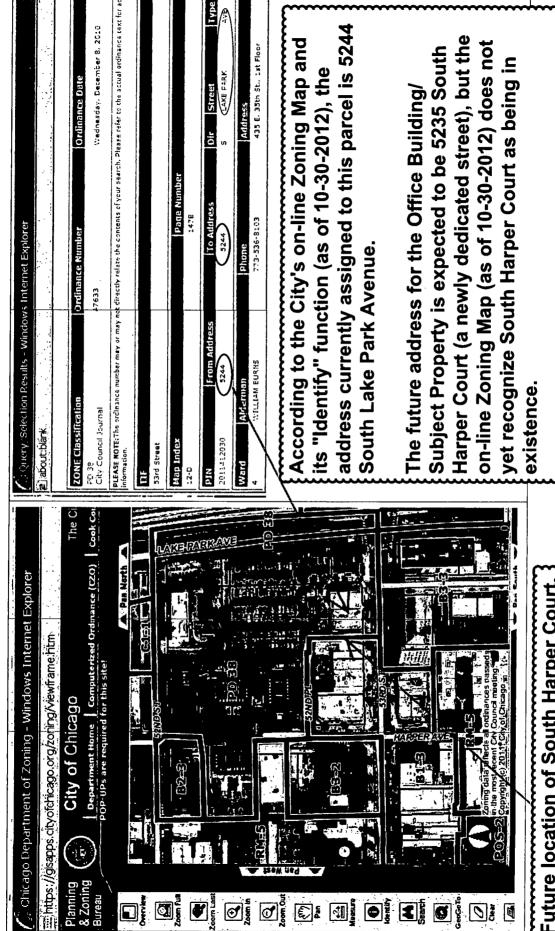
à

TYPE OF BUSINESS PAC COLLEGE Other: UOC		SIGN BOND REQUIRED?	YES		
Name: UNIVERSITY OF CHICAGO		COUNCIL ORDER REQUIRED X YES			
LIC #:					
Renewal Date:		IS SPECIAL PERMISSION REQUIRED FRO	M CHIEF E	LECTRICAL	
Projects Over:		YES			
Y Private Property		IF YES, ATTACH LETTER OF REQUEST			
N Public Way Grant Permit #:	· · · · · · · · · · · · · · · · · · ·				
X Planned Development/Manufacturing PMD/PD#: PD 38 Zoning District: OTHER Other: PD 38		TIME STAMP			
TYPE OF SIGN:					
ADVERTISING X ILLUMINATE MOVEABL	.E				
X BUSINESS					
TOTAL STREET FRONTAGE OF LOT (IN FEET)	,372				
TOTAL AREA OF NEW SIGN (SQ.FT.)	169				
TOTAL AREA OF ALL SIGNS ON LOT (SQ.FT.)	338				
HEIGHT OF SIGN ABOVE GRADE (TO TOP) 164ft	10in				
DISTANCE OF CURB LINE OUTER EDGE (ft)	20	SIGN CLERK		APPROVED FOR PERMIT	
DISTANCE OF STRUCTURE INNER EDGE (ft)	20				
DISTANCE FROM (ft):		REMARKS			
A. PUBLIC PARK (OVER 10 ACRES) 5	,000				
B. EXPRESSWAY (IF LESS THAN 1,000 FT.) 9	,999				
C. RESIDENCE DISTRICT (ADVERTISING SIGNS ONLY)					
IF REPLACEMENT SIGN OR CHANGE OF FACE, WHAT DOES THE EXISTING SIGN READ?					
Original Payee:					
Landmark Hold: Status:					
ZONING (OFFICE USE ONLY)					
	1				

•

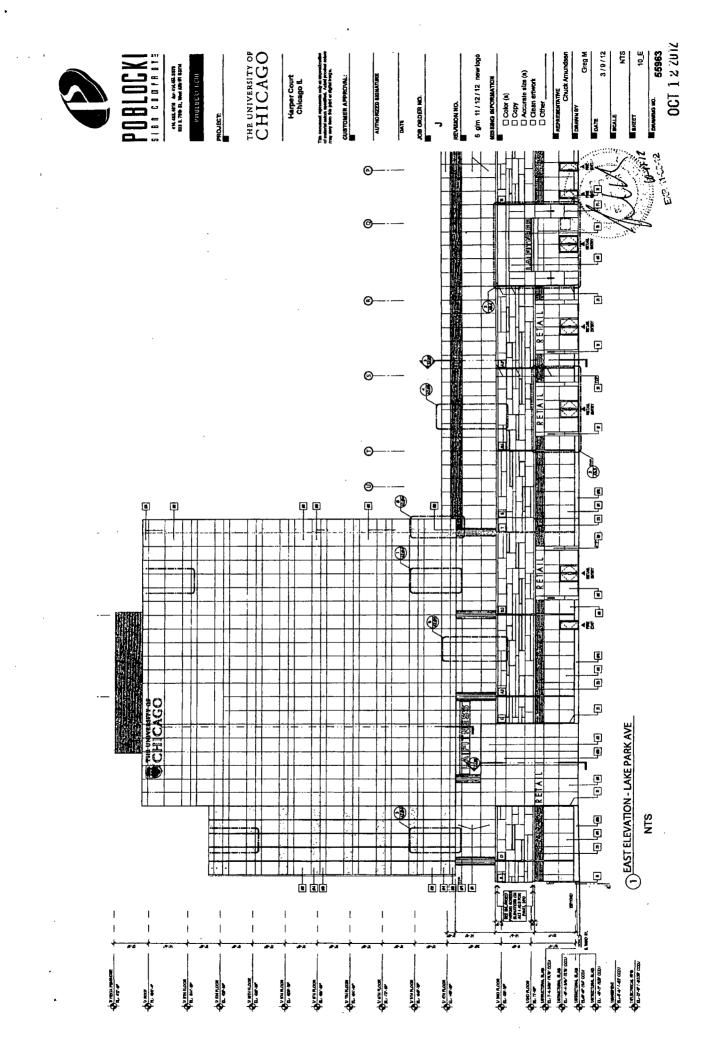
i

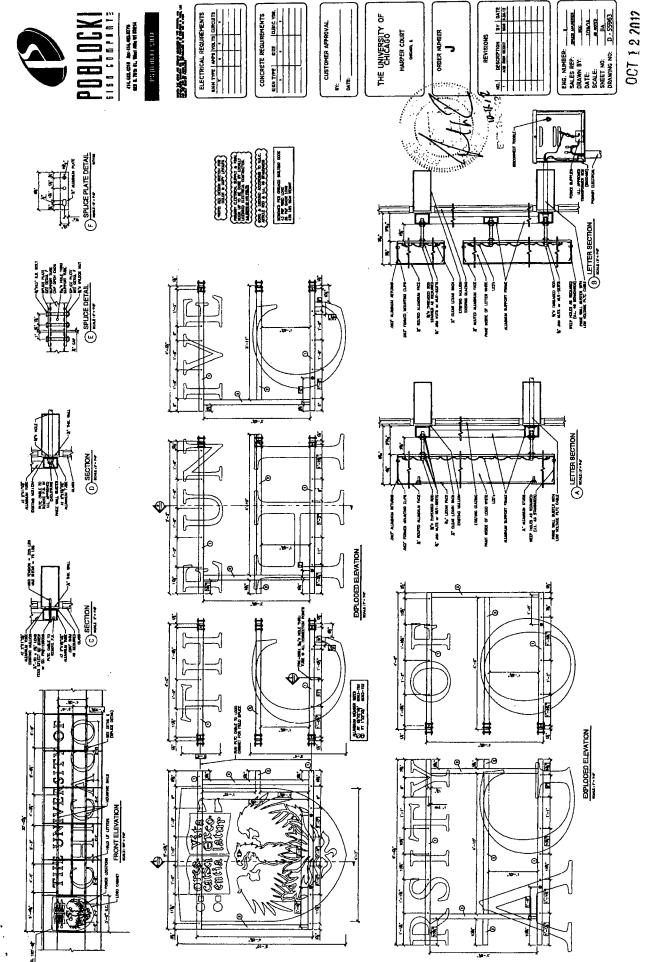
1



Future location of South Harper Court.

4





ł

Ris: ۲:/Drowings/Horper Court/55862_11.dwg Sheat: A Plotted: Sep 26, 2012 - 2:25pm 8y; محدد

:

. | |

