

Office of the City Clerk



Or2012-718

Office of the City Clerk

City Council Document Tracking Sheet

Meeting Date:

12/12/2012

Sponsor(s):

Burns, William D. (4)

Type:

Order

Title:

Issuance of permits for sign(s)/signboard(s) at 5244 S Lake

Park Ave

Committee(s) Assignment:

Committee on Zoning, Landmarks and Building Standards

City Council	
Meeting Date	
Committee on	Buildings

(signs)

	ORDERED, That the Commissioner of Buildings is hereby directed to
issue a	a sign permit to: (Contractor's name and address)
Flasht	tric Signs, Inc., 3434 N. Cicero Avenue, Chicago Illinois 60641
,	
for the	e erection of a sign / signboard over 24 feet in height and / or over 100
•	e feet (in area of one face) at: (Business NAME & ADDRESS)
	iress for Sign: Current Address for Zoning and Sign Application is 5244 S. Lake Park Aver ess (per House Certificate and subject building's Building Permit is 5235 South Harper Co
Busine	ess/Tenant Name: University of Chicago
 	Type: Wall Sign on West Elevation (Application 100464356)
	Dimensions: Length 29' Height 5'-10"
i	Height above grade / roof to top of sign 164'-10"
	TOTAL SQUARE FOOT AREA 169 s.f.
;	Such sign(s) shall comply with all applicable provisions of TITLE 17 of the
Chicag	go Zoning Ordinance and all other applicable provisions of the Municipal
Code o	of the City of Chicago governing the construction and maintenance of
outdoo	or signs, signboards and structures. Alderman. 4th Ward



CITY OF CHICAGO

DEPARTMENT OF BUILDINGS

Sign Permit Application APPROVAL NUMBER APPLICATION NUMBER ANNUAL FEE WORK CODE YES **DRAWINGS** 100464356 ATTACHED Пио DATE OF APPLICATION 10/26/2012 TYPE OF SIGN FLAT OR BOX ADDRESS OF SIGN IN LENGTH HEIGHT 5244 S LAKE PARK AVE, 60615-29 10 ORIGINAL PERMIT NUMBER LBS SO FT WEIGHT ARFA 169 875 TYPE OF PERMIT **NEW CONSTRUCTION (SIGN)** SIGN HEIGHT ABOVE GRADE ROOF 159 PAYER OF ANNIAL INSPECTION HENNESSY, JAMES SHAPE OF SION REGULAR 1658 E 53RD ST CHICAGO, IL 60615 (LOGO) UNIVERSITY OF CHICAGO (773)702-0895 SIGN MANUFACTURER NO OF LAUPS TOTAL WATTAGE POBLOCKI 1 120 ADDRESS WHERE SIGN CAN BE SHEN PRIOR TO ERECTION OTHER TYPE OF LAMP NO OF PALLAST/TRANSFORMERS INPUT OF TRANSFORMERS 7 120 TICKET NU! BER REINSPECTION CONTROL NUMBER 0 FEEDERS CONTRACTOR WILL INSTALL TYPE OF SUPPORT FOR SIGN BUILDING CUSTOMER LEADS SIGN BOARD SUPPORT MEMBERS STEEL TYPE OF SWITCH KNIFE ANNUAL FEE LOCATION OF SWITCH **OUTSIDE SIGN** CONSTRUCTION FEE 400.00 SIGN LOCATION Check # for Zoning 1017 B FEE WEST ELEVATION BUILDING SIGN: TOP RIGHT CORNER 400.00 TOTAL FEE OF BUILDING FACING HARPER AVE. SET BACK FROM 200.00 AMOUNT PAID Check # for DCAP PROPERTY LINE AND IS 159'4" HEIGHT ABOVE GRADE. \$ 200.00 **BALANCE DUE** The undersigned certify that the statements in this application are true and correct and that all work done under the proposed permit will conform to the requirements of the Chicago Municipal Code

	REG NO.	E93407	BOND. NO	REG NO.	N92382
ELECT CONTR SUPERIOR ONE ELECTRIC, INC.		ELECTR	SIGNERECTOR TURK ELECT. SIGN CO.		SIGNER
ADORESS			ADDRESS		
756 BURR OAK DR.		İ	3434 N. CICERO AVE		
WESTMONT, IL 60559-			CHICAGO XXX IL, 60641		
SUPERVISOR SIGNATURE			SIGNATURE		

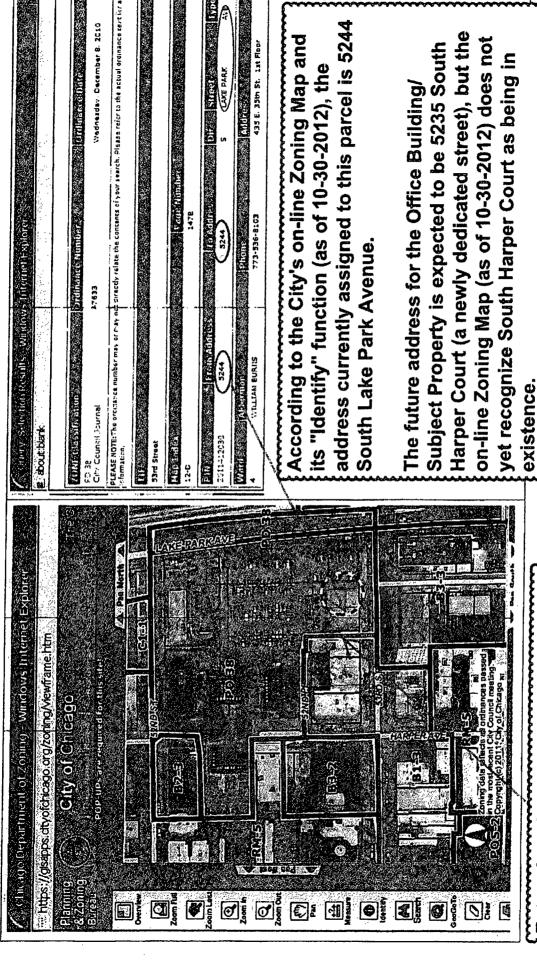
The permit issued on this application will authorize only signs here applied for. If other signs are to be erected they must be covered by additional permits

City of Chicago Rahm Emanuel, Mayor

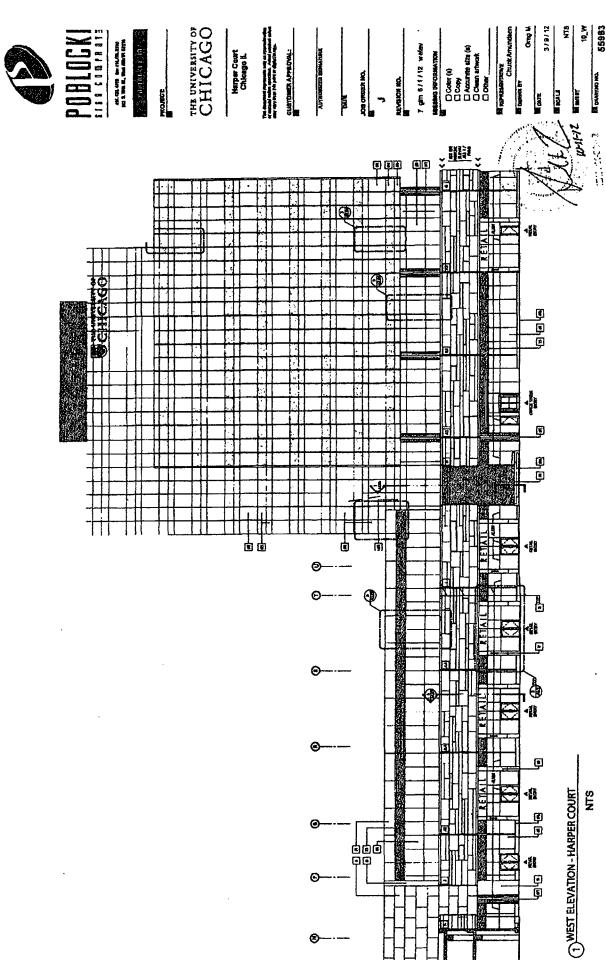


Department of Buildings
Michael Merchant, Commissioner

TYPE OF BUSINESS	SIGN BÓND RÉQUIRED?	3
PAC COLLEGE Other: UOC Name: UNIVERSITY OF CHICAGO	COUNCIL ORDER REQUIRED X YES	}
LIC#:	IS SPECIAL PERMISSION REQUIRED FROM CHIEF	FI FCTRICAL
Renewal Date:	YES	BUCCINCAL
Projects Over: Y Private Property		
N Public Way Grant Permit #:	IF YES, ATTACH LETTER OF REQUEST	
X Planned Development/Manufacturing PMD/PD# PD 38	TIME STAMP	
Zoning District: OTHER Other: PD 38 TYPE OF SIGN:	4	
ADVERTISING X ILLUMINATE MOVEABLE		
X BUSINESS FLASHING		
TOTAL STREET FRONTAGE OF LOT (IN FEET) 1,372]	
TOTAL AREA OF NEW SIGN (SQ.FT.) 169		
220		
TOTAL AREA OF ALL SIGNS ON LOT (SQ.FT.) 338	1	
HEIGHT OF SIGN ABOVE GRADE (TO TOP) 164ft 10in		
DISTANCE OF CURB LINE OUTER EDGE (ft) 20	SIGN CLERK	APPROVED FOR PERMIT
DISTANCE OF STRUCTURE INNER EDGE (#) 20		
DISTANCE FROM (ft):	REMARKS	
A. PUBLIC PARK (OVER 10 ACRES) 5,000		
B. EXPRESSWAY (IF LESS THAN 1,000 FT.) 9,999		
C. RESIDENCE DISTRICT (ADVERTISING SIGNS ONLY)		
IF REPLACEMENT SIGN OR CHANGE OF FACE, WHAT DOES THE EXISTING SIGN		
read?	·	
Original Payee:		
Landmark Hold: Status:		
ZONING (OFFICE USE ONLY)		

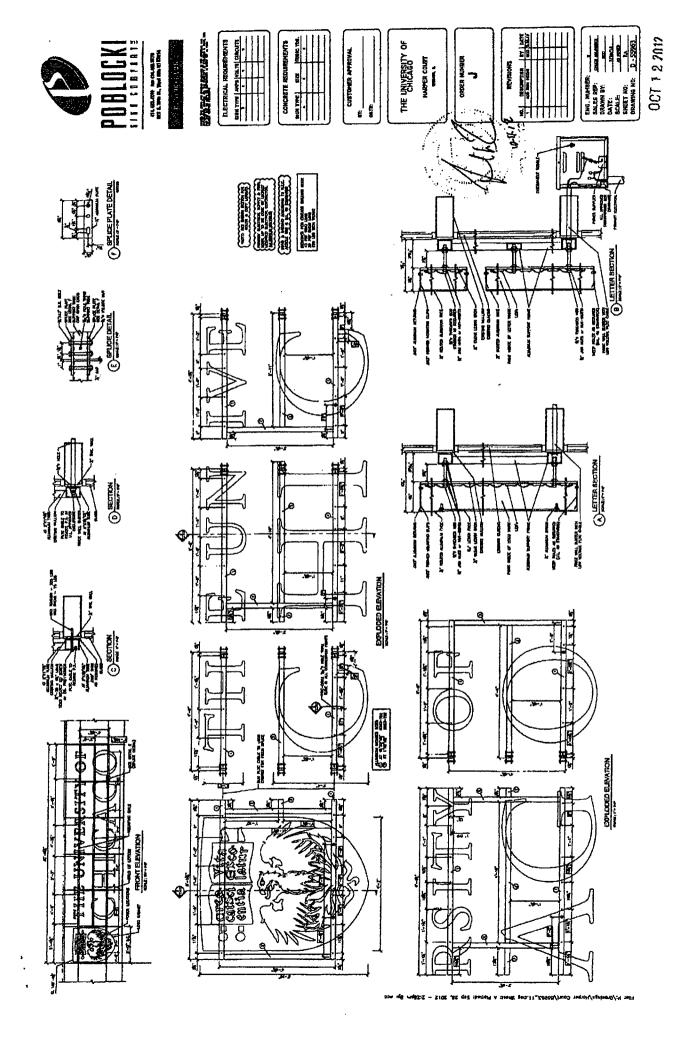


Future location of South Harper Court. §



ļ

3



CTTY OF CHICAGO DEPARTMENT OF ZONING AND LAND USE PLANNING SIGN SITE PLAN

(ALL INFORMATION MUST BE COMPLETED AND LEGIBLE)

one Address: 52 99 S. Lake Mark the (Mouse # Cort. 52 35	S. Harper Cr.) 1 of 2 applications
Sign Company: Flashone Inc. div. al Tunk Flectur Sign Rep Name:	
Phone (773) 736 - 9300 EXT (Below: Building, streets	and location of sign on lot or structure)
ZONE PD 38 North	
West SUBAREA B SUBAREA B SUBAREA A	MEST ELEVATION- Private property lingsign Channel letter LED Sign SET BACK FROM Property line. 159' above greate Rest
South	
SIGN USE: Bus. ID (On-premise) TYPE OF SIGN: Flat Wall	SIGN CHARACTERISTICS: Non-Illuminated
Business Lice. # Freestanding Awning Awning Advertising (Off-premise) Marquee High Rise Building Projecting Private Projecting Public Wey	Illuminated Changing Image Video Display Fleshing
Advertising (Off-premise)	Video Display
High Rise Building	Flashing
Projecting Private	
TERMINE TITES	DISTANCE FROM:
New Construction Public Way Use -Permit # Change of Face	Curb Line: 20'
Previous Permit #	Expressway, Toll Roads
	or Major Route
	(n/a if over 1000 ft) 9399
TOTAL SQUARE FOOTAGE:	Park (over 10 acres) 5000
Square footage of this proposed sign /69:	Residential Zone <u>N/A.</u> Existing Off-premise on
Gross area of all proposed signs3.38	same side of street:
Area of all existing signs (not including proposed) on Zoning Lot	State of State
(not notations by abanda) or same	,
Signature:	Date: 10.31.12.
(Revised 4/10)	.