City Council
Meeting Date
Committee on Buildings

(signs)

ORDERED, That the Commissioner of Buildings is hereby directed to issue a sign permit to: (Contractor's name and address)

Flashtric Signs, Inc., 3434 N. Cicero Avenue, Chicago Illinois 60641

for the erection of a sign / signboard over 24 feet in height and / or over 100

square feet (in area of one face) at: (Business NAME & ADDRESS)

Premises Address for Sign: Current Address for Zoning and Sign Application is 5244 S. Lake Park Avenue. Future Address (per House Certificate and subject building's Building Permit is 5235 South Harper Court)

Business/Tenant Name: University of Chicago

Sign Type: Wall Sign on West Elevation (Application 100464356)

Dimensions: Length _29] _____ Height 5'-10" ____

Height above grade / roof to top of sign

164'-10" TOTAL SQUARE FOOT AREA 169 s -f-

Such sign(s) shall comply with all applicable provisions of TITLE 17 of the Chicago Zoning Ordinance and all other applicable provisions of the Municipal Code of the City of Chicago governing the construction and maintenance of outdoor signs, signboards

Alderman, 4th Ward



Sign Permit Applienlion

WORK APPLICATION APPROVAL ANNUAL FEE DRAWIN

NUMBER GS 100464356 ATTACH

ED □ YES NO

TV TAI WATT

DATK OF TTPF.OFSIGN FLAT 10/26/2012 OR BOX

ADDRESS Of SIGN FT 29

5244 S LAKE PARK AVE, 60615-IN 0

FT 5 IN 10

PERMIT OKIGINAL SQ FT LBS 169 875

CONSTRUCTION TYPEOFPRRMIT 159 (SIGN)

PAYER OF ANNUAL INSPECTION HENNESSY, JAMES I658E53RDST CHICAGO.IL 60615 (773)702-0895

I SION HEIGHTABOVE GRJDF. ROOK

SHAPE OF 310V REGULAR

SION > ILL READ

TOTAL FEE

(LOGO) UNIVERSITY OF CHICAGO

SKIN MANUFACTURER

POBLOCKI «JE ADDRESS VIIERK SIGN CAN nu SHKH PRIOR

120 TO ERECTION

TYPE OF LAMP OTHER

INPUT OF

OFBULAST/TRANSFORMER TICKET RHNSPRCTION CONTROL TRANSFORMER s 7

s 120

|N| FEEDERS CONTRACTOR WILL TYPE OF SUPPORT FOR SION BUILDING I YI CUSTOMER LEADS

SION BOARD SUPPORT MEMBERS **STEEL** TYPE OF **KNIFE**

PROPERTY LINE AND IS 159T HEIGHT ABOVE ANNUAL FEE

GRADE. CONSTRUCTION

Check # for Zonine FEE 1017BFEE

400.00

200.00 Check tf for DCAP AMOUNT PAID

S 200.00 BALANCE DUE

LOCATIONOFSWITCII OUTSIDE SIGN

SIGN LOCATION

WEST ELEVATION BUILDING SIGN: TOP RIGHT CORNER OF BUILDING FACING HARPER AVE. SET BACK FROM The undvniencd c*rtifv that ihe stitementa in this aoolicttion are true and Corrett ind that all work done under the orooosed oermil will conform to the reouirtmenu of the Chicwo Municioal Code

E93407 N92382

TURK ELECT. SIGN

ELECT CONTR

SUPERIOR ONE ELECTRIC,

ELECTR

SIGNER

INC.

ADDRESS

756 BURR OAK DR.

WESTMONT, IL 60559-

SIGN ERECTOR

3434 N. CICERO AVE CHICAGO XXX IL, 60641

CO.

SUPERVISOR SIGNATURE

The permit issued on this application will authorize only signs bere applied for. If other signs ire to be erected they must be covered by idditionel permits

City of Chicago

Rahm Emanuel.

Mayor



Department of Buildings Michael Merchant, Commissioner

ESJPERM_APP_WEB RD060211 AP#:100464356

Page 1 of2

TYPE OF BUSINESS INIPublic Way_ Grant Permit«: PAC COLLEGE Other: UOC SIGN BOND REQUIRED? Nome: UNIVERSITY OF COUNCIL ORDER REQUIRED CHICAGO LIC#: Renewal Date: IS SPECIAL PERMISSION REQUIRED FROM CHIEF Projects Over: ELECTRICAL □YES fY|Private Property IF YES, ATTACH LETTER OF REQUEST fx]Planned Development/Manufacturing PMD/PD#: TIME STAMP PD 38 Zoning District: OTHER YES Other: PD 38 ____ TYPE OF SIGN: □ IXI YES ADVERTISING [xl ILLUMINATE Ixl BUSINESS MOVEABLE I | FLASHING 1,37 TOTAL STREET FRONTAGE OF LOT {IN TOTAL AREA OF NEW SIGN 16 (SQ.FT.) 33 TOTAL AREA OF ALL SIGNS ON LOT (SQ.FT.) 164ft 10in HEIGHT OF SIGN ABOVE GRADE (TO SIGN APPROVED FOR PERMIT 2 DISTANCE OF CURB LINE OUTER EDGE 2 (ft) DISTANCE OF STRUCTURE INNER EDGE (ft) REMARK DISTANCE FROM (ft): 5,000 A. PUBLIC PARK (OVER 10 ACRES) 9,99 B. EXPRESSWAY (IF LESS THAN 1,000 FT.) C. RESIDENCE DISTRICT (ADVERTISING SIGNS ONLY) IF REPLACEMENT SIGN OR CHANGE OF FACE, WHAT DOES THE EXISTING SIGN RE AD? Original Payee:

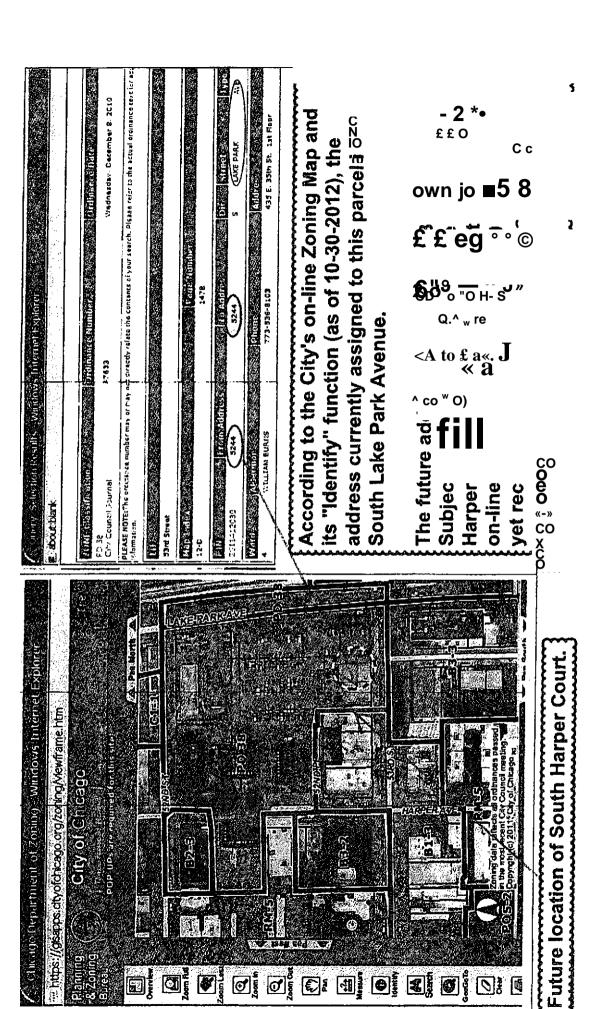
Landmark Hold:

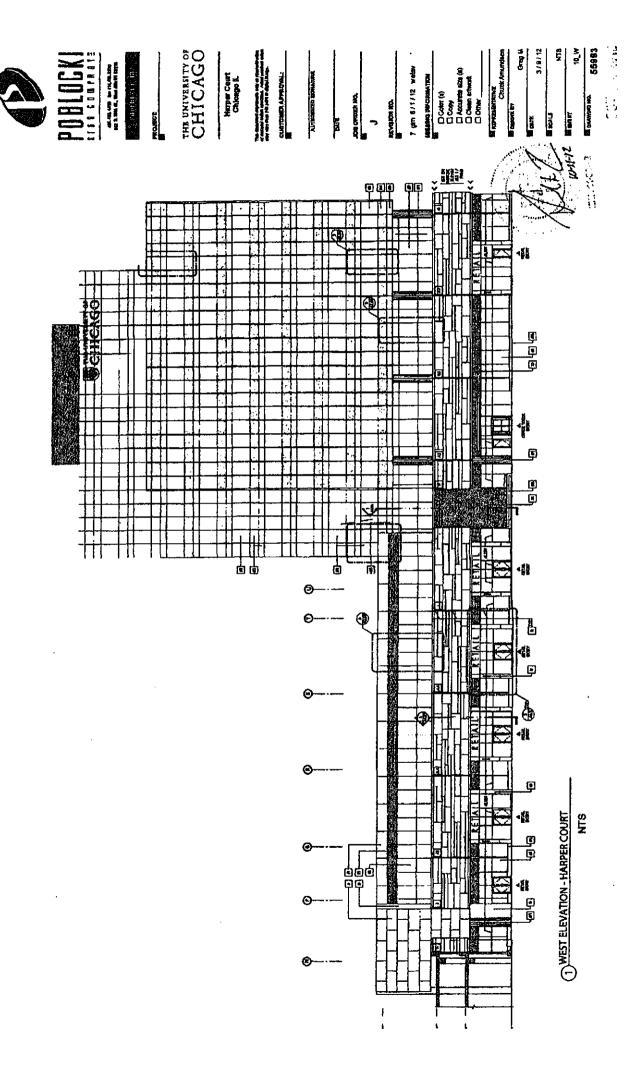
ZONING (OFFICE USE ONLY)

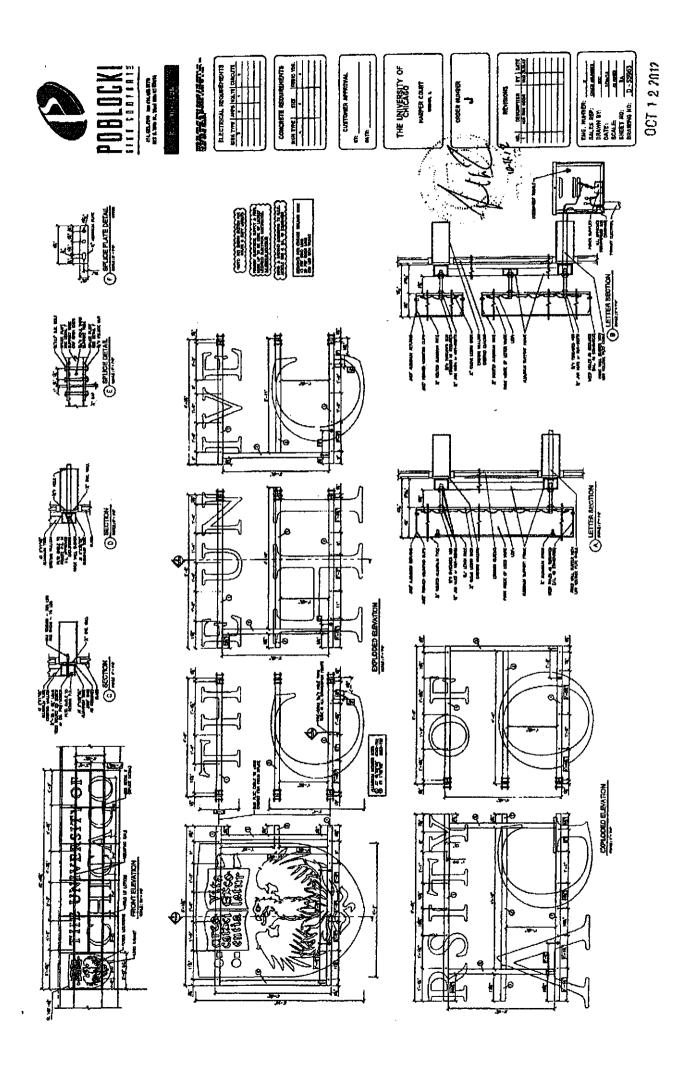
Q Status:

AP #:100464356 Page 2 of2

ES_PERM_APP_WEB RD060211







CITY OF CHICAGO DEPARTMENT OF ZONING AND LAND USE PLANNING

SIGN SITE PLAN (ALL INFORMATION MUST BE COMPLETED AND LEGIBLE)

Site Address:	S. t«h> frr-lc fhe tgosefe^.	. sx>	*•	toS y_ of applications	
Sign Company:	W. A»N d^A vw-w,-^Rep	Name:	font&U		
Phone	ZONE PD 38 (7)	73)*73£	- 3fl£>	EXT	
West	SUBAREA C. SUBARE		BAREA A	weir Ei^*rw*> Nortfi <	
 S	outh				
SIGN USE:	TYPE OF SIGN:		SIGN	ſ	
Bus. ID	9~ Flat Wafl			RACTERISTICS:	
(On-premise)	Freestanding			IUuxoinated □	
Advertising (Off-pre	Awning Marquee		IUum	ninated	
	mgn Risc Dunning			ging Image □	
PERMIT TYPE: Way	iecting Private Projecting Public Public Way Use -Permit #		Video	1 0	
New	Tuble way esc Termin		Flash	ing □	
Construction $_{\square}$					
Change of Face			DIST	ANCE	
Dunning Dannit TOTAL COLLABE				FROM: Curb	
<u>TOTAL SQUARE</u> FOOTAGE: Square footage of this			Line:		
proposed sign f 6,1 Gross area of all				essway, Toll Roads or	
proposed signs ,33ft Area of all existing				Major Route (n/a if over	
signs, (not including proposed) on Zoning				1000 ft) <wi (over="" 10="" 5cr&e="" acres)="" park=""> Residential</wi>	
Lot 0				jaL. Existing	
				remise on same side of	
			street		
Signature				Pate,	

(Revised 4/10)