

Office of the City Clerk



Or2012-734

Office of the City Clerk

City Council Document Tracking Sheet

Meeting Date: 12/12/2012

Sponsor(s): Moreno, Proco Joe (1)

Type: Order

Title: Issuance of permits for sign(s)/signboard(s) at 1708 N

Ashland Ave

Committee(s) Assignment: Committee on Zoning, Landmarks and Building Standards

Committee on Zoning, Landmarks & Building Standards

ORDERED, That the Commissioner of Buildings is hereby directed to issue a sign permit to:

Hunzinger Williams, Inc.

27W982 Commercial Avenue

Lake Barrington, IL 60010

for the erection of a sign / signboard over 24 feet in height and / or over 100 square feet (in area of one face) at:

1708 N. Ashland Avenue

Dimensions: Length 24'4"; Height 6'0"

Height above grade /roof to top of sign 15' 0"

TOTAL SQUARE FOOT AREA 146 sq. ft.

Such sign(s) shall comply with all applicable provisions of TITLE 17 of the Chicago Zoning Ordinance and all other applicable provisions of the Municipal Code of the City of Chicago governing the construction and maintenance of outdoor signs, signboards and structures.

Proco Joe Moreno Alderman, 1st Ward

				. •
Sign F	'ermi	tΑn	\mathbf{m}	ation
الملك			42443	

	51	gn Permit A	уррнеан	on				
APPROVAL NUMBER	APPLICATION NUMBER	ANNUAL FEE	W	ORK CODE		DRAWII ATTACI	100	YES NO
DATE OF APPLICATION	02/28/2012	,	TYPE OF SIGN	AWNIN	G			
ADDRESS OF SIGN 1708 N ASHLAND AV	⁷ E, 60622-		LENGTH	гт. 24	. IN.	HEIGHT	FT. 6	. IN 0
BUILINING	ORIGINAL PERMIT NUMBER	•	AREA	sq. ft. 146		WEIGHT		LBS. 8 0
TYPE OF PERMIT NEW CONS	STRUCTION (SIGN)		SIGN HEIGHT ABO	VE GRADE/ROOF	= .			FT. 9
PAYER OF ANNUAL INSPECTION FORD, LEE		5	HAPE OF SIGN R	EGULAR				
27W982 COMMERCIAL LAKE BARRINGTON, II			SIGN WILL READ PLAYERS SPO	DTS CDOL	D WWW	DI AVEDÇÇ	DODTS NI	err
(847)381-1878			FLATEKS SFO			rla i ekss	FOR I S. NI	
SIGN MANUFACTURER HUNZINGER WILLIAMS	SINC		NO. OF LAMPS			TOTAL WATTA	GE.	
ADDRESS WHERE SIGN CAN BE SEEN				0 .		<u>L</u>	.	
		,	TYPE OF LAMP				_	
TICKET NUMBER RE	INSPECTION CONTROL NUMBER		NO. OF BALLASTA	TRANSFORMERS		INPUT OF T	RANSFORMERS	
0			4			FEEDERS	<u></u>	
TYPE OF SUPPORT FOR SIGN A	WNINGS		CONTRACTOR	WILL INSTALL		_	ADS	
SIGN BOARD SUPPORT MEMBERS	STEEL		TYPE OF SWITCH					
ANNUAL FEE	·	1	OCATION OF SWITCH					
CONSTRUCTION FEE	400.00 Check	THINT/ANING LILL	SIGN LOCATION					
1017 B FEE TOTAL FEE	400.00		INSTALL (1)? WITH EXIST					
AMOUNT PAID		x # for DCAP	4		122)1112			•
BALANCE DUE	\$ 200.00		÷					į
The undersioned carrie	to that the atatements in this unalisation are too	a and correct and that all such d	one under the neonone	I narmit will conf	nom to the recuir	ements of the Chi		Code
	REG. NO		BOND. NO.			REG. NO.	N9:	3993
ELECT CONTR			SIGN ERLECTOR HUNZINGER	-WILLIAMS	5		SIC	INER
ADDRESS			ADDRESS 27W982 COM	MERCIAL				
,			LAKE BARRI	NGTON IL,	60010			
SUPERVISOR SIGNATURE			SIGNATURE	7)		

The permit issued on this application will authorize only signs here applied for. If other signs are to be erected they must be covered by additional permits

City of Chicago Rahm Emanuel, Mayor



Department of Buildings Michael Merchant, Commissioner

TYPE OF BUSINESS	SIGN BOND REQUIRED?
COM ENTERTAIN Other: Name: PLAYERS SPORTS GROUP	COUNCIL ORDER REQUIRED X YES
LIC#:	
Renewal Date:	IS SPECIAL PERMISSION REQUIRED FROM CHIEF ELECTRICAL
Projects Over:	YES
N Private Property Y Public Way Grant Permit #: 1099815	IF YES, ATTACH LETTER OF REQUEST
Planned Development/Manufacturing PMD/PD#:	TIME STAMP
Zoning District: C1 Other: NA	'
TYPE OF SIGN:	
ADVERTISING LLUMINATE MOVEABLE	
X BUSINESS FLASHING TOTAL STREET FRONTAGE OF LOT (IN FEET) 25	
TOTAL STREET FRONTAGE OF LOT (IN FEET) 25	C
TOTAL AREA OF NEW SIGN (SQ.FT.)	146 52 Ft
TOTAL AREA OF ALL SIGNS ON LOT (SQ.FT.) 3	8) J.
HEIGHT OF SIGN ABOVE GRADE (TO TOP) 15ft 0jn	,
DISTANCE OF CURB LINE OUTER EDGE (ft) 10	SIGN CLERK · APPROVED FOR PERMIT
DISTANCE OF STRUCTURE INNER EDGE (ft) 14	
DISTANCE FROM (ft):	REMARKS
A. PUBLIC PARK (OVER 10 ACRES)	
B. EXPRESSWAY (IF LESS THAN 1,000 FT.)	PROVE
C. RESIDENCE DISTRICT (ADVERTISING SIGNS ONLY)	SEP 2 4 2012
IF REPLACEMENT SIGN OR CHANGE OF FACE, WHAT DOES THE EXISTING SIGN	2
READ?	CWay Use
	• •
Original Payee:	
Landmark Hold: Status:	
ZONING (OFFICE USE ONLY)	۵
the state of the s	,
TO CONFORMS	
CONFORMS TO ZONING ORDINANCE This Approval of Application for signs shall not be held to permit or be an approval of any violation of the provisions.	
NOV 24 2012 AN-	
V	
of the Chicago Zoning Ordinance, or any other requirements of the Municiple Code of the City of Chicago ZONING ADMINISTRATOR	

CITY OF CHICAGO DEPARTMENT OF ZONING AND LAND USE PLANNING SIGN SITE PLAN


(ALL INFORMATION MUST BE COMPLETED AND LEGIBLE)

Site Address: 1708	N.	Ashland			ion
Sign Company: HUNZIN	ger U	Villiams, INC.	_ Rep Name:_	Lee Ford	
Phone (947) 381 -	1992	EXT (Below: Bu	ilding, streets a	nd location of sign on lot or structure	e)
West				ASHLAND AVE	l'ast
				WABANSIA	
SIGN USE: Bus. ID (On-premise) Business Lice. # 33&2()		TYPE OF SIGN: Flat Wall Freestanding Awning		SIGN CHARACTERISTICS: Non- Illuminated Illuminated Changing Image	
Advertising (Off-premise)		Marquee High Rise Building Projecting Private		Video Display Flashing	
PERMIT TYPE: New Construction		Projecting Public Way Public Way Use -Permit #	U	DISTANCE FROM:	
Change of Face Previous Permit #		1099815		Curb Line: 10'-2" Expressway, Toll Roads or Major Route	
TOTAL SQUARE FOOT Square footage of this prop Gross area of all proposed Area of all existing signs (not including proposed) of	osed signs	In 100 sq. ft 118 sq. ft Lot No other signs other than those on Awning		(n/a if over 1000 ft) Park (over 10 acres) Residential Zone Existing Off-premise on same side of street:	
Signature :				Date:	
(Revised 4/10)			_		

Players Sports Group

www.htayers Sports net





PUBLIC WAY USE UNIT: PERMIT INFORMATION SHEET

02/21/2012 - Stan Adams

DBA Name

PLAYER SPORTS AND SOCIAL GROUP, INC

Location

1708 N. ASHLAND AVE.

Zip Code

60622

Account Number

338211

Site Number

2

Area

PERMIT

Permit Type

AWN

Permit Number


1099815

Cive Number TO SIGN CONTRACTOR

Next steps: Department of Buildings - Permit process for signs

Your Public Way Use permit number is shown above. This number is to be used for each item on your DOB application and is needed for the Buildings (DOB) online sign application located @ www.cityofchicago.org/buildings. All signs, canopies, banners, marquees and awnings require a buildings permit. Only a licensed sign erector may apply for the Buildings permit online. The Buildings permit application will ask for the Public Way Use permit number supplied above. For additional information please contact the Buildings Department at (312) 744-3400.

Please return the completed Public Way Use application to City Hall - 121 N. LaSalle Street, Chicago, IL 60602 Room 800. The completed application package must include a copy of the completed DOB application and the Public Way Use application. The Public Way Use application must contain the Alderman's signature, site plans on 8 1/2 X 11 paper, photos of the item(s), the signed Acceptance letter and a copy of the insurance certificate. For additional information please contact BACP at (312)-74-GOBIZ (312-744-6249).



Account - # 338211

APPLICATION TO USE THE PUBLIC RIGHT OF WAY



	ANT INFORMATION	
LEGAL NAME	OF ENTITY: Players Sports + Social Group Dic.	
PERMIT MAIL	ING ADDRESS: 3619 N. Achdend	
CITY: (A;	(49) STATE: 2L ZP: 60613	
PHONE: 773	ASON: Gary Hason TITLE: president	
	528-1999 FAX: 773-528-1765 E-MAIL: garye playerssx	1475.1
	TY OWNER INFORMATION	
THOI LI	A CANALIST ON THE CONTROL OF THE CON	
NAME: Ha	29 Aupenties	
CITY: Uhs		
	the state of the s	
USE OF	THE PUBLIC WAY	
	oposed or existing use(s) below, and complete the worksheet on page 3.	
Use only o	one application for all public way use type.	
Ť		:
TYPE	HOW MANY? BUILDING ADDRESS	オつ
できる中でか	1 1708 N. Ashland Ava Chicago 606	ے کے
		~~
	relationship to surrounding right-of-way. All measurements must be indicated. e' items require a \$50 application fee. Please remit with application.	
2. "No Foo" its	•	
	ems are listed in the price list on page 4.	
5) The prints s	•	ers,
5: The prints a light poles, a	ems are listed in the price list on page 4. should also accurately depict the location of the property line and public facilities (met sidewalks). NT CERTIFICATION	
5: The prints a light poles, a APPLICAL hereby certify	ems are listed in the price list on page 4. should also accurately depict the location of the property line and public facilities (met sidewalks). NT CERTIFICATION y that all statements made as part of the application, and the attachments hereign.	
5: The prints a light poles, a APPLICAL hereby certify	ems are listed in the price list on page 4. should also accurately depict the location of the property line and public facilities (met sidewalks). NT CERTIFICATION y that all statements made as part of the application, and the attachments hereichest of my knowledge and belief.	
5: The prints a light poles, a APPLICAL I hereby certify are inue to the	ems are listed in the price list on page 4. should also accurately depict the location of the property line and public facilities (met sidewalks). NT CERTIFICATION y that all statements made as part of the application, and the attachments hereichest of my knowledge and belief. TITLE: Mandand	
5. The prints a light poles, a APPLICAL thereby certify are icue to the	ems are listed in the price list on page 4. should also accurately depict the location of the property line and public facilities (met sidewalks). NT CERTIFICATION y that all statements made as part of the application, and the attachments hereichest of my knowledge and belief.	
5. The prints a light poles, a APPLICAL I hereby certify are in the print of the prints of the print	ems are listed in the price list on page 4. should also accurately depict the location of the property line and public facilities (met sidewalks). NT CERTIFICATION y that all statements made as part of the application, and the attachments hereichest of my knowledge and belief. TITLE: Mendand AUSEBORITY NUMBER:	
5. The prints a significant poles, a APPLICAL I hereby certify are frue to the BC FEINTO SOF	ems are listed in the price list on page 4. should also accurately depict the location of the property line and public facilities (met sidewalks). NT CERTIFICATION y that all statements made as part of the application, and the attachments hereichest of my knowledge and belief. TITLE: Mandand	
5: The prints is significant poles. APPLICAL I hereby certify are incertify are incertified to the poles. ALDERMA As part of this as	ems are listed in the price list on page 4. should also accurately depict the location of the property line and public facilities (met sidewalks). NT CERTIFICATION y that all statements made as part of the application, and the attachments hereichest of my knowledge and belief. TITLE: Mendand AUSEBORITY NUMBER:	
5. The prints is light poles, and	ems are listed in the price list on page 4. should also accurately depict the location of the property line and public facilities (met sidewalks). NT CERTIFICATION y that all statements made as part of the application, and the attachments hereix best of my knowledge and belief. TITLE: Mushband AN'S APPROVAL application process, you are required to notify/obtain approval from the Alderman your proposed use of the public way is located.	
5: The prints is significant poles. APPLICAL I hereby certify are incertify are incertified to the poles. ALDERMA As part of this as	ems are listed in the price list on page 4. should also accurately depict the location of the property line and public facilities (met sidewalks). NT CERTIFICATION y that all statements made as part of the application, and the attachments hereix best of my knowledge and belief. TITLE: Mushband AN'S APPROVAL application process, you are required to notify/obtain approval from the Alderman your proposed use of the public way is located.	



City of Chicago | Department of Business Affairs and Consumer Protection | Public Way Use Unit Business Atstrance Center | City Hall, Room 800 | 121 North LaSalle Street | Chicago, Illinois 60502

and the second s

. .

ing and the control of the control o

; · :

í

in the second of the second of

APPLICATION TO USE THE PUBLIC RIGHT OF WAY



APPLICATION WORKSHEET

- **▼** For use by NEW APPLICANTS ONLY.
- 8 For renewals obtain form from City Hall, 121 N. LaSalle St., Rm. 800 or call (312) 74 GOBIZ (744-6249)

DIMENSIONS OF PUBLIC WAY USE WORKSHEET

Use for all public way encroachments except canoples, signs (including marquees) and sidewalk cafés.

Complete the worksheet for use of the public way and indicate all applicable measurements.

Exact Street (i.e. S. State St.)	Quantity	Length	Width	Depth	Height	Height below or above grade	Is this an Existing Public Way Use (Y/N)
1708 N Ashland Ave.	l		24'-5"	4'-0	6-0'	8-15"	2
				•			
		· · · · · · · · · · · · · · · · · · ·					

Describe in detail how the public way is to be used together will	
11) Awning over Building Fr	astage - Faces east
AWNING Prajects 4'-0" Fr	
·	

YEAR' BUILDING WAS CONSTRUCTED: * Buildings built before 1923 must provide documentation.

NOTE: Pursuant to section 2-154-030 of the Municipal Code of the City of Chicago the Corporation Counsel of the City of Chicago may require any such additional information from any applicant to achieve full disclosure relevant to the request for action by the City Council or other city agency. Pursuant to section 2-154-020 of the Municipal code of the City of Chicago any material change in the information required above must be provided by supplementing this statement at any time up to the time the City Council or any city agency takes action on the application.



and the state of grafication (i.e. case with the control of the company of the control of the case we contain the case of the case The month of the second of the control of the second of the control of the contro THE STREET TO SEE THE SECOND

APPLICATION CHECKLIST (continued)



Acceptance Letter

ACCEPTANCE OF GRANT OF PRIVILEGE PERMIT TERMS

I hereby understand and accept the terms and conditions relative to the Issuance of the permit, and by signing below, I acknowledge the receipt of a copy of the Municipal Code of Chicago's 10-28 and 13-20 regulations, as well as all the additional requirements promulgated herein:

I understand it shall be my duty as the permit holder, and as a condition of the permit, to:

- 1. Comply with all the requirements defined within Chicago's Municipal Code, the Rules and Regulations, as well as the requirements promulgated herein;
- 2. Upon the passage of the permit ordinance at City Council, pay the non-refundable applicable Grant of Privilege annual permit fee.
- Upon the submission of the permit application the applicant shall furnish the certificate of insurance; and.
- Resolve all Account Holds since failure to do so will prevent the processing of this permit application;
- 5. Install or maintain the grant of privilege after the issuance of the permit by the Commissioner of Business Affairs and Consumer Protection;
- · I hereby agree to accept the terms and conditions relative to issuance of the permit.
- I agree to renew the Certificate of Insurance at least 10 days prior to expiration of the policy.
- I understand that if the item or items are not constructed/maintained the permit fees will not be refunded.


i understand that failure to adhere to all conditions imposed in the permit may result in revocation

of the permit. DATE: SIGNATUR PRINT NA

ACCOUNT: 3382()		SITE#
LEGAL NAME OF ENTITY: Player	is Sports & Social	Group, INC
BUSINESS HAME (DBA): Player	s sports	
BUSINESS LA CATION ADDRESS: \	708 N. Ashland	
CITY: Chicago	STATE: Illinois	- ZIP CODE: 60622
BUSINESS PHONE: 773- 526	2-1999	
E-MAIL: gary 2 Players	sports, net	PERMIT TYPE: Building



Department of Business Affairs and Consumer Protection (BACP) - Business Assistance Center (BAC) Per lac Way Use Unit (PWU) · City Hall, Room 800 · 121 North LaSalle Street, Chicago, Illinois 60602 BUSINESS AFFAIRS & William City of Chicago.org/bacp . 312.74.GOBIZ (744.6249) . 312.742.1974 (TTY)



APPLICATION TO USE THE PUBLIC RIGHT OF WAY



APPLICATION WORKSHEET

- For use by NEW APPLICANTS ONLY.
- For renewals obtain form from City Hall, 121 N. LaSalle St., Rm. 800 or call (312) 74 GOBIZ (744-6249)


Complete the worksheet for each use of the public way and indicate all applicable measurements.

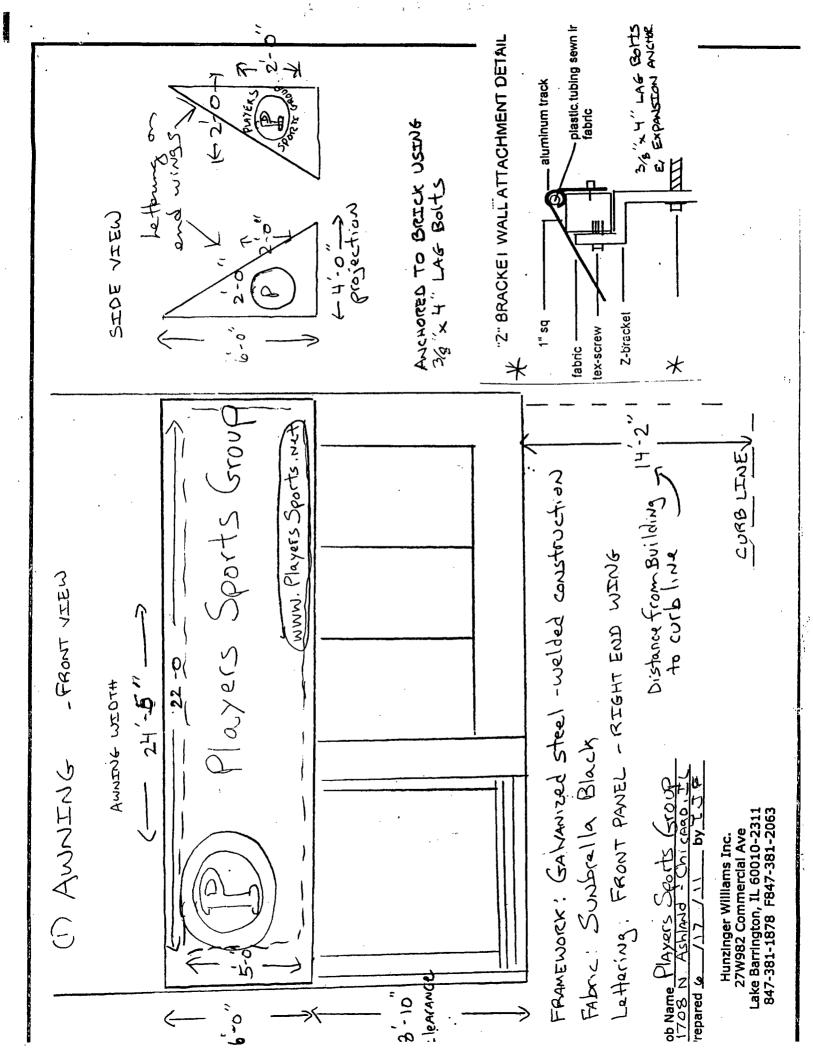
	Exact Street (i.e. S. State St.)	Quantity	Length of structure along public way	Height of structure	Depth of structure	Height above grade	Total depth over public way	Is this sign(s) Illuminated? (Y/N)	Is this an Existing Public Way Use (Y/N)
						,			
SIGNS									
				.,	,		,	-	
WNINGS	1708 N. Ashland		24-5"	6-0"	भ'-0"	8-18	4'-0"	NO	ND
<									
OPIES/									
CANOPIES/JAWNINGS									
			-						
CANOPIES!									

See example of required plans beginning on page 5.

NOTE: Pursuant to section 2-154-030 of the Municipal Code of the City of Chicago the Corporation Counsel of the City of Chicago may require any such additional information from any applicant to achieve full disclosure relevant to the request for action by the City Council or other city agency. Pursuant to section 2-154-020 of the Municipal code of the City of Chicago any material change in the information required above must be provided by supplementing this statement at any time up to the time the City Council or any city agency takes action on the application.






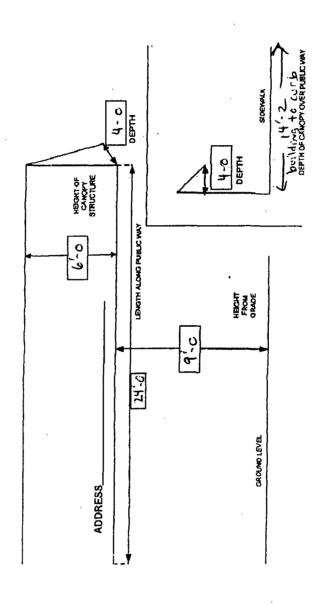



APPLICATION TO USE THE PUBLIC RIGHT OF WAY

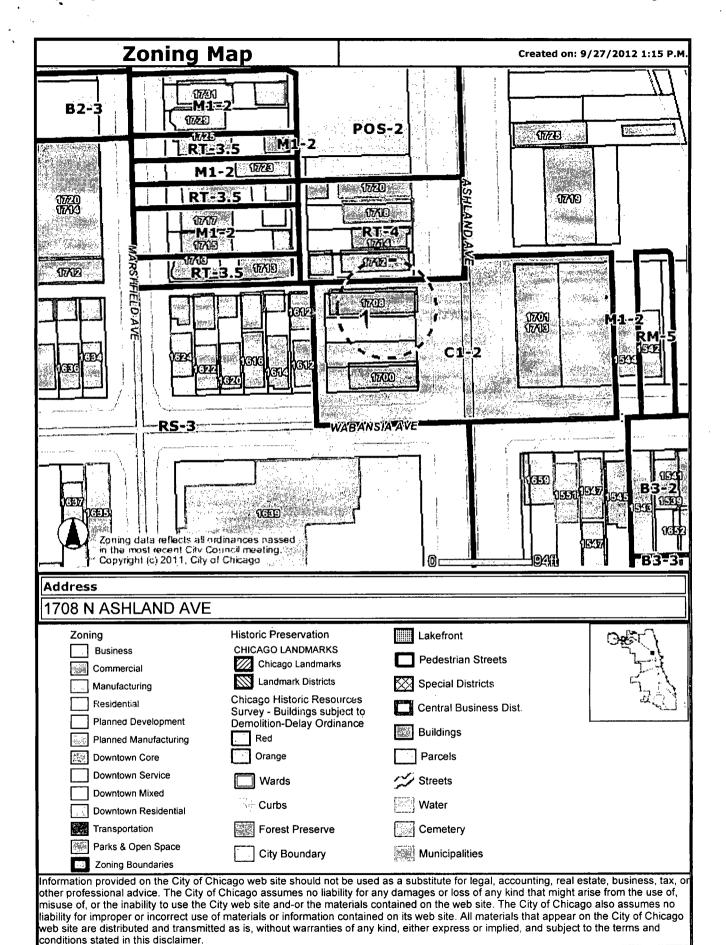


EXAMPLE OF CANOPY/AWNING DRAWING









https://gisapps.cityofchicago.org/servletint/com.esri.esrimap.Esrimap?ServiceName=overv... 9/27/2012