

City of Chicago



Or2013-92

Office of the City Clerk

Document Tracking Sheet

Meeting Date:

2/13/2013

Sponsor(s):

Mendoza, Susana A. (Clerk)

Type:

Order

Title:

Issuance of permits for sign(s)/signboard(s) at 1464 W Webster Ave submitted by City USA LLC

Committee(s) Assignment:

Committee on Zoning, Landmarks and Building Standards

Committee on Zoning, Landmarks and Building Standards

ORDERED, That the Commissioner of Buildings is hereby directed to issue a sign permit to:

Lincoln Services, Inc. P.O. Box 64479 Chicago, IL 60664

For the erection of a sign/signboard over 24 feet in height and/or over 100 square feet (in area of one face) at:

1464 W. Webster, Chicago, IL 60622

Dimensions: Length <u>20 feet</u>; Height <u>20 feet</u> Height above grade / roof to top of sign: <u>10 feet</u> TOTAL SQUARE FOOT AREA: <u>400 square feet</u>

Such sign(s) shall comply with all applicable provisions of Title 17 of the Chicago Zoning Ordinance and all other applicable provisions of the Municipal Code of the City of Chicago governing the construction and maintenance of outdoor signs, signboards and structures.

1464 W. Webster, Chicago, IL 60622 (Application No. 100430401)

DEPARTMENT OF BUILDINGS

Approval number	APPLICATION NUMBER 100430401	ANNIVAL FEE	WORK CODE			6	DRAWINGS YES ATTACHED NO	
DATE OF APPLICATION	03/03/2012		TYPE OF SIGN	FLAT O	R BOX	!		
ADDRESS OF SLON 1464 W WEBSTER AV	E, 60614-		LENGTH	ғт. 20	n:. 0	HEIGHT	Fr 20	18t. 0
EUILDING	ORIGINAL PERMIT MIMIDER		AREA 400 WEIGH			WEIGIIT	weight 120	
TYPE OF PERSIT NEW CONSTRUCTION (SIGN)			SION HEIGHT ABOVE GRADE/ROOF					FT 10
USA, CITY 1333 N. BROADWAY NEW YORK, NY 10018 (212)736-9400		11	SHAPE OF SIGN RI SIGN WILL READ VARIOUS ACC	OUNTS				
SIGN MANUFACTURER METROMEDIA			NO OP LAMPS 3			TOTAL WATTAGE 1200		
address where sign can be seen f	ALOR TO ERECTION		TYPE OF LAMP		ENSITY D	SCHARGE		
TICKET NUMBER 0	Distriction Control Number		NO. OF BALLASTA	3		120	TRANSFORMERS	· · · · · · · · · · · · · · · · · · ·
LANE OF ENLANDED LEGIS BE	ILDING		CONTRACTOR	IVILL ENSTALL		PEEDERS Y CUSTOMER L	EADS	
IGN BOARD SUPPORT NEMBERS	OTHER		TYPE OF SWITCH	KNIFE				
ANNUAL FEE CONSTRUCTION FEE 1017 B FEE FOTAL FEE AMOUNT PAID BALANCE DUE	1,000.00	heck # for Zoning	LOCATION OF STYTCH SIGN LOCATION ERECT FLAT		DE SIGN	ST WALL O	F BUILDI	ΝG
The undersimed certif	v that the statements in this application a	re mig and correct and that all work	done under the proposed	nermit will con	form to the requi	imments of the Ch	icano Munician	I Code
	REG. NO.	E74732	BOND, NO.			REO. NO	N9	3194
ELECT CONTR DUNNING ELECTRICA	L SERVICES IN	ELECTR	SION ERECTOR LINCOLN SEI	RVICES			SIC	GNER
ADDRESS 6809 W. IRVING PARK CHICAGO, IL 60634	RD.		P.O. BOX 6447 CHICAGO IL,					
UPERVISUASTINATURE	1 150	54714	SIGNATURE	\ \	1	Was		

The permit issued on this application will authorize only signs here applied for. If other signs are to be erected they must be covered by additional permit

City of Chicago Rahm Emanuel, Mayor



Department of Buildings
Michael Merchant, Commissioner

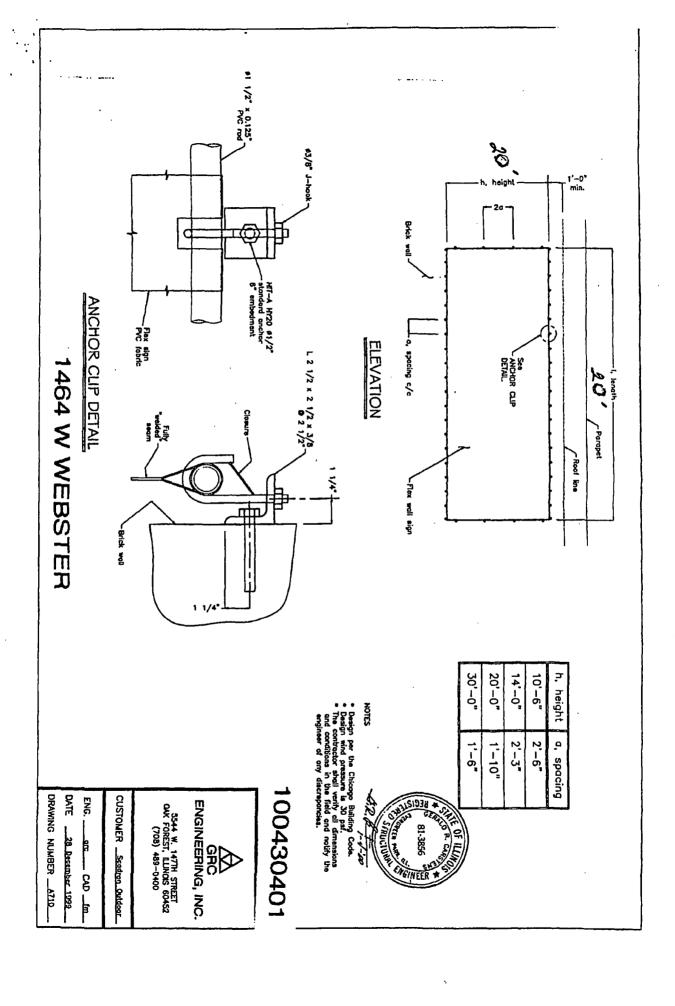
INDUST. Other:				
Nemo:	COUNCIL ORDER REQUIRED X YES			
LIC#:	IS SPECIAL PERMISSION REQUIRED FROM CHIEF ELECTRICAL			
	Yes			
Projects Over: Y Private Property	} 			
N Public Way Grant Permit #:	IF YES, ATTACH LETTER OF REQUEST			
Planned Development/Manufacturing PMD/PD#:	TIME STAMP			
Zoning District: M1 Other:				
TYPE OF SIGN:	1			
X ADVERTISING X ILLUMINATE MOVEABLE				
BUSINESS FLASHING				
TOTAL STREET FRONTAGE OF LOT (IN FEET) 200	1 () (0)			
TOTAL AREA OF NEW SIGN (SQ.FT.) 400				
1017E RES OF 112W SIGN (SQ.FL.)	J. J. W			
TOTAL AREA OF ALL SIGNS ON LOT (SQ.FT.) 400	But Stamp			
HEIGHT OF SIGN ABOVE GRADE (TO TOD) 200 in	√ ⊃ .			
HEIGHT OF SIGN ABOVE GRADE (TO TOP) 30ft in				
DISTANCE OF CURB LINE OUTER EDGE (ft) 10	SIGN CLERK APPROVED FOR PERMIT			
DISTANCE OF STRUCTURE INNER EDGE (ft) 30				
DISTANCE FROM (ft):	REMARKS			
A. PUBLIC PARK (OVER 10 ACRES) 1,000				
B. EXPRESSWAY (IF LESS THAN 1,000 FT.) 1,000				
C. RESIDENCE DISTRICT (ADVERTISING SIGNS ONLY) 500	KAN DED			
IP REPLACEMENT SIGN OR CHANGE OF FACE, WHAT DOES THE EXISTING SIGN	APR n 2 2012)			
READ?	\\\\\\\\\\\\\\\\\\\\\\\\\\\\\\\\\\\\\\			
	MicWay Use			
O. C. Ladinara				
Original Payee:				
And the second s				
Landmark Hold: Status:				
ZONING (OFFICE USE ONLY)				
	·			
	·			
•				

INDUST Uther:	1			
Name:		COUNCIL ORDER REQUIRED	X YES	
LIC#:		IS SPECIAL PERMISSION REQUIRED F	ROM CHIEF E	ELECTRICAL.
Renewal Date:	□ YES			
Projects Over:				
Y Private Property N Public Way Grant Permit #:	IF YES, ATTACH LETTER OF REQUEST			
Planned Development/Manufacturing PMD/PD#:		TIME STAMP		
Zoning District: M1 Other:				
TYPE OF SIGN: X ADVERTISING X ILLUMINATE MC	OVEABLE			
BUSINESS FLASHING				
TOTAL STREET FRONTAGE OF LOT (IN FEET)	150			
TOTAL AREA OF NEW SIGN (SQ.FT.)	400			
TOTAL AREA OF ALL SIGNS ON LOT (SQ.FT.)	400			
HEIGHT OF SIGN ABOVE GRADE (TO TOP)	30ft Oin			
DISTANCE OF CURB LINE OUTER EDGE (ft)	10	SIGN CLERK		APPROVED FOR PERMIT
DISTANCE OF STRUCTURE INNER EDGE (ft)	30			
DISTANCE FROM (R):		REMARKS		
A. PUBLIC PARK (OVER 10 ACRES)	1,000			
B. EXPRESSWAY (IF LESS THAN 1,000 FT.)	1,000			
C. RESIDENCE DISTRICT (ADVERTISING SIGNS ONLY)	500			
IF REPLACEMENT SIGN OR CHANGE OF FACE, WHAT DOES THE EXISTING SIGN READ?				
Original Payee:				
Landmark Hold: Status:				
ZONING (OFFICE USE ONLY)				
CONFORMS TO ZONING GRUNANCE This Approval of Application for signs shall not be held to permit or be an approval of any violation of the provisions. JUN 2:7 2012	V			· ·
of the Chicago Zuning Ordinanco, or any other requirements of the Municiple Ocide of the City of Chicago Zoning Administrator				

SIGN SITE PLAN

(ALL INFORMATION MUST BE COMPLETED AND LEGIBLE)

Site Address: 1464			·	of_	_ applications
Sign Company: histor	NJ	VES (CITY)	Rep Name:_		
		EXT (Below: Bu		d locution of sign on le	ot or structure)
PD 1031 West		WEBSTERS VE		B1-2	B1-3 East M1
SIGN USE:		South TYPE OF SIGN:		SIGN CHARACT	ERISTICS.
Bus. ID (On-premise)		Flat Wall	×	Non-Illuminated	
Business Lice. #		Freestanding		Illuminated	X)
Advertising (Off-premise)	×	Awning Marquee High Rise Building Projecting Private		Changing Image Video Display Flashing	
PERMIT TYPE:	e-a	Projecting Public Way			
New Construction Change of Face	, 	Public Way Use -Permit #		DISTANCE FROM Curb Line: /6	
Previous Permit #				Expressway, Toll F or Major Route	
TOTAL SOUARE FOOT. Square footage of this prop Gross area of all proposed a Area of all existing signs (not including proposed) or	osed signs_	408	·	(n/a if over 1000 ft Park (over 10 acres Residential Zone _ Existing Off-premi same side of street:	500 Se on
Signature:	J. 1	belle		Date:	3/3/12





1464 Webster Street, Chicago Illinois


East Lot is 75' x 75' owned by John Surak who owns the building at 1464 Webster Street.


East face of building is 30' high x 72' wide = 2160 square feet 1464 Webster lot is 140' feet deep x 152' frontage


Advertising wall is 20' high x 20' wide= 400 square feet Advertising wall is 18.5% of total wall














Gyata Kimmons 409 W. Huron Chicago, IL 60654

February 13, 2013

Mr. Peter Polacek Chicago City Clerk Office City Council Division 121 N. La Salle Street Room 107A Chicago, IL 60602-1232

Dear Mr. Polacek:

On behalf of my client, City USA, LLC, please accept this transmittal letter to introduce the enclosed sign permit order at the address of 1464 W. Webster, Chicago, IL 60622. This sign permit order is for the erection of a sign with the dimensions of 20 feet in length, 20 feet in height, with a height above grade / roof to top of sign of 10 feet, for a total square foot area of 400 square feet. This sign permit order corresponds to application #100430401.

It is our intention that the Clerk's Office introduce this sign permit order into the record of the February 13, 2013 City Council meeting and assign this request to the Committee on Zoning, Landmarks and Building Standards.

Sincerely

Gyata Kimmons

Enclosures