

City of Chicago



SO2013-791

Office of the City Clerk

Document Tracking Sheet

Meeting Date:

2/13/2013

Sponsor(s):

Mendoza, Susana A. (Clerk)

Type:

Ordinance

Title:

Zoning Reclassification App No. 17673 at 4821 W North Ave

Committee(s) Assignment:

Committee on Zoning, Landmarks and Building Standards

SUBSTITUTE ORDINANCE

BE IT ORDAINED BY THE CITY COUNCIL OF THE CITY OF CHICAGO:

SECTION 1. Title 17 of the Municipal Code of Chicago, the Chicago Zoning Ordinance, is hereby amended by changing all of the Business Planned Development Number 699 District symbols and indications as shown on Map No. 3-L in the area bounded by:

West North Avenue; North Cicero Avenue; West Lemoyne Avenue; and North Lavergne Avenue.

to those of a Business Planned Development Number 699, As Amended, District.

SECTION 2. This ordinance takes effect after its passage and due publication.

PLANNED DEVELOPMENT STATEMENTS

- 1. The area delineated herein as Business Planned Development Number 699, as amended, (Planned Development) consists of a Net Site Area of approximately 732,650 square feet (approx. 16.81 acres) of property which is depicted on the attached Planned Development Boundary and Property Line Map (Property) and is owned by North and Cicero Development LLC. For the purposes of this Application, the Applicant, Ralphs Grocery Company (d/b/a Food 4 Less Midwest), controls that portion of the Property that it currently leases from the Owner.
- 2. The requirements, obligations and conditions contained within this Planned Development shall be binding upon the Applicant, its successors and assigns and, if different than the Applicant, the legal title holders and any ground lessors. All rights granted hereunder to the Applicant shall inure to the benefit of the Applicant's successors and assigns and, if different than the Applicant, the legal title holder and any ground lessors. Furthermore, pursuant to the requirements of Sec 17-8-0400 of the Chicago Zoning Ordinance, the Property, at the time of application for amendments, modifications or changes (administrative, legislative or otherwise) to this Planned Development are made, shall be under single ownership or designated control. Single designated control is defined in Sec 17-8-0400 of the Zoning Ordinance.
- 3. All applicable official reviews, approvals or permits are required to be obtained by the Applicant or its successors, assignees or grantees. Any dedication or vacation of streets or alleys or grants of easements or any adjustment of the right-of-way shall require a separate submittal to the Department of Transportation on behalf of the Applicant or its successors. assigns or grantees. Any requests for grants of privilege, or any items encroaching on the public way, shall be in compliance with the Plans. Ingress or egress shall be pursuant to the Plans and may be subject to the review and approval of the Departments of Housing and Economic Development and Transportation. Closure of all or any public street or alley during demolition or construction shall be subject to the review and approval of the Department of Transportation. All work proposed in the public way must be designed and constructed in accordance with the Department of Transportation Construction Standards for Work in the Public Way and in compliance with the Municipal Code of the City of Chicago. Prior to the issuance of any Part II approval, the submitted plans must be approved by the Department of Transportation.
- 4. This Plan of Development consists of 15 Statements: a Bulk Regulations Table; a Planned Development Aerial Map, an Existing Zoning Map; an Existing Land-Use Map; a Planned Development Boundary and Property Line Map; an Overall Site Plan; a New Fuel Center Site Plan; and Fuel Center

Applicant: Ralph's Grocery Company Address: 4821 West North Avenue

Elevations prepared by Corporate Design + Development Group, LLC and dated June 20, 2013; a Landscape Plan prepared by Brusseau Design Group, LLC and dated June 20, 2013; Building Elevations prepared by Keystone Structures, Inc. and dated June 20, 2013; and a Chicago Builds Green form prepared by Corporate Design + Development Group, LLC and dated June 20, 2013, submitted herein. Full-sized copies of the Site Plans, Landscape Plan and Building Elevations are on file with the Department of Housing and Economic Development. In any instance where a provision of this Planned Development conflicts with the Chicago Building Code, the Building Code shall control. This Planned Development conforms to the intent and purpose of the Zoning Ordinance, and all requirements thereto, and satisfies the established criteria for approval as a Planned Development. In case of a conflict between the terms of this Planned Development Ordinance and the Zoning Ordinance, this Planned Development Ordinance shall control.

- 5. The following uses are permitted in the area delineated herein as a Planned Development: all uses permitted in a B5-1 Restricted Service District including fuel centers, retail drug stores with drive-through, accessory parking and related uses. The following uses shall be prohibited: residential, hotels, motels, video arcades, stand alone liquor stores or adult uses.
- 6. On-Premise signs and temporary signs, such as construction and marketing signs, shall be permitted within the Planned Development, subject to the review and approval of the Development of Housing and Economic Development. Off-Premise signs are prohibited within the boundary of the Planned Development.
- 7. For purposes of height measurement, the definitions of the Zoning Ordinance shall apply. The height of any building shall also be subject to height limitations, if any, established by the Federal Aviation Administration.
- 8. The maximum permitted Floor Area Ratio (FAR) for the site shall be in accordance with the attached Bulk Regulations Table. For the purposes of FAR calculations and measurements, the definitions in the Zoning Ordinance shall apply. The permitted FAR identified in the Bulk Regulations Table has been determined using a Net Site Area of 732,650 square feet.
- 9. Upon review and determination, "Part II Review", pursuant to Sec. 17-13-0610 of the Zoning Ordinance, a Part II Review Fee shall be assessed by the Department of Housing and Economic Development. The fee, as determined by staff at the time, is final and binding on the Applicant and must be paid to the Department of Revenue prior to the issuance of any Part II approval.

Applicant: Ralph's Grocery Company Address: 4821 West North Avenue

- 10. The Site and Landscape Plans shall be in substantial conformance with the Landscape Ordinance and any other corresponding regulations and guidelines. Final landscape plan review and approval will be by the Department of Housing and Economic Development. Any interim reviews associated with site plan review or Part II review, are conditional until final Part II approval.
- 11. The Applicant shall comply with Rules and Regulations for the Maintenance of Stockpiles promulgated by the Commissioners of the Departments of Streets and Sanitation, Fleet and Facility Management and Buildings, under Sec. 13-32-125 of the Municipal Code, or any other provision of that Code.
- 12. The terms and conditions of development under this Planned Development ordinance may be modified administratively, pursuant to Sec. 17-13-0611-A of the Zoning Ordinance by the Zoning Administrator upon the application for such a modification by the Applicant, its successors and assigns and, if different than the Applicant, the legal title holders and any ground lessors.
- 13. The Applicant acknowledges that it is in the public interest to design, construct and maintain the project in a manner which promotes, enables and maximizes universal access throughout the Property. Plans for all buildings and improvements on the Property shall be reviewed and approved by the Mayor's Office for People with Disabilities to ensure compliance with all applicable laws and regulations related to access for persons with disabilities and to promote the highest standard of accessibility.
- 14. The Applicant acknowledges that it is in the public interest to design, construct, renovate and maintain all buildings in a manner that provides healthier indoor environments, reduces operating costs and conserves energy and natural resources.
- 15. This Planned Development shall be governed by Sec. 17-13-0612 of the Zoning Ordinance. Should this Planned Development ordinance lapse, the Commissioner of the Department of Housing and Economic Development shall initiate a Zoning Map Amendment to rezone the property to Business Planned Development No. 699 dated December 2, 1998.

Applicant: Ralph's Grocery Company Address: 4821 West North Avenue

BULK TABLE

Bulk Regulations and Data Table referred to in these Plan of Development Statements reads as follows:

Business Planned Development Number 699, as amended

Bulk Regulations And Data Table.

Net Site Area: 732,650 square feet 16.81 acres

Public Right-of-Way Area 148,564 square feet 3.41 acres

Gross Site Area: 881,214 square feet 20.22 acres

(Net + Public Right-of-Way)

Maximum Floor Area Ratio 0.3

Minimum Number of 775

Off-Street Parking Spaces:

Maximum Number of Off- 823 Street Parking Spaces:

Minimum Number of 4

Maximum Percentage of

Site Coverage:

Site Coverage:

Minimum Required Building Setbacks:

Loading Docks:

Maximum Permitted

Building Height:

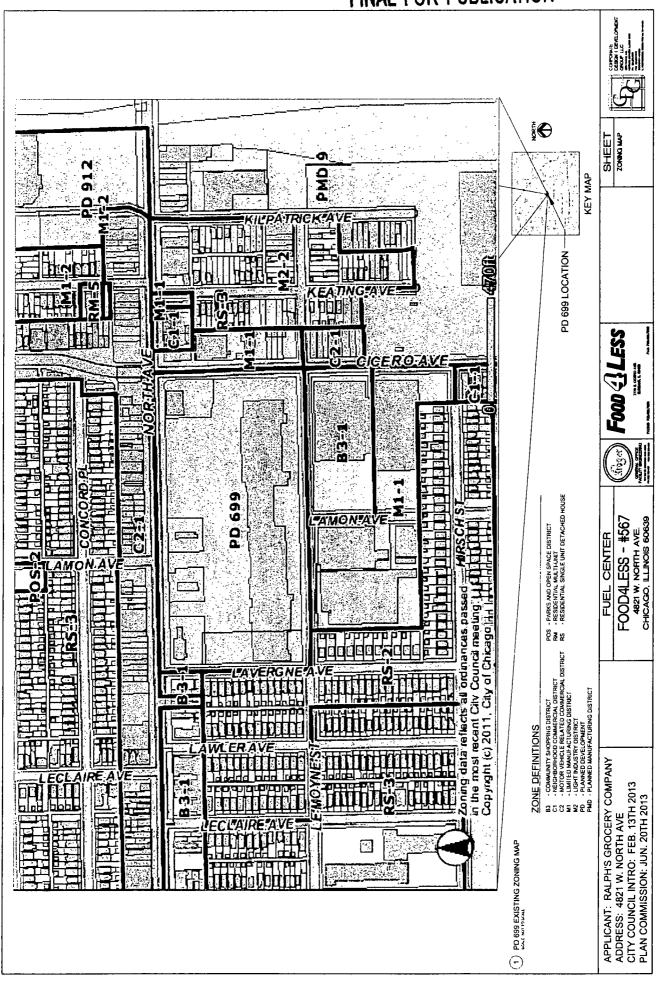
In substantial conformance with the Overall Site Plan.


In substantial conformance with the Overall Site Plan.

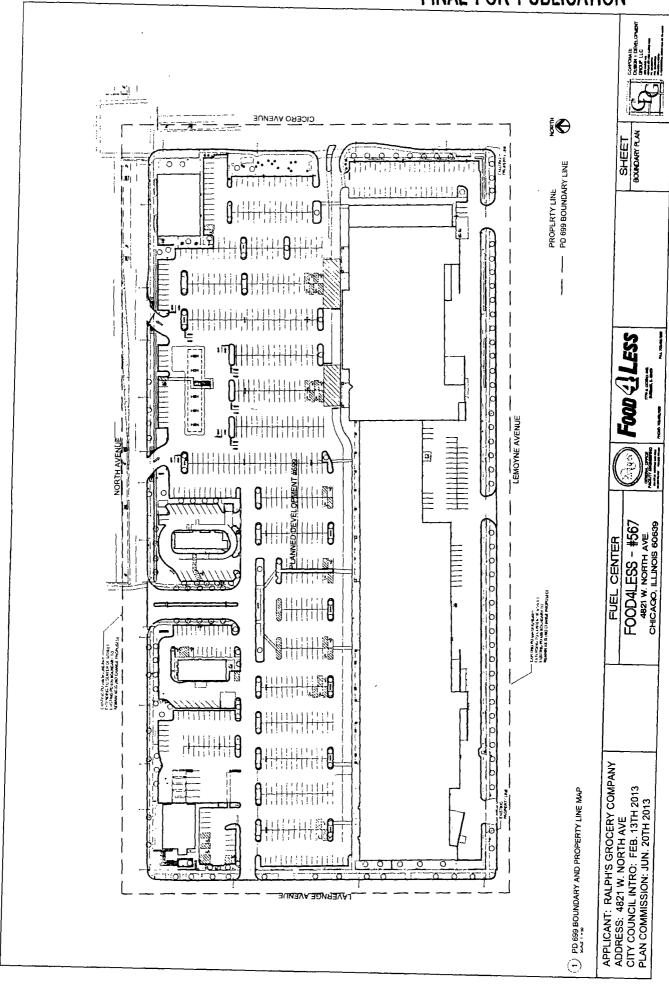
In substantial conformance with the Building Elevations.

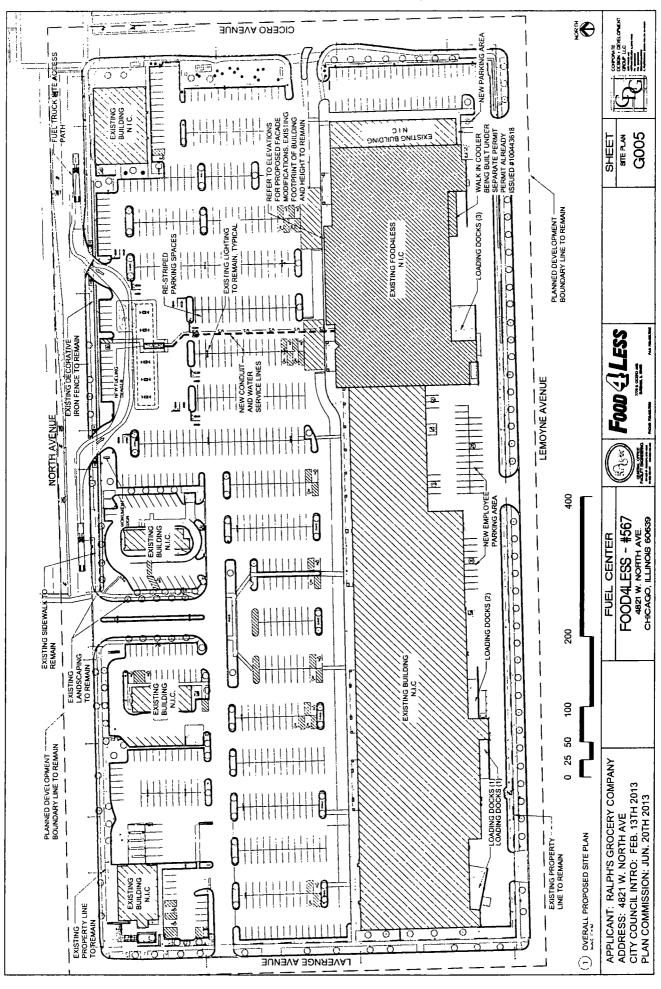
Applicant: Ralph's Grocery Company Address: 4821 West North Avenue

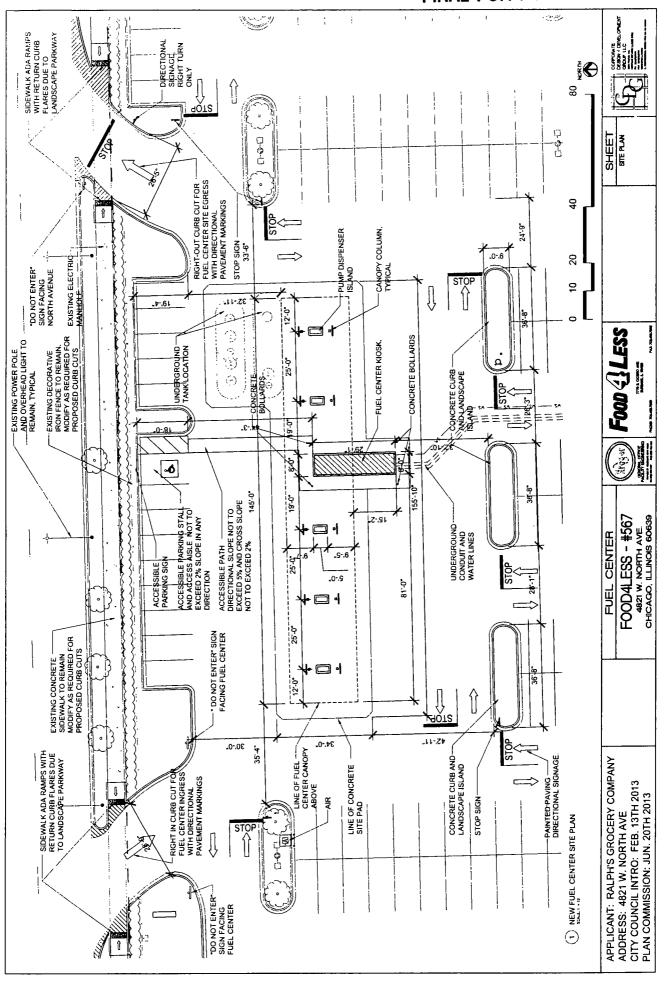
FINAL FOR PUBLICATION KEY MAP PD 699 LOCATION ABBIAL WAP SEET G001 Food & Less 061 .12W FOOD4LESS - #567 4821 W. NORTH AVE CHICAGO, ILLINOIS 60639 FUEL CENTER APPLICANT: RALPH'S GROCERY COMPANY ADDRESS: 4821 W. NORTH AVE CITY COUNCIL INTRO: FEB. 13TH 2013 PLAN COMMISSION: JUN. 20TH 2013 PD 699 AERIAL MAP

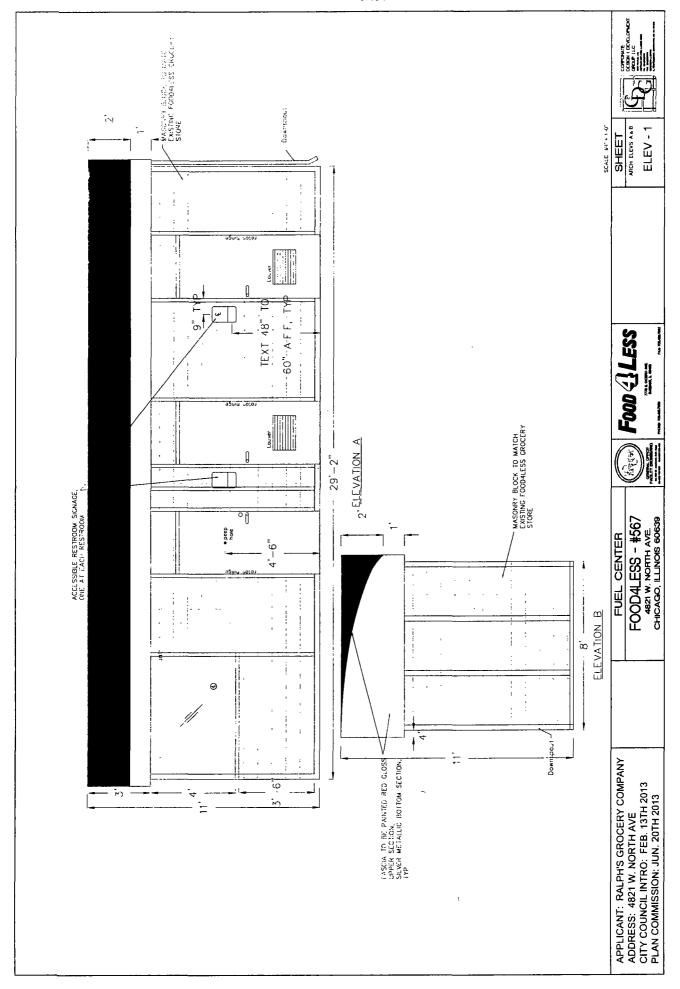




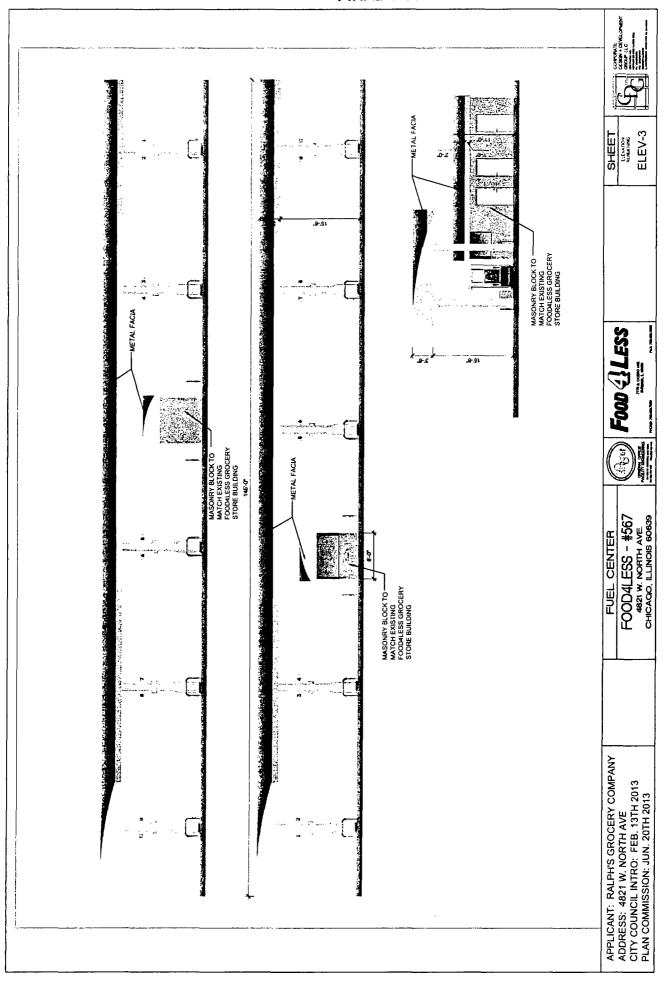


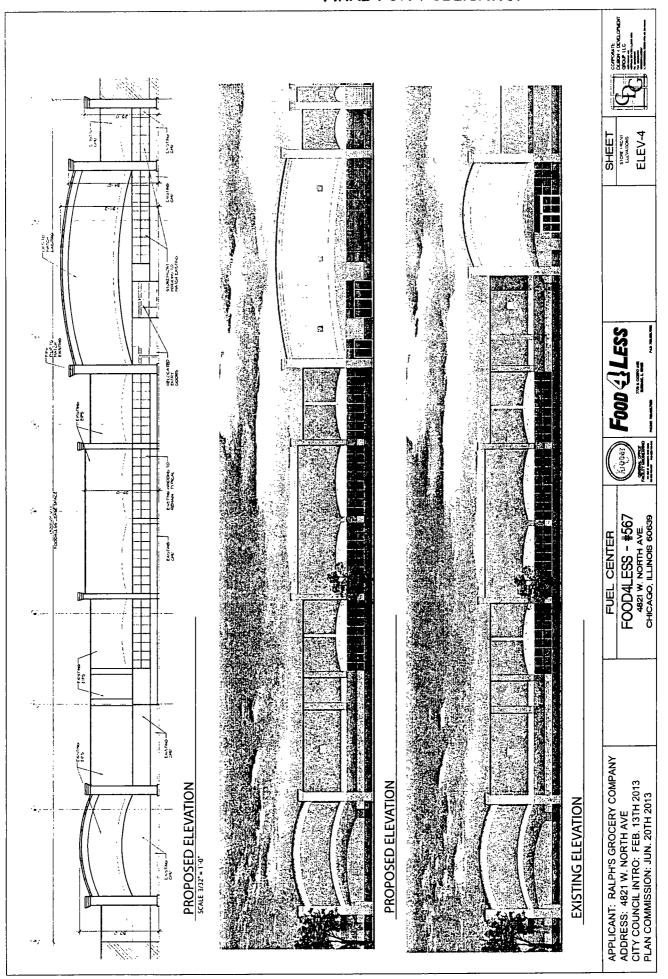


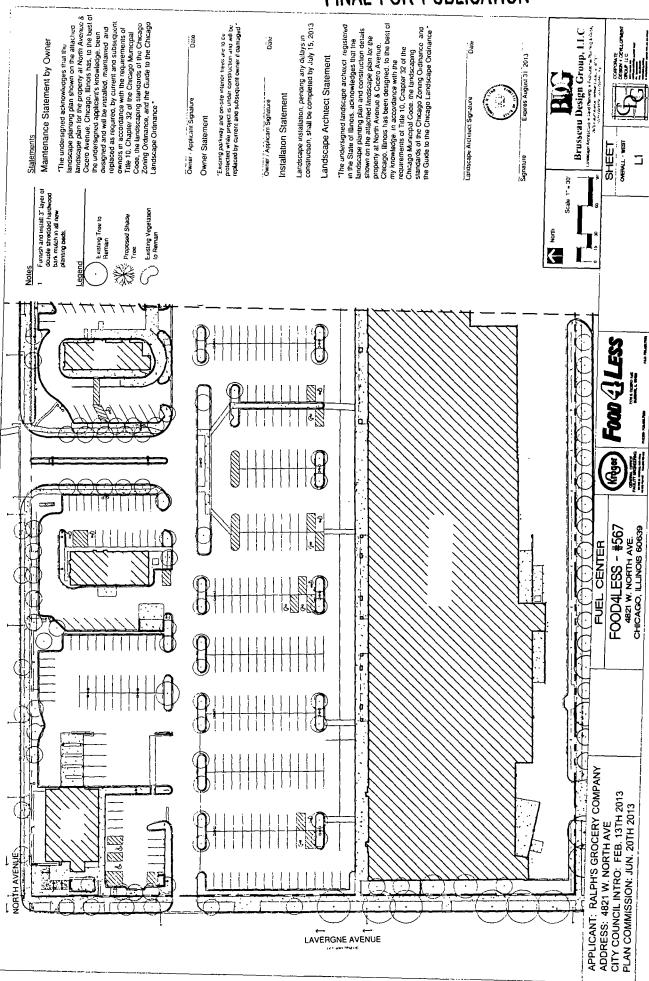


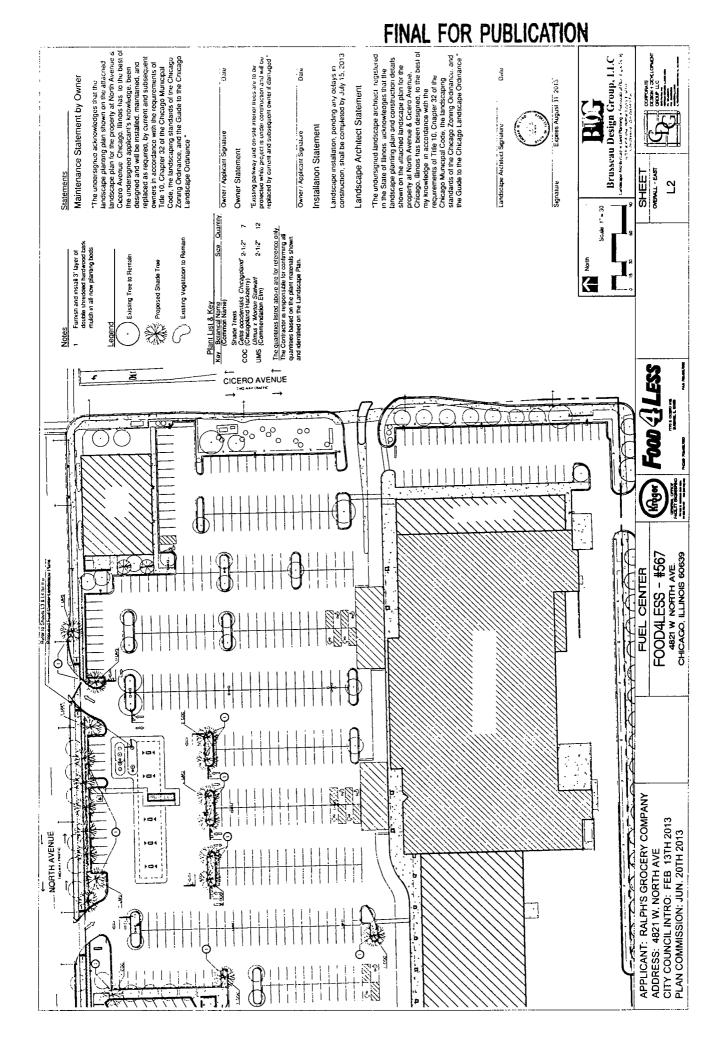


FINAL FOR PUBLICATION MASCUAY BLOCK TO WATCH (ASTING FOODALESS GROUP AND STORE BUILDING SCALE 147" 01 SHEET ANCH ELEVS C&D ELEV-2 **(** Food (Less ELEVATION C 29'-2" -MASCNRY BLOCK TO MATCH EXISTING FOCOALESS GROCERY STORE BUILDING FOOD4LESS - #567 4821 W. NOFTH AVE CHICAGO, ILLINOIS 60639 2, - Stanless Stee. Counter FUEL CENTER ELE VATION D • 11,4'--8" Exnaust fon APPLICANT: RALPH'S GROCERY COMPANY ADDRESS: 4821 W. NORTH AVE CITY COUNCIL INTRO: FEB. 13TH 2013 PLAN COMMISSION: JUN. 20TH 2013 FACIA TO BE PAINTED RED GLOSS UPPIER SECTION, SILVER METALLIC BOTTOM SECTION, TYP









FINAL FOR PUBLICATION VIII III Brusseau Design Group, L.L.C. 36-11-5% (0) SHEET RLEL CONTENTALAN ៗ (9) Scale 1 = 20 ្ន ប៉ \leftarrow The underspute brotekape architect regulation in the State of constitution metals shown to the state parameter plant and constitution related shown to the situated parameter plant and properly at both where a Chargo into his then the their despite shown to the Ostago into his the state of my vicewheep in the Chargo Municipal Good in the Chargo Municipal Good he increasing a streated to the Chargo Municipal Good he increasing attacked or the Chargo Municipal Good he increasing attacked or the Chargo Municipal Good he increasing attacked or the Chargo Chargo Chargo Chargo and the Ghaspo Lucyclast of Chargo Chargo Collisions. Landscape Architect Statement Landscape installation pending any shall be completed by July 15, 2013 Food & LESS (0) O O O O O 0 Installation Statement **(** |- 🗯 •| Owner Statement 9.52 FOOD4LESS - #567 4821 W NORTH AVE. CHICAGO, ILLINOIS 60639 FUEL CENTER TNORTH AVENUE Θ Maintenance Statement by Owner |· 🕮 + /SMS/ Pentove existing the extending root package and has teen the awar Proposed an service station (See Architectural All visus storage to be provided stock existing I building Eusting lees and vegetation to remain Ó 9 APPLICANT: RALPH'S GROCERY COMPANY ADDRESS: 4821 W. NORTH AVE CITY COUNCIL INTRO: FEB. 13TH 2013 PLAN COMMISSION: JUN. 20TH 2013 **⊕** / HS 25.6 Ö Q Decidades Simps RAG - Piers area also Goot On Grow Low Hugant Sume 1 House Raine (Comma Name) de Tres Comma Commas Chrap (Chingdand Hassert) (Chingdand Hassert) (Commandation Ethier (Commandation Ethier ⊚ Plant List & Key
Ltd. Round Ramy
Shart Less
COC. Gold Separation Recognition
Units. Extensive Plant Shart Sh Θ

