

City of Chicago



SO2013-6097

Office of the City Clerk

Document Tracking Sheet

Meeting Date:

9/11/2013

Sponsor(s):

City Clerk (transmitted by)

Type:

Ordinance

Title:

Zoning Reclassification App No. 17825T1 at 434-442 W Oak

St

Committee(s) Assignment:

Committee on Zoning, Landmarks and Building Standards

FINAL FOR PUBLICATION OF PLANS

ORDINANCE

BE IT ORDAINED BY THE CITY COUNCIL OF THE CITY OF CHICAGO:

SECTION 1. Title 17 of the Municipal Code of Chicago, the Chicago Zoning Ordinance, is hereby amended by changing all of the Planned Development No. 695 symbols and indications as shown on Map No. 3-F in the area bounded by:

a line 61.0 feet north and parallel to West Oak Street; a line 257.82 east of and parallel to North Cleveland Avenue; West Oak Street; and a line 133.98' east of and parallel to North Cleveland Avenue

to those of a RM-5, Residential Multi-Unit District.

Section 2. This ordinance takes effect after its passage and approval.

Common Address of Property:

434-442 West Oak, Chicago, Illinois

RESIDENTIAL DEVELOPMENT REZONING TYPE I NARRATIVE ZONING AND DEVELOPMENT ANALYSIS

Lot Area:	7,573 square feet
Floor Area Ratio	1.55

Maximum Number of Residential Units: 9 units

Number of Off Street Parking Spaces: 12 spaces

Note: In the event that fewer than 9 units are constructed, the number of parking spaces may

be reduced as well

Building Height: 36 feet

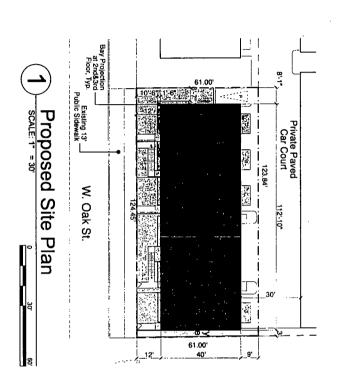
Setbacks: Per Site Plan

Narrative: The Applicant is proposing to rezone the property from Institutional Planned Development No. 695 to RT-4 to construct a 3-story building consisting of four (4) townhouses and five (5) multi-family units with attached private garages.

Commonly Known as: 434-442 West Oak; Chicago, Illinois

Parcel 4

FRAL FOR PUBLICATION



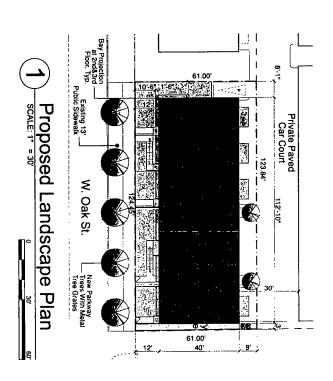
PAPPAGEORGE
PAPPAGEORGE
PAPPAGEORGE
PAYMES

pappagoorgehaymas partners
pappagoorgehaymas con
12/18/13
PH # 132/19/2



1009 N. Cleveland Ave.

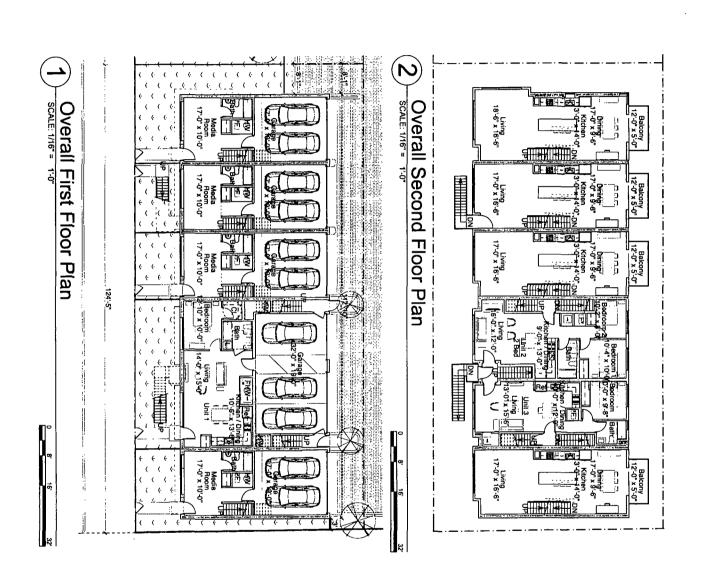
FRAM FOR PUBLICATION



PAPPAGEORGE
HAYMES
DAPPAGEORGE
WAYMES PATROIS
WAS SERVED TO THE 12/0/13
PIH # 132/09

1009 N. Cleveland Ave.
Chicago, IL
Proposed Landscape Plan
Scale, 1° - 20
N

HERE TOR PUBLICATION



1009 N. Cleveland Ave.
Chicago, IL
Overall First & Second Floor Plan
Scale view 1:07
N

PAPPAGEORGE
HAYMES

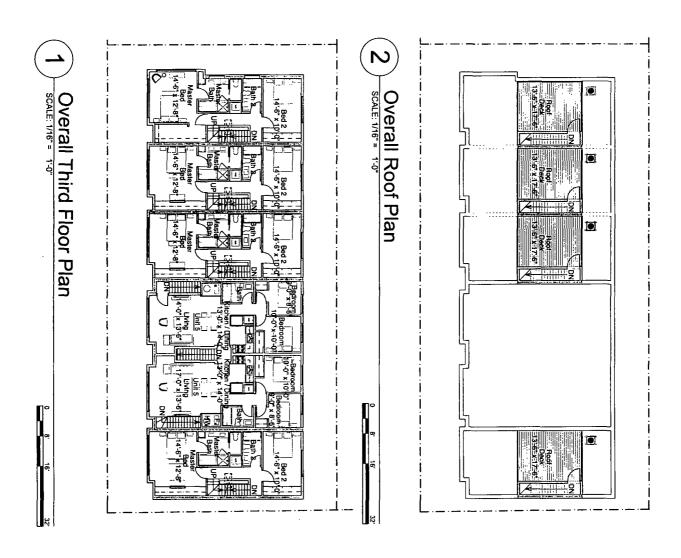
pappagaorgahaymas parinars

ran palagaorgahaymas 200

12/9/13

PH # 32/192

HALL FOR PUBLICATION



12/6/13 P/H # 132100

1009 N. Cleveland Ave.
Chicago, IL
Overall Third Floor & Roof Plan
Scale 1/16" : 1:01

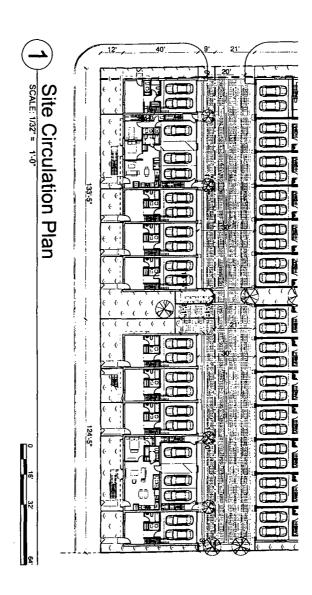
THAL FOR PUBLICATION



شدن و در مردن با برساله جاد تجونون بلد یه دردن در جاد به

12/6/13 P/H # 13218B

FINAL FOR PUBLICATION



Z

1009 N. Cleveland Ave.
Chicago, IL
Circulation Plan
Scan 102** 1-0**

PAPPAGEORGE
HAYMES

PAPPageorgahaymes partners

pappageorgahaymes partners

pappageorgahaymes proprosion

12/6/13

PH # 112/19