

City of Chicago



Or2014-303

Office of the City Clerk

Document Tracking Sheet

Meeting Date: 6/25/2014

Sponsor(s): Reilly (42)

Type: Order

Title: Issuance of permits for sign(s)/signboard(s) at 302 E Illinois

St - west elevation

Committee(s) Assignment: Committee on Zoning, Landmarks and Building Standards

Committee on Zoning, Landmarks and Building Standards City Council Meeting Alderman Brendan Reilly, 42nd Ward Sign Order

ORDERED, That the Commissioner of Buildings is hereby directed to issue a sign permit to:

AD Deluxe Sign Company, INC. 23856 West Andrew Road Suite 103 Plainfield, IL 60585

For the erection of a sign/signboard over 24 feet in height and/or over 100 square feet (in area of one face) at:

Bellwether 302 E Illinois Street Chicago, IL 60611

Dimensions: length	2'+2'	height	14'	
Height above grade/r	oof to top of sign	_	27	feet
Total Square Foot Are	_33	squ	are feet	
Elevation	V	<u>Vest</u>	_	

Such sign shall comply with all applicable provisions of TITLE 17 of the Chicago Zoning Ordinance and all other applicable provisions of the Municipal Code of the City of Chicago governing the construction and maintenance of outdoor signs, signboards and structures.

Brendan Reilly Alderman, 42nd Ward

		Royal Maria	<u> </u>					·
Sign Permit Application								
APPROVAL NUMBER	APPLICATION NUMBER 100543373				DRAWINGS YES ATTACHED NO			
DATE OF APPLICATION		TYPE OF SIGN	FLAT O	R BOX				
ADDRESS OF SIGN 302 E ILLINOIS ST, 6	50611-		LENGTH	FT. 2	in. 2	HEIGHT	ғт. 15	in. O
BUILDING	ORIGINAL PERMIT NUMBER			SQ. FT.		WEIGHT		LRS. 200
TYPE OF PERMIT NEW CON	STRUCTION (SIGN)		SIGN HEIGHT ABOVE GRADE/ROOF 12					
PAYER OF ANNUAL INSPECTION TSOUKALAS, NICK			SHAPE OF SIGN R	EGULAR	··	 ,		· · · <u>-</u> · · · -
320 E ILLINOIS ST CHICAGO, IL 60611 (847)275-6975					-			
SIGN MANUFACTURER OTHER			NO OF LAMPS TOTAL WATTAGE 1 1000					
ADDRESS WHERE SIGN CAN BE SEEN PRIOR TO ERECTION TYPE OF LAMP HIGH DENSITY DISCHARGE								
TICKET NUMBER REINSPECTION CONTROL NUMBER			NO, OF BALLAST/TRANSFORMERS 2 INPUT OF TRANSFORMERS 120				_	
0 TYPE OF SUPPORT FOR SIGN BUILDING			CONTRACTOR WILL INSTALL N FEEDERS CUSTOMER LEADS					
SIGN BOARD SUPPORT MEMBERS STEEL TYPE OF SWITCH KNIFE								
ANNUAL FEE CONSTRUCTION FEE	200.00		LOCATION OF SWITCH	LISTED	FLUSH TO	OGGLE		
1017 B FEE TOTAL FEE 200.00 AMOUNT PAID BALANCE DUE Check # for Zoning Check # for DCAP Check # for DCAP Check # for DCAP Check # for DCAP SIGN LOCATION 2'-2" X 15'-0" SINGLE FACE SIGN WITH BACK-LIT CHANNEL LED LETTER INSTALLED ON COLUMBUS ELEVATION								
The undersigned certify that the statements in this anolication are true and correct and that all work done under the proposed permit will conform to the requirements of the Chicago Municipal Code								

	REG. NO.	E94798	BOND. NO.	REG. NO.	N92559
ELECT CONTR AD DELUXE SIGN COMPANY, INC	2.	ELECTR	SIGN ERECTOR AD DELUXE SIGN CO INC.		SIGNER
ADDRESS		ADDRESS			
23856 W. ANDREW ROAD		23856 W ANDREW RD			
PLAINFIELD, IL 60585-		PLAINFIELD IL, 60585			
SUPERVISOR SIGNATURE			SIGNATURE A	1	

The permit issued on this application will authorize only signs here applied for If other signs are to be erected they must be covered by additional permits

City of Chicago Rahm Emanuel, Mayor



Department of Buildings Felicia Davis, Commissioner

TYPE OF BUSINESS	SIGN BOND REQUIRED? YES	
COM DINING Other: Name: BELLWETHER MEETING HOUSE & EAT	COUNCIL ORDER REQUIRED X YES	
LIC#:		EN SCHOOLS
Renewal Date:	IS SPECIAL PERMISSION REQUIRED FROM CHIEF	ELECTRICAL
Projects Over:	XYES	
N Private Property Y Public Way Grant Permit #: 1113336	IF YES, ATTACH LETTER OF REQUEST	
X Planned Development/Manufacturing PMD/PD#: 368	TIME STAMP	· · · · · · · · · · · · · · · · · · ·
Zoning District: OTHER Other: PD368		
TYPE OF SIGN: ADVERTISING X ILLUMINATE MOVEABLE		
X BUSINESS FLASHING		
TOTAL STREET FRONTAGE OF LOT (IN FEET) 150		
TOTAL AREA OF NEW SIGN (SQ.FT.) 33	1	
TOTAL AREA OF ALL SIGNS ON LOT (SQ.FT.) 66	1	
UNIQUE OF SIGNA ADOLES OF ADDRESS OF TOOM	-	
HEIGHT OF SIGN ABOVE GRADE (TO TOP) 27ft Oin		<u> </u>
DISTANCE OF CURB LINE OUTER EDGE (ft) 15	SIGN CLERK	APPROVED FOR PERMIT
DISTANCE OF STRUCTURE INNER EDGE (ft) 16		
DISTANCE FROM (ft):	REMARKS	
A. PUBLIC PARK (OVER 10 ACRES) 1,000		
B. EXPRESSWAY (IF LESS THAN 1,000 FT.) 1,000		
C RESIDENCE DISTRICT (ADVERTISING SIGNS ONLY) 1,000		
IF REPLACEMENT SIGN OR CHANGE OF FACE, WHAT DOES THE EXISTING SIGN READ?		
Original Process		
Original Payee:		
	-	
Landmark Hold: Status:	<u>.</u>	
ZONING (OFFICE USE ONLY)		

9-1-14

Expediter:		
Address:	of films for the control of the cont	License #:
Phone #:	Mobile #:	Email:
Website:		
	Section 3 - Sign	and Structure Details
	(Please ch	eck all that apply)
Sign Category:		
On-Premise (Business	ID): 🗆 Dynamic 😘 😘	
Business License # of	Tenant Business: 🗵	
Off-Premise (Advertish	g): 🗆 Dynamic 🗅	
Temporary: 🔲 Speci	al Event: 🖸	Brill - lineal
Sign will read (Please prov	ide a doscription, picture and sh	nop drawing): BEII WE THER
ype of sign (Mark all that	apply):	
□ Awning	☐ Canopy ☐ Freestanding ☐	Marquee Projecting Dynamic Dynamic
		nyl 🗆 Projected image 🖸 Flashing
A High Rise	e Building 🗆 Hotel/Hospitals 🎉	Other buildings: RESTAU AMNST
What is the	dimension of the wall on which th	ne sign will be installed?) S 'x 100 '
Vhere is sign or sign structures the sign or sign structures this a freestanding sign of thich direction does sign of the Does any portion of the	ture mounted? I Inside the build e attached to a building or wall? I I Yes I No Locarton of sign copy face sign, sign structure or attachmen	ding @Noutside the building:
whether occupied or no		
		s extend on or over the public way XX Yes D No
	way use permit number?	
ign Panels: Back to back w	ithin 30 degrees of parallel 🛭 Ye	s 🕅 No
umber of Faces: . \		
gn Support Structure: 🛘	Pole 🗆 Roof 🗅 Ground 🗡 Build	ding 🗆 Windows 🗆 Other:
	sign or sign structure extend 24 in 9 of the Municipal Code of Chicag	

Picture or rendering must be attached depicting sign placement with before and after.

Section 3 continues on next page

5-2-14

B

CITY OF CHICAGO SIGN PERMIT APPLICATION CONTINUED				
Section 3 continued				
Dimensions of Sign Structure (i.e. cabinet, frame, awning, canopy)				
Length: 2 Feet 2 Inches Height: 15 Feet 0 Inches Depth: Feet 2 Inches Area: 33 Sq Ft. Weight: 250 ibs. Shape of Sign: BESUA 7				
Sign Height above Grade:				
From Grade to Bottom of sign or sign structure, whichever is lowest:				
From Grade to Top of sign or sign structure, whichever is highest:Ft.				
is City Council Order required? Yes 40				
*All signs in excess of 100 Square Feet in area OR in excess of 24 feet above grade will require a City Council Order.				
Dimension of Sign Elements pursuant to Section 17-12-0601 of the Chicago Zoning Ordinance:				
Length: 2 Feet 2 Inches Height: 15 Feet 0 Inches Area: 33 Sq Ft.				
Electrical Contractor will install: Feeders: Yes ELNo Customer Leads: Yes No				
Number of Lemps: Total Wattagel Type of Lamp: Total Wattagel Type of Lamp: Total Wattagel Type of Lamp:				
Number of Ballast/Transformers: 2 Input of Transformers: 100				
Type of Switch: Eggle Location of Switch: OUTSIDE				
Static: 🗆 Yes 🖽 No				
Illuminated: XYes				
If yes - External Internal Internal				
Dynamic: ☐ Yes No				
Max Nits Max Foot Candles Message Time (Screen Hold): seconds				
Self Dimming Capability: ☐ Yes ☐ No				
What is the total of the sign face area devoted to changing image/dynamic display? Sq Ft.				
Section 4				
Zoning District or Planned Development #: PD 368				
ls sign located in a special sign district? □ Yes 💆 No				
If yes: ☐ Michigan Avenue Corridor ☐ Oak Street Corridor ☐ State Street/Wahash Avenue Corridor				
Fotal Street frontage of Zoning Lot: 150 (Ft.)				
Total Area of new sign: 38 (Sq Ft.) Gross Area of all proposed signs; 60 (Sq Ft.)				
Total Area of all existing signs on Zoning Let: 100 (Sq Ft.) Picture or randering must be attached depicting sign placement with before and after.				
· return at taileating times an astratista anticting agit historians time anath and artain				

5-2-14

CITY OF CHICAGO SIGN PERMIT APPLICATION CONTINUED

Section 4 continued				
Distance from outer edge of sign or structure to curb line: (Ft.)				
Distance from inner edge of sign or sign structure to curb line: (Ft.)				
Public Park 10 acres or more: 2800 Public Park 2 acres or more:	GRANT (Ft.) (Ft.)			
Expressway or Toll Road: 1500				
Lake Shore Driv	(Ft.)			
Lake Shore Driv Michigan Avenue (Oak St. to Roosevelt Rd.) Residential District: 1600	: 1690 (ft.)			
.,,,,,,,,,,,,,,,,,,,,,,,,,,,,,,,,,,,,,,	The American Company C			
Residential building in a D district: 40	(FL)			
Existing off-premise/advertising signs on sa	me side of street? 🗆 Yes 🗀 No			
In a B or C District:	(Ft.)			
in a D or M District:	(Ft.)			
Waterways:	(Ft.)			
Sect	ion 5 - Sign Permit History			
Does the proposed sign, change, alter or replac	e an existing sign? 🗆 Yes 🕱 🕽 No			
If yes, were permits issued for the sign being	replaced, changed or altered? ☐ Yes 💢 No			
If yes, please list each permit number and da	ate each permit was issued:			
Permit Number: D	ate issued:			
Permit Number: D	ate issued:			
Permit Number: D	ate issued:			
Permit Number: D	ate issued:			
Does the proposed sign change a static sign				
	quare footage or the height of the sign or sign structure? 🗆 Yes 🙎 No			
Does the proposed sign change an on-premise sign to an off-premise/advertising sign? 🛘 Yes 💢 No				
Section 6 - Attestation and Signatures				
acknowledge that incorrect information is grounded				
Owner of Real Property: Jak & See 5/37/14				
essee of Real Property: Ala				
Expeditor:	Dato			
Supervising Electrician:	Date 5-19-14			
ilgn Erector:	Date 5 - /9+4./			
Picture or rendering must be	attached depicting sign placement with before and after.			

5-2-14

CITY OF CHICAGO SIGN PERMIT APPLICATION CONTINUED


For Office Use				
ZONING	PUBLIC WAY			
Sign Review Fee:	<u></u>			
Zoning Review Fee: \$ Total Fee: \$ Amount Paid: \$ Balance Due: \$				
ONCE ISSUED PERMIT IS VALID FOR A PERIOD OF FIVE YEARS. IT IS SOLELY THE RESPONSIBILITY OF THE OWNER OR LESSEE TO FILE FOR RENEWAL				


* Once zoning fee is paid, this application is valid for a period of up to six months from payment date.

City of Chicago Mayor Rahm Emanuel

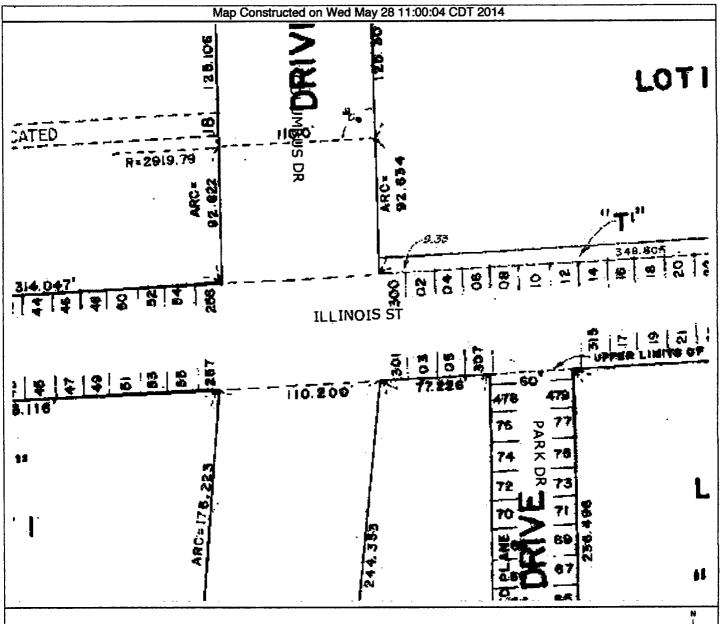


Department of Buildings Felicia Davis, Commissioner OLUMBUS





professional advice. The City of Chicago assumes no liability for any damages or loss of any kind that might arise from the use of, misuse of, or the inability to use the City web site and-or the materials contained on the web site. The City of Chicago also assumes no liability for improper or incorrect use of materials or information contained on its web site. All materials that appear on the City of Chicago web site are distributed and transmitted as is, without warranties of any kind, either express or implied, and subject to the terms and conditions stated in this disclaimer.





This map is a public resource of general information. The City of Chicago makes no warranty, representation or guaranty as to the content, sequence, accuracy, timeliness or completeness of any of the database information provided herein. The reader should not rely on the data provided herein for any reason. The City of Chicago explicitly disclaims any representations and warrantles, including; without limitation, the implied warrantles of merchantability and fitness for a particular purpose. the City of Chicago shall assume no liability for: 1. any errors, omissions, or inaccuracies in the information provided regardless of how caused; or 2. any decision made or action taken or not taken by the reader in reliance upon any information or data furnished hereunder. Map Copyright (c) 2007-2010 City of Chicago

