

City of Chicago



SO2014-2442

Office of the City Clerk

Document Tracking Sheet

Meeting Date: 4/2/2014

Sponsor(s): Burnett (27)

Type: Ordinance

Title: Zoning Reclassification Map No. 3-F at 1034 N Wells St

Committee(s) Assignment: Committee on Zoning, Landmarks and Building Standards

ORDINANCE

Be It Ordained by the City Council of the City of Chicago:

SECTION 1. That the Chicago Zoning Ordinance be amended by changing all the Institutional Planned Development Number 670 symbols and indications as shown on Map Number 3-F in the area bounded by:

West Hill Street; North Wells Street; West Oak Street; a parallel line 304.5 feet west of North Wells Street; a parallel line 370 feet north of West Oak Street; a parallel 543.61 feet west of North Wells Street; a parallel line 384.34 north of West Oak Street; a parallel line 496.46 feet west of North Wells Street; and West Hill Street ("Property")

to the designation of Institutional Planned Development No. 670, as amended, which is hereby established in the area above described, subject to such use and bulk regulations as set forth in the Plan of Development herewith attached and made a part of thereof and to no others.

SECTION 2. This ordinance shall be in force and effect from and after its passage and due publication.

Alderman Walter Burnett, Jr.

FINAL

INSTITUTIONAL PLANNED DEVELOPMENT No. 670, as amended BULK REGULATION AND DATA TABLE

Gross Site Area: 228,000 SF

178,215 SF Net Site Area:

Maximum Floor Area Ratio: 1.3

Minimum Number of Off-Street

Loading Spaces: 1

50 Minimum Number of Off-Street

Parking Spaces:

Maximum Building Height: 75°

Minimum Required Setback: Per Site Plan

Applicants: Address:

Public Building Commission 1034 N. Wells Street April 2, 2014 July 17, 2014

Introduced Plan Commission:

FINAL

INSTITUTIONAL PLANNED DEVELOPMENT NO. 670, AS AMENDED PLANNED DEVELOPMENT STATEMENTS

- 1. The area delineated herein as Planned Development Number 670, As Amended, ("Planned Development") consists of approximately 178, 215 SF net square feet of property which is depicted on the attached Planned Development Boundary and Property Line Map ("Property") and is owned by the Chicago Board of Education. Alderman Walter Burnett and the Public Building Commission are co-applicants for this amendment (the "Applicants") The Public Building Commission is constructing the school on behalf of the Board of Education.
- 2. The requirements, obligations and conditions contained within this Planned Development shall be binding upon the Applicants, its successors and assigns and, if different than the Applicants, the legal title holders and any ground lessors. All rights granted hereunder to the Applicants shall inure to the benefit of the Applicant's successors and assigns and, if different than the Applicants, the legal title holder and any ground lessors. Furthermore, pursuant to the requirements of Section 17-8-0400 of the Chicago Zoning Ordinance, the Property, at the time of application for amendments, modifications or changes (administrative, legislative or otherwise) to this Planned Development are made, shall be under single ownership or designated control. Single designated control is defined in Section 17-8-0400 of the Zoning Ordinance.
- 3. All applicable official reviews, approvals or permits are required to be obtained by the Applicants or its successors, assignees or grantees. Any dedication or vacation of streets or alleys or grants of easements or any adjustment of the right-of-way shall require a separate submittal to the Department of Transportation on behalf of the Applicants or its successors, assign or grantees.

Any requests for grants of privilege, or any items encroaching on the public way, shall be in compliance with the Plans. Ingress or egress shall be pursuant to the Plans and may be subject to the review and approval of the Departments of Planning and Development. Closure of all or any public street or alley during demolition or construction shall be subject to the review and approval of the Department of Transportation.

All work proposed in the public way must be designed and constructed in accordance with the Department of Transportation Construction Standards for Work in the Public Way and in compliance with the Municipal Code of the City of Chicago. Prior to the issuance of any Part II approval, the submitted plans must be approved by the Department of Transportation.

Applicants: Address: Public Building Commission

Introduced

1034 N. Wells Street April 2, 2014

Plan Commission:

July 17, 2014

FINAL

- 4. This Plan of Development consists of 15 Statements: a Bulk Regulations Table; an Existing Zoning Map; an Existing Land-Use Map; a Planned Development Boundary and Property Line Map; Site Plan; Drop Off Plan; Landscape Plan; Sustainability Site Plan; Building Elevations (North, South, East and West); dated July 17, 2014 submitted herein. Full-sized copies of the Site Plan, Landscape Plan and Building Elevations are on file with the Department of Planning and Development. In any instance where a provision of this Planned Development conflicts with the Chicago Building Code, the Building Code shall control. This Planned Development conforms to the intent and purpose of the Zoning Ordinance, and all requirements thereto, and satisfies the established criteria for approval as a Planned Development. In case of a conflict between the terms of this Planned Development Ordinance and the Zoning Ordinance, this Planned Development Ordinance shall control.
- 5. The following uses are allowed in the area delineated herein as an Institutional Planned Development: educational and recreational facilities, accessory parking (50 spaces located on an off-site parking lot) and related uses incidental thereto.
- 6. On-Premise signs and temporary signs, such as construction and marketing signs, shall be permitted within the Planned Development, subject to the review and approval of the Department of Planning and Development. Off-Premise signs are prohibited within the boundary of the Planned Development.
- 7. For purposes of height measurement, the definitions in the Zoning Ordinance shall apply. The height of any building shall also be subject to height limitations, if any, established by the Federal Aviation Administration.
- 8. The maximum permitted Floor Area Ratio ("FAR") for the site shall be in accordance with the attached Bulk Regulations Table. For the purposes of FAR calculations and measurements, the definitions in the Zoning Ordinance shall apply. The permitted FAR identified in the Bulk Regulations Table has been determined using a Net Site Area of 178,215 square feet.
- 9. Upon review and determination, "Part II Review", pursuant to Section 17-13-0610 of the Zoning Ordinance, a Part II Review Fee shall be assessed by the Department of Planning and Development. The fee, as determined by staff at the time, is final and binding on the Applicants and must be paid to the Department of Revenue prior to the issuance of any Part II approval.
- 10. The Site and Landscape Plans shall be in substantial conformance with the Landscape Ordinance and any other corresponding regulations and guidelines. Final landscape plan review and approval will be by the Department of Planning and Development. Any interim reviews associated with site plan review or Part II reviews, are conditional until final Part II approval.

Applicants: Address

Public Building Commission


Introduced:

1034 N. Wells Street April 2, 2014

Plan Commission

July 17, 2014

- 11. The Applicants shall comply with Rules and Regulations for the Maintenance of Stockpiles promulgated by the Commissioners of the Departments of Streets and Sanitation, Environment and Buildings, under Section 13-32-125 of the Municipal Code, or any other provision of that Code.
- 12. The terms and conditions of development under this Planned Development ordinance may be modified administratively, pursuant to section 17-13-0611-A of the Zoning Ordinance by the Zoning Administrator upon the application for such a modification by the Applicants, its successors and assigns and, if different than the Applicants, the legal title holders and any ground lessors.
- 13. The Applicants acknowledges that it is in the public interest to design, construct and maintain the project in a manner which promotes, enables and maximizes universal access throughout the Property. Plans for all buildings and improvements on the Property shall be reviewed and approved by the Mayor's Office for People with Disabilities to ensure compliance with all applicable laws and regulations related to access for persons with disabilities and to promote the highest standard of accessibility.
- 14. The Applicants acknowledges that it is in the public interest to design, construct, renovate and maintain all buildings in a manner that provides healthier indoor environments, reduces operating costs and conserves energy and natural resources. The applicant has agreed to provide a bio-swale along a portion of the southern boundary of the property to satisfy the City of Chicago's Sustainable Policy requirements.
- 15. This Planned Development shall be governed by Section 17-13-0612 of the Zoning Ordinance. Should this Planned Development ordinance lapse, the Commissioner of the Department of Planning and Development shall initiate a Zoning Map Amendment to rezone the property to Planned Development No. 670 approved on April 29, 1998.




INSTITUTIONAL PLANNED DEVELOPMENT #670 WALTER PAYTON COLLEGE PREPARATORY H.S. ANNEX **AMENDMENT TO**

APPLICANT PUBLIC BUILDING COMMISSION OF CHICAGO

ADORESS 1034 N. WELLS STREET CHICAGO, IL 60610

KOO AND ASSOCIATES LTD 53 W JACKSON BLVD SUITE 215 CHICAGO IL 60604 312- 235-0920 PH

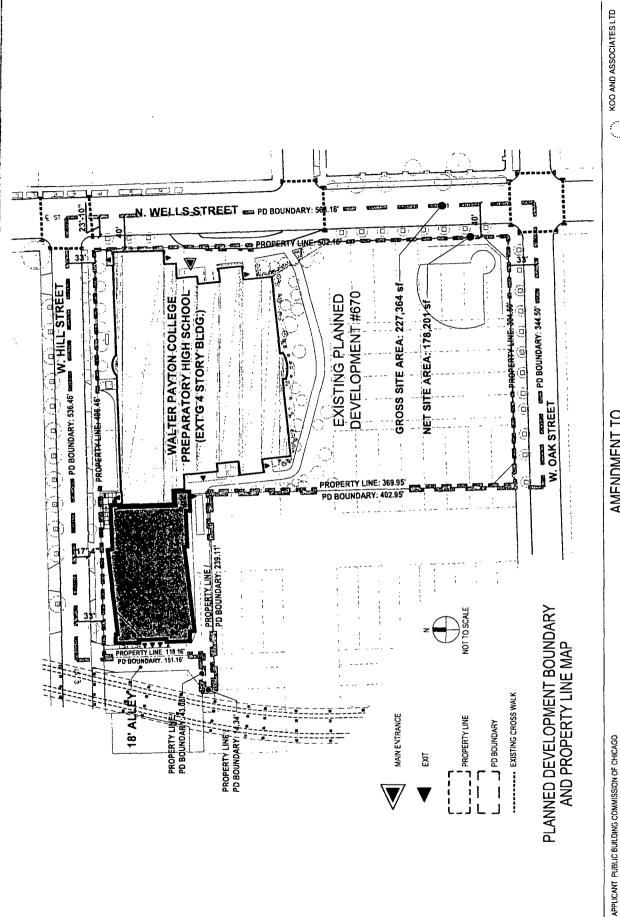
DATE: JULY 17, 2014



INSTITUTIONAL PLANNED DEVELOPMENT #670 WALTER PAYTON COLLEGE PREPARATORY H.S. ANNEX AMENDMENT TO

ADDRESS 1034 N. WELLS STREET CHICAGO, IL 60610

DATE. JULY 17, 2014

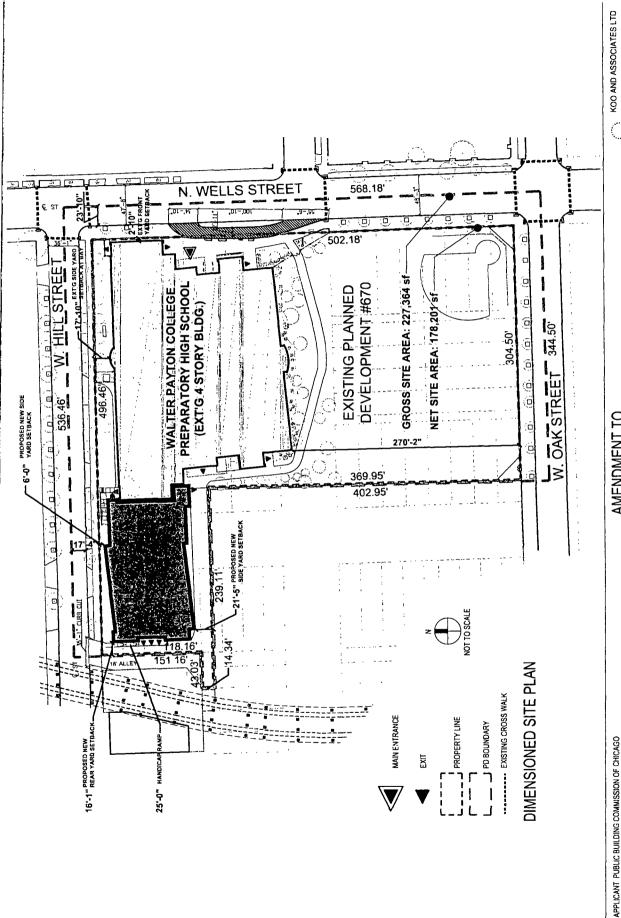


AMENDMENT TO INSTITUTIONAL PLANNED DEVELOPMENT #670 WALTER PAYTON COLLEGE PREPARATORY H.S. ANNEX

ADDRESS 1034 N. WELLS STREET CHICAGO, IL 60610

53 W JACKSON BLVD SUITE 215 CHICAGO IL 60604 312- 235-0920 PH

DATE. JULY 17, 2014

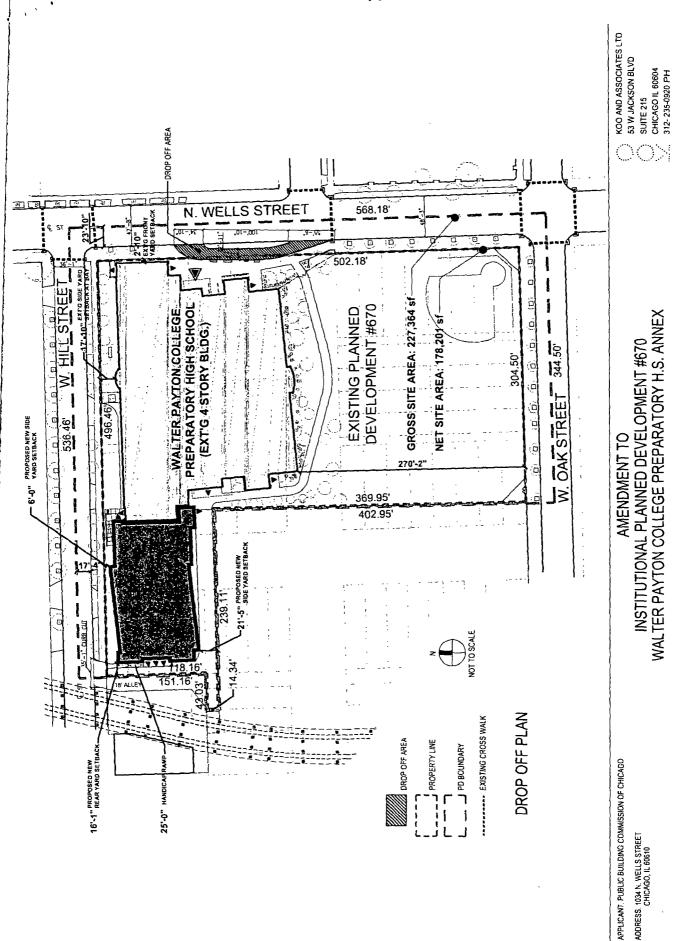


AMENDMENT TO INSTITUTIONAL PLANNED DEVELOPMENT #670 WALTER PAYTON COLLEGE PREPARATORY H.S. ANNEX

AODRESS 1034 N. WELLS STREET CHICAGO, IL 60610

53 W JACKSON BLVD SUITE 215 CHICAGO IL 60604 312- 235-0920 PH

DATE JULY 17, 2014

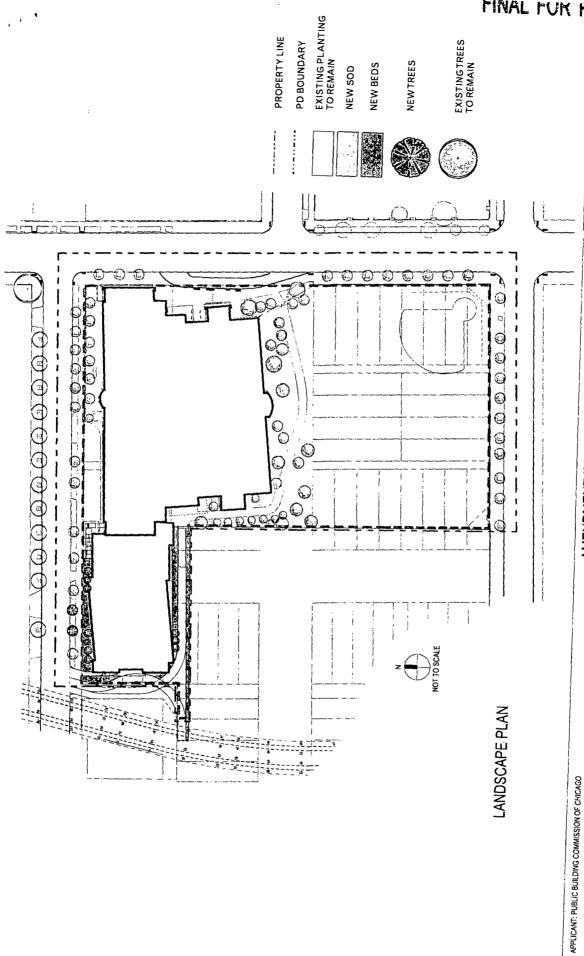


ADDRESS, 1034 N. WELLS STREET CHICAGO, IL 60610

DATE JULY 17, 2014

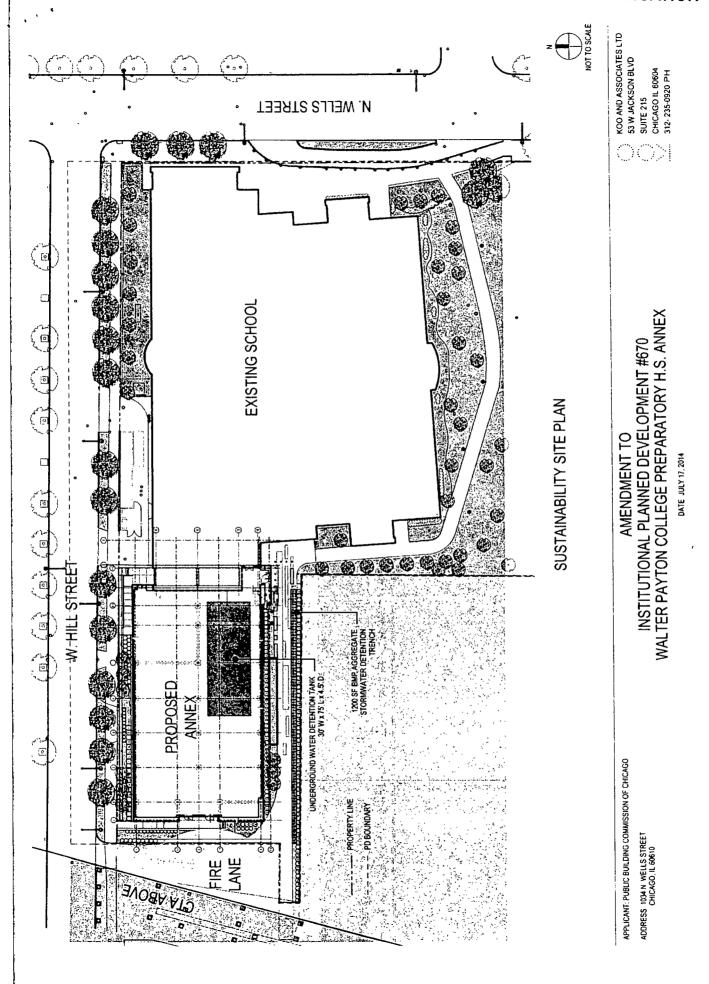
LINAL LOK LARTICATION

KOO AND ASSOCIATES LTD 53 W JACKSON BLVD SUITE 215 CHICAGO IL 60604 312- 235-0920 PH



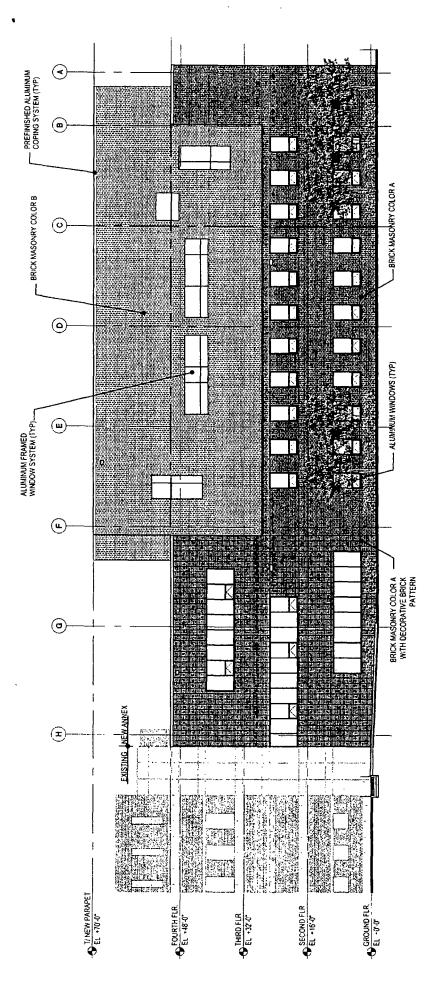
AMENDMENT TO
INSTITUTIONAL PLANNED DEVELOPMENT #670
WALTER PAYTON COLLEGE PREPARATORY H.S. ANNEX

ADDRESS: 1034 N WELLS STREET CHICAGO, IL 60610 DATE, JULY 17, 2014



KOO AND ASSOCIATES LTD 53 W JACKSON BLVD

SUITE 215 CHICAGO IL 60604 312- 235-0920 PH

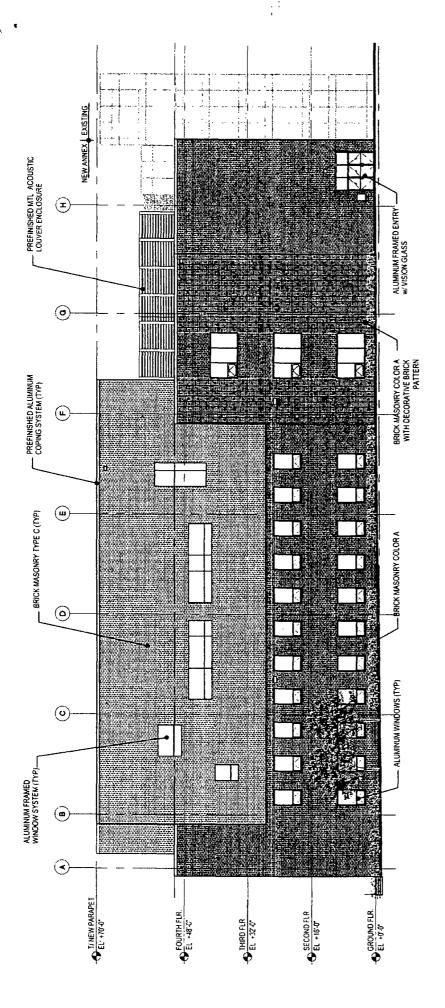


NORTH ELEVATION

AMENDMENT TO INSTITUTIONAL PLANNED DEVELOPMENT #670 WALTER PAYTON COLLEGE PREPARATORY H.S. ANNEX

APPLICANT, PUBLIC BUILDING COMMISSION OF CHICAGO

ADDRESS: 1034 N. WELLS STREET CHICAGO, 1L 60610 DATE. JULY 17, 2014



SOUTH ELEVATION

INSTITUTIONAL PLANNED DEVELOPMENT #670 WALTER PAYTON COLLEGE PREPARATORY H.S. ANNEX AMENDMENT TO

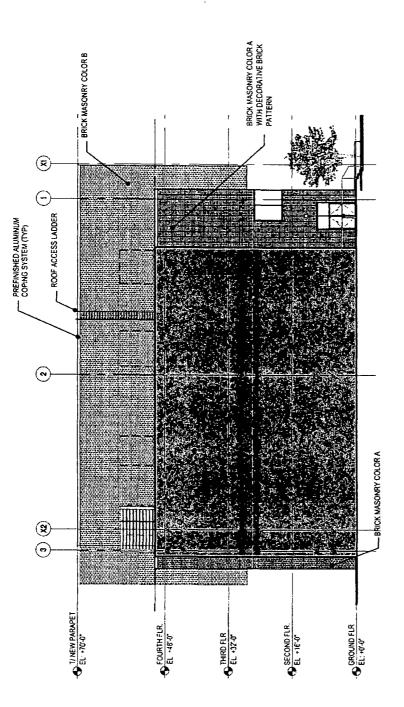
APPLICANT, PUBLIC BUILDING COMMISSION OF CHICAGO

ADDRESS 1034 N. WELLS STREET CHICAGO, IL 60610

DATE JULY 17, 2014

KOO AND ASSOCIATES LTD 53 W JACKSON BLVD

SUITE 215 CHICAGO IL 60604 312- 235-0920 PH



EAST ELEVATION

APPLICANT, PUBLIC BUILDING COMMISSION OF CHICAGO

ADDRESS 1034 N, WELLS STREET CHICAGO, IL 60610

INSTITUTIONAL PLANNED DEVELOPMENT #670 WALTER PAYTON COLLEGE PREPARATORY H.S. ANNEX AMENDMENT TO DATE JULY 17, 2014

KOO AND ASSOCIATES LTD 53 W JACKSON BLVD SUITE 216 CHICAGO IL 60604 312: 235-0920 PH

CHICAGO IL 60604 312- 235-0920 PH

KOO AND ASSOCIATES LTD 53 W JACKSON BLVD SUITE 215

SIGNAGE (RELOCATED FROM WEST FACADE OF EXT'G BUILDING) (§) BRICK MASONRY COLOR A
--- WITH DECORATIVE BRICK
PATTERN (0) BRICK MASONRY COLOR 8

- WITH DECORATIVE BRICK
PATTERN BRICK MASONRY COLOR B **@** PREFINISHED ALUMINUM COPING SYSTEM (TYP) <u>R</u> METAL HANDRAIL AND CONCRETE RAMP TI NEW PARAPET GROUND FLR. FOURTH FLR EL +48-0" SECOND FLR EL -16-0* THIRD FLR EL +32-0"

į.

ţ

WEST ELEVATION

AMENDMENT TO INSTITUTIONAL PLANNED DEVELOPMENT #670 WALTER PAYTON COLLEGE PREPARATORY H.S. ANNEX

DATE JULY 17, 2014

APPLICANT PUBLIC BUILDING COMMISSION OF CHICAGO ADDRESS 1034 N. WELLS STREET CHICAGO, IL 60610