

City of Chicago



SO2014-2318

Office of the City Clerk

Document Tracking Sheet

Meeting Date: 4/2/2014

Sponsor(s): City Clerk (transmitted by)

Type: Ordinance

Title: Zoning Reclassification Map No. 1-F at 141-171 W Erie St,

630-648 N LaSalle St, 140-170 W Ontario St and 629-649 N

Wells St - App No. 17981

Committee(s) Assignment: Committee on Zoning, Landmarks and Building Standards

ORDINANCE

BE IT ORDAINED BY THE CITY COUNCIL OF THE CITY OF CHICAGO

publication.

SECTION 1: Title 17 of the Municipal Code of Chicago, the Chicago Zoning Ordinance is hereby amended by changing all the DX-7 Downtown Mixed-Use District symbols and indications as shown on Map No. 1-F in an area bounded by:

West Eric Street; North LaSalle Street; West Ontario Street; North Wells Street to the designation of Residential Business Planned Development No. _____, which is hereby established in the area above described, subject to such use and bulk regulations as are set forth in the Plan of Development herewith attached and made a part thereof and to no others.

SECTION 2: This Ordinance shall be in force and effect from after its passage and due

BULK REGULATIONS TABLE

EXISTING ZONING: DX-7

NET SITE AREA: 67,177 SF

MAXIMUM ALLOWABLE FAR: 7.00 (470,239 SF)

UPPER LEVEL SETBACK BONUS: 0.84 (56,429 SF)

AFFORDABLE HOUSING BONUS: 1.00 (67,177 SF)

ADOPT-A-LANDMARK BONUS: 1.06 (71,208 SF)

TOTAL FAR WITH BONUSES: 9.90

665,052 SF MAXIMUM ALLOWABLE FAR:

MAXIMUM RESIDENTIAL UNITS: 450

PARKING:

RESIDENTIAL PARKING: 121 SPACES OFFICE PARKING: 47 SPACES NON-ACCESSORY PARKING: 51 SPACES MINIMUM TOTAL PD PARKING: 219 SPACES

LOADING BERTHS:

NEW: (2) 10' X 25 **EXISTING:** (1) 20' X 70"

PROPOSED BUILDING HEIGHT: 418' FROM GRADE

BIKE PARKING: MINIMUM 155 SPACES

A - BULK REGULATIONS TABLE

167 W. ERIE - PLANNED DEVELOPMENT EXHIBITS

APPLICANT: MAC West LLC DATE: 08/21/14 ADDRESS: 167 W. ERIE / 640 N. LaSALLE STREET

SK-31.02-R9

RESIDENTIAL BUSINESS PLANNED DEVELOPMENT NO.______ PLAN OF DEVELOPMENT STATEMENTS

- 1. The area delineated herein as Residential Business Planned Development No. _______

 consists of approximately 67,177 square feet of property which is depicted on the attached Planned Development Boundary and Property Line Map ("Property") and is owned or controlled by the Applicant, MAC West, LLC.
- 2. The requirements, obligations and conditions contained within this Planned Development shall be binding upon the Applicant, its successors and assigns and, if different than the Applicant, the legal title holders and any ground lessors. All rights granted hereunder to the Applicant shall inure to the benefit of the Applicant's successors and assigns and, if different than the Applicant, the legal title holder and any ground lessors. Furthermore, pursuant to the requirements of Section 17-8-0400 of the Chicago Zoning Ordinance, the Property, at the time applications for amendments, modifications or changes (administrative, legislative or otherwise) to this Planned Development are made, shall be under single ownership or under single designated control. Single designated control is defined in Section 17-8-0400 of the Zoning Ordinance.
- 3. All applicable official reviews, approvals or permits are required to be obtained by the Applicant or its successors, assignees, or grantees. Any dedication or vacation of streets or alleys, or grants of easements, or adjustments of right-of-way, shall require a separate submittal to the Department of Transportation on behalf of the Applicant or its successors, assignees, or grantees.

APPLICANT: MAC WEST, LLC

ADDRESS: 141-171 WEST ERIE STREET, 630-648 NORTH LASALLE STREET, 140-170

WEST ONTARIO STREET, 629-649 NORTH WELLS STREET, CHICAGO,

ILLINOIS

INTRODUCED: APRIL 2, 2014 PLAN COMMISSION: August 21, 2014

FINAL

Any requests for grants of privilege, or any items encroaching on the public way, shall be

in compliance with the Plans.

Ingress or egress shall be pursuant to the Plans and may be subject to the review and

approval of the Departments of Planning and Development and Transportation. Closure

of all or any public street or alley during demolition or construction shall be subject to the

review and approval of the Department of Transportation.

All work proposed in the public way must be designed and constructed in accordance

with the Department of Transportation Construction Standards for Work in the Public

Way and in compliance with the Municipal Code of the City of Chicago. Prior to the

issuance of any Part II approval, the submitted plans must be approved by the

Department of Transportation.

Applicant shall make the following improvements:

Installation of a traffic signal at Wells and Superior.

Installation of countdown signals at: Wells and Huron, Wells and Erie, Wells and

Ontario, LaSalle and Ontario.

Installation of a replacement light pole (existing light pole on a concrete podium)

on the south side of Superior Street, west of LaSalle.

The above infrastructure improvements shall be completed prior to the granting of the

final occupancy certificate.

APPLICANT:

MAC WEST, LLC

ADDRESS:

141-171 WEST ERIE STREET, 630-648 NORTH LASALLE STREET, 140-170

WEST ONTARIO STREET, 629-649 NORTH WELLS STREET, CHICAGO,

ILLINOIS

INTRODUCED:

APRIL 2, 2014

PLAN COMMISSION: August 21, 2014

FINAL

- 4. This Plan of Development consists of these seventeen (17) Statements; a Bulk Regulations and Data Table; an Upper Level Setback Analysis; an Existing Land Use Map; an Existing Zoning Map; a Property Line and Right of Way Adjustment Map; a Site Plan/First Floor/Landscape Plan; a Green Roof Diagram; and Building Elevations prepared by Loewenberg Architects dated August 21, 2014. Full size copies of the Site Plan, Landscape Plan and Building Elevations are on file with the Department of Planning and Development. In any instance where a provision of this Planned Development conflicts with the Chicago Building Code, the Building Code shall control. This Planned Development conforms to the intent and purpose of the Zoning Ordinance, and all requirements thereto, and satisfies the established criteria for approval as a Planned Development. In case of a conflict between the terms of this Planned Development Ordinance and the Zoning Ordinance, this Planned Development Ordinance shall control.
- 5. The following uses shall be allowed within the area herein delineated as Residential Business Planned Development: residential dwelling units, Animal Services, Artist Work or Sales Space, Body Art Services, Building Maintenance Services, Business Equipment Sales and Service, Business Support Services, Communication Service Establishments, Eating and Drinking Establishments, Financial Services, Food and Beverage Retail Sales, Liquor Store (package goods), Liquor Sales (as accessory use), Medical Service, Office, Personal Service, Repair or Laundry Service, Consumer, Retail Sales, General, Sports

APPLICANT:

MAC WEST, LLC

ADDRESS:

141-171 WEST ERIE STREET, 630-648 NORTH LASALLE STREET, 140-170

WEST ONTARIO STREET, 629-649 NORTH WELLS STREET, CHICAGO,

ILLINOIS

INTRODUCED: APRIL 2, 2014 PLAN COMMISSION: August 21, 2014

- and Recreation, Participant (Entertainment Cabaret, Outdoor, Indoor, and Children's Play Center), Vehicle Sales and Service, Auto Supply/Accessory Sales, accessory and non-accessory parking, and accessory uses.
- On-Premise signs and temporary signs, such as construction and marketing signs, shall be permitted within the Planned Development, subject to the review and approval of the Department of Planning and Development. Currently there is an On-Premise sign that exists within the boundaries of the Planned Development which currently reads "Effen Vodka," representing a tenant in the existing office building. This On-Premise sign shall be permitted to remain at the existing location. The sign is a wall sign measuring 162' 0" by 18' 9", front lit from below with 13 fixtures. The height to the top of the sign from grade is 91' 4". Off-Premise signs are prohibited within the boundary of the Planned Development.
- 7. For purposes of height measurement, the definitions in the Zoning Ordinance shall apply.

 The height of any building shall also be subject to height limitations, if any, established by the Federal Aviation Administration.
- 8. The maximum permitted Floor Area Ratio ("FAR") for the site shall be in accordance with the attached Bulk Regulations and Data Table. For the purposes of FAR calculations and measurements, the definitions in the Zoning Ordinance shall apply. The permitted FAR identified in the Bulk Regulations and Data Table has been determined using a Net Site Area of 67,177 square feet.

APPLICANT:

MAC WEST, LLC

ADDRESS:

141-171 WEST ERIE STREET, 630-648 NORTH LASALLE STREET, 140-170

WEST ONTARIO STREET, 629-649 NORTH WELLS STREET, CHICAGO,

ILLINOIS

INTRODUCED: APRIL 2, 2014 PLAN COMMISSION: August 21, 2014 Base FAR:

7.0

The improvements to be constructed on the Property will utilize the following series of FAR Bonuses:

Upper Level Setback:

0.84

Affordable Housing:

1.00

Adopt-a-Landmark:

1.06

TOTAL FAR:

9.90

9. The Applicant acknowledges and agrees that this Planned Development triggers the requirements of Section 2-45-110 of the Municipal Code (the "Affordable Housing Ordinance" or "AHO") under Section 2-45-110 (b)(4)(iii) because this is a planned development in a Downtown District and Applicant is taking a zoning density bonus pursuant to Section 17-4-1004-B, this Planned Development triggers the requirements of Section 2-45-10 of the Municipal Code (the "Affordable Housing Ordinance" or "AHO"). Any developer of a "residential housing project" within the meaning of the AHO ("Residential Project") must: (i) develop affordable housing units as part of the Residential Project; (ii) pay a fee in lieu of the development of affordable housing units; or (iii) any combination of (i) and (ii). The Applicant further acknowledges and agrees that, pursuant to Section 17-4-1004-B of the Zoning Code, the Applicant has requested an increase in the floor area ratio for the Property as set forth in the bonus worksheet required under Section 17-4-1003-D and attached hereto as Exhibit A ("Bonus Worksheet"). Any developer of a building receiving an affordable housing floor area

APPLICANT:

MAC WEST, LLC

ADDRESS:

141-171 WEST ERIE STREET, 630-648 NORTH LASALLE STREET, 140-170

WEST ONTARIO STREET, 629-649 NORTH WELLS STREET, CHICAGO,

ILLINOIS

INTRODUCED:

APRIL 2, 2014

PLAN COMMISSION: August 21, 2014

FINAL

bonus ("Eligible Building") must either provide on-site affordable housing units or make a cash payment to the City's Affordable Housing Opportunity Fund. If a planned development is subject to both sections (2-45-10 and 17-4-1004-B), the developer may elect to satisfy the AHO requirements by complying with the affordable housing bonus provided for in Section 17-4-1004. Applicant has elected to comply with Section 17-4-1004 and has elected to make a cash payment in lieu of providing on-site affordable housing units. In accordance with the formulas set forth in Section 17-4-1004-C and the Bonus Worksheet, the Applicant acknowledges and agrees that it must make a cash payment in the amount of \$2,310,888.80 ("Cash Payment"). The Applicant must make the required Cash Payment before the issuance of any building permits for the Eligible Building, including, without limitation, excavation or foundation permits, and must comply with all applicable affordable housing standards and requirements set forth in Section 17-4-1004, the terms of which are incorporated herein by this reference.

10. The Applicant has identified the Adopt-a-Landmark Bonus for this Planned Development and it involves a floor area bonus under the Chicago Zoning Ordinance pursuant to Sect.

17-4-1022 of the Municipal Code (the "Adopt-a-Landmark FAR Bonus") for "adopting" the Bush Temple of Music at 100 West Chicago Avenue/800 North Clark Street (the "Landmark Building"), a designated Chicago Landmark. The Commissioner of the Department of Planning and Development acting on behalf of the City of Chicago and the Commission on Chicago Landmarks is authorized to (a) enter into an agreement with the

APPLICANT: MAC WEST, LLC

ADDRESS: 141-171 WEST ERIE STREET, 630-648 NORTH LASALLE STREET, 140-170

WEST ONTARIO STREET, 629-649 NORTH WELLS STREET, CHICAGO,

ILLINOIS

INTRODUCED: APRIL 2, 2014 PLAN COMMISSION: August 21, 2014

FINAL

owner of the Landmarks Building or its successor regarding the manner in which the funds for the renovation work in the Landmark Project will be used; and (b) approve, as necessary, any minor modifications to the Landmark Project Scope of Work and Budget otherwise consistent with the purposes and requirements of the Adopt-a-Landmark FAR Bonus and Landmark Guidelines and be subject to the review and acceptance of the Department of Planning and Development. In acknowledgment of the benefit conveyed to the planned development project as the result of the Adopt-a-Landmark FAR Bonus, the Applicant agrees not to seek any waiver of permit fees for the project pursuant to Section 2-120-815 of the Chicago Municipal Code.

- 11. Upon review and determination, "Part II Review", pursuant to Section 17-13-0610 of the Zoning Ordinance, a Part II Review Fee shall be assessed by the Department of Planning and Development. The fee, as determined by staff at the time, is final and binding on the Applicant and must be paid to the Department of Revenue prior to the issuance of any Part II approval.
- 12. The Site and Landscape Plans shall be in substantial conformance with the Landscape Ordinance and any other corresponding regulations and guidelines. Final landscape plan review and approval will be by the Department of Planning and Development. Any interim reviews associated with site plan review or Part II reviews, are conditional until final Part II approval.
- 13. The Applicant shall comply with Rules and Regulations for the Maintenance of Stockpiles promulgated by the Commissioners of the Departments of Streets and Sanitation, Environment and Buildings, under Section 13-32-125 of the Municipal

APPLICANT:

MAC WEST, LLC

ADDRESS:

141-171 WEST ERIE STREET, 630-648 NORTH LASALLE STREET, 140-170

WEST ONTARIO STREET, 629-649 NORTH WELLS STREET, CHICAGO,

ILLINOIS

INTRODUCED:

APRIL 2, 2014

PLAN COMMISSION: August 21, 2014

FINAL

FINAL FOR PUBLICATION

Code, or any other provision of that Code.

14. The terms and conditions of development under this Planned Development ordinance

may be modified administratively, pursuant to Section 17-13-0611-A of the Zoning

Ordinance by the Zoning Administrator upon the application for such a modification by

the Applicant, its successors and assigns and, if different than the Applicant, the legal

title holders and any ground lessors.

15. The Applicant acknowledges that it is in the public interest to design, construct and

maintain the project in a manner which promotes, enable and maximizes universal access

throughout the Property. Plans for all buildings and improvements on the Property shall

be reviewed and approved by the Mayor's Office for People with Disabilities to ensure

compliance with all applicable laws and regulations related to access for persons with

disabilities and to promote accessibility.

16. The Applicant acknowledges that it is in the public interest to design, construct, renovate

and maintain all buildings in a manner that provides healthier indoor environments,

reduces operating costs and conserves energy and natural resources. At the time of a

hearing before the Chicago Plan Commission, all developments must be in substantial

compliance with the current City of Chicago Sustainable Development Policy set forth by

the Department of Planning and Development. The project will be LEED certified and

will provide a 29,559 square foot green roof to cover at least 50% of the net roof area of

all new building area. "Net roof area" is defined as total roof area minus any required

perimeter setbacks, roof top structures, and roof-mounted equipment.

APPLICANT:

MAC WEST, LLC

ADDRESS:

141-171 WEST ERIE STREET, 630-648 NORTH LASALLE STREET, 140-170

WEST ONTARIO STREET, 629-649 NORTH WELLS STREET, CHICAGO,

ILLINOIS

INTRODUCED:

APRIL 2, 2014

PLAN COMMISSION: August 21, 2014

FINAL

17. Unless construction of the new improvements contemplated in this Planned Development has commenced within six (6) years following adoption of this Planned Development, and unless completion is thereafter diligently pursued, then this Planned Development shall expire and the zoning of the property shall automatically revert to the DX-7 Downtown Mixed-Use District classification.

APPLICANT:

MAC WEST, LLC

ADDRESS:

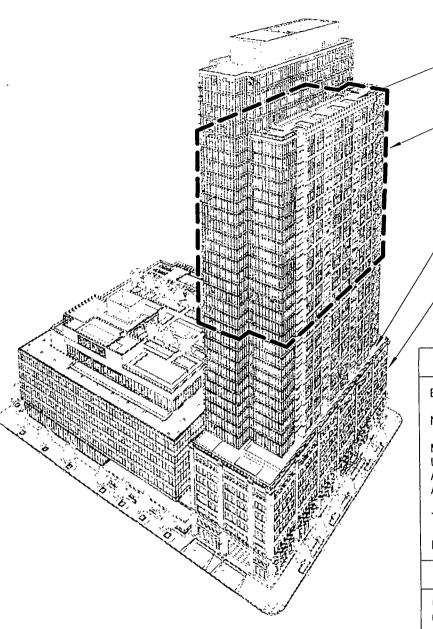
141-171 WEST ERIE STREET, 630-648 NORTH LASALLE STREET, 140-170

WEST ONTARIO STREET, 629-649 NORTH WELLS STREET, CHICAGO,

ILLINOIS

INTRODUCED: PLAN COMMISSION: August 21, 2014

APRIL 2, 2014



SETBACK = 9,736 SF APPLIES TO 4 FLOORS

FLOORS OBTAINED BY FAR BONUSES: 16

SETBACK = 4,701 SF APPLIES TO 22.47 FLOORS

RESIDENTIAL UNITS OCCUPY ALL OR A PORTION OF PODIUM LEVELS 02, 03 AND 08

FAR ANALYSIS:

EXISTING ZONING:

DX-7

NET SITE AREA:

67,177 SF

 MAXIMUM ALLOWABLE FAR (AND AREA) :
 7.00 (470,239 SF)

 UPPER LEVEL SETBACK BONUS:
 0.84 (56,429 SF)

 AFFORDABLE HOUSING BONUS:
 1.00 (67,177 SF)

 ADOPT-A-LANDMARK BONUS:
 1.06 (71,208 SF)

TOTAL FAR WITH BONUSES:

9.90

MAXIMUM ALLOWABLE FAR AREA:

665,052 SF

UPPER LEVEL SETBACK ANALYSIS:

UPPER LEVEL SETBACK BONUS FAR (MAXIMUM 1.0): 0.3 X SUM OF SETBACK AREAS ON EACH FLOOR / SITE AREA =

LEVEL E7 SETBACK AREA: 13,156 SF 0.3 X 1 FLOOR X 13,156 SF / 67,177 SF = 0.059

LEVEL E8 SETBACK AREA: 17,793 SF 0.3 X 1 FLOOR X 17,793 SF / 67,177 SF = 0.079

LEVEL 09 SETBACK AREA (L09 - L35): 4,701 SF 0.3 X 22.47 FLOORS X 4,701 SF / 67,177 SF = 0.472

LEVEL 36 SETBACK AREA (L36 - L39): 9,736 SF 0.3 X 4 FLOORS X 9,736 SF / 67,177 SF = 0.174

LEVEL 40 MECHANICAL SETBACK AREA: 12,261 SF 0.3 X 1 FLOOR X 12,261 SF / 67,177 SF = 0.055

TOTAL UPPER LEVEL SETBACK = 0.84

B - UPPER LEVEL SETBACK ANALYSIS

167 W. ERIE - PLANNED DEVELOPMENT EXHIBITS

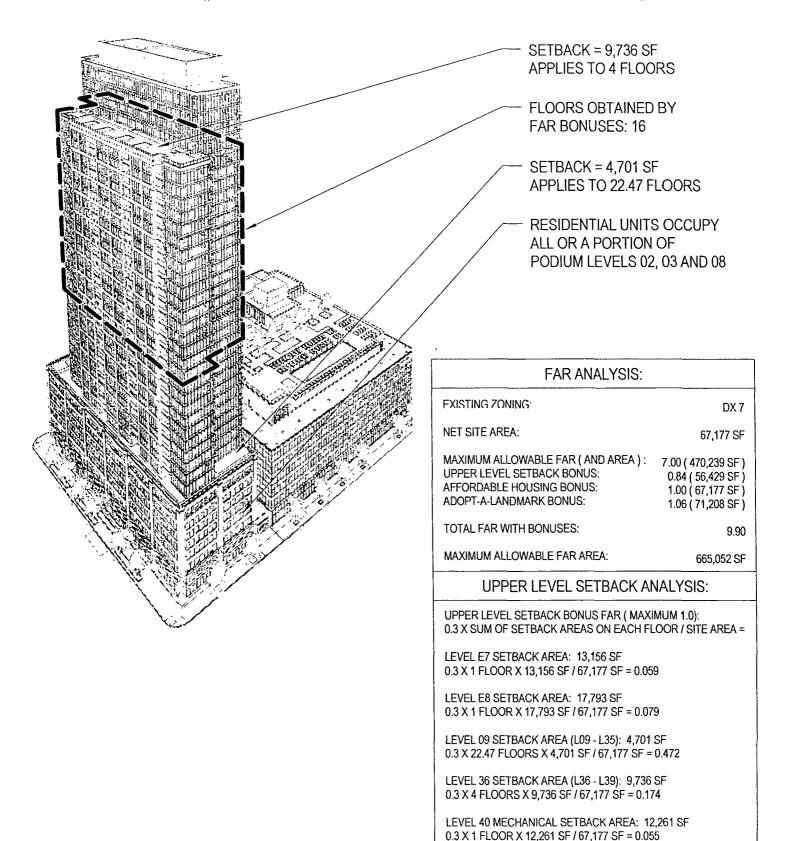
APPLICANT: MAC West LLC

ADDRESS: 167 W. ERIE / 640 N. LaSALLE STREET

DATE:

08/21/14

SK-31.03-R8



B.1 - UPPER LEVEL SETBACK ANALYSIS

167 W. ERIE - PLANNED L	DEVELOPMENT EXHIBITS
-------------------------	----------------------

APPLICANT: MAC West LLC

ADDRESS: 167 W. ERIE / 640 N LaSALLE STREET

DATE:

TOTAL UPPER LEVEL SETBACK = 0.84

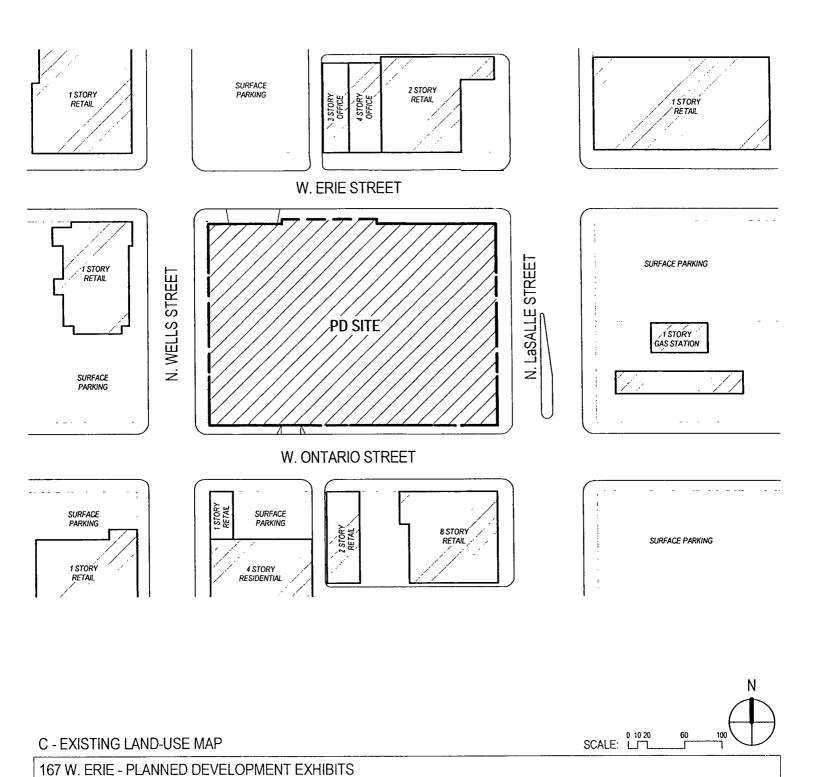
08/21/14

SK-31.04-R4

DATE:

08/21/14


SK-31.07-R4



APPLICANT: MAC West LLC

167 W. ERIE / 640 N. LaSALLE STREET

ADDRESS:



D - EXISTING ZONING MAP

167 W. ERIE - PLANNED DEVELOPMENT EXHIBITS

APPLICANT: MAC West LLC

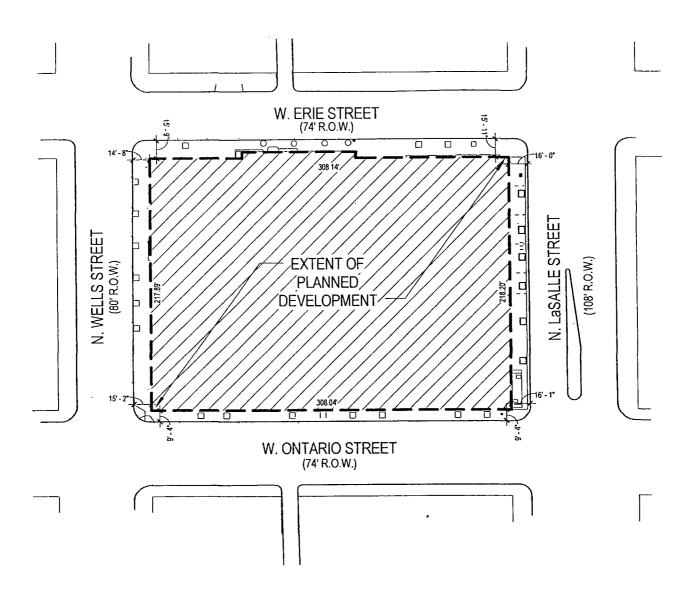
ADDRESS: 167 W. ERIE / 640 N. LaSALLE STREET

DATE:

08/21/14

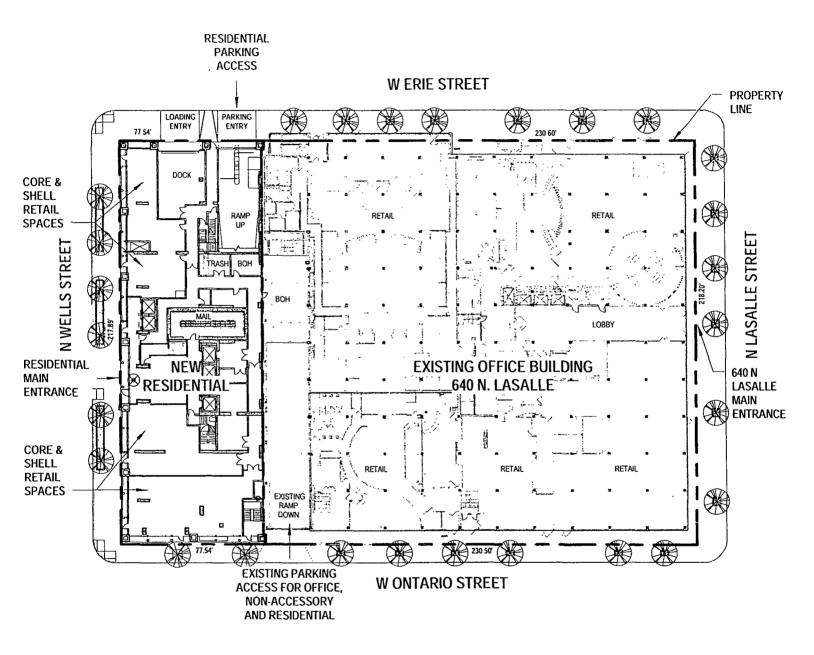
Ν

SK-31.08-R4

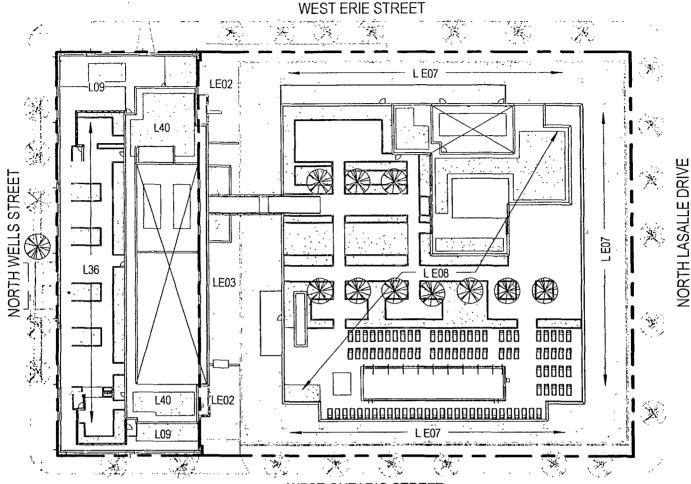


E - PROPERTY LINE AND RIGHT OF WAY ADJUSTMENTS

167 W. ER	IE - PLANNED DEVELOPMENT E	XHIBITS		
APPLICANT:	MAC West LLC		ATE:	08/21/14
ADDRESS:	167 W. ERIE / 640 N. LaSALLE STREET	1		SK-31.09-R4



F - SITE PLAN / FIRST FLOOR / LANDSCAPE PLAN 167 W. ERIE - PLANNED DEVELOPMENT EXHIBITS APPLICANT: MAC West LLC ADDRESS: 167 W. ERIE / 640 N LaSALLE STREET N SCALE: 0 5 10 30 50 DATE: 08/21/14 SK-31.10-R4



WEST ONTARIO STREET

GREEN ROOF CALCULATIONS:

TOTAL ROOF AREA: LESS MECHANICAL AREA: 64,144 SF

TOTAL NET ROOF AREA:

5,038 SF 59,106 SF

REQ'D (50% NET):

29,553 SF

GREEN ROOF AREA PROPOSED:

LEVEL 40: 1,812 SF
LEVEL 36: 2,584 SF
LEVEL 09: 1,853 SF
LEVEL E08: 13,126 SF
LEVEL E07: 8,444 SF
LEVEL E02: 1,740 SF

TATAL ADDEEN DAME DDADAGED

29,559 SF 50.01%

TOTAL GREEN ROOF PROPOSED:

G - GREEN ROOF DIAGRAM

SCALE:	0 5 10	30	50	D

167 W. ERIE - PLANNED DEVELOPMENT EXHIB	BITS
---	------

APPLICANT: MAC West LLC

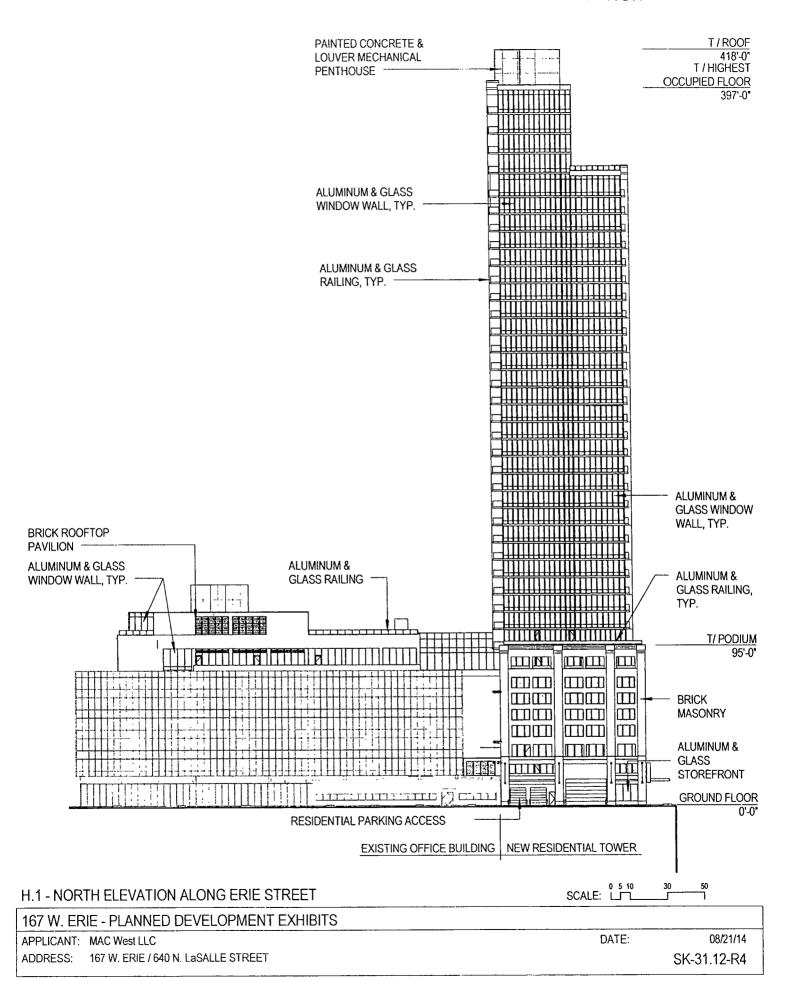
ADDRESS: 167 W. ERIE / 640 N. LaSALLE STREET


DATE:

08/21/14

N

SK-31.11-R4

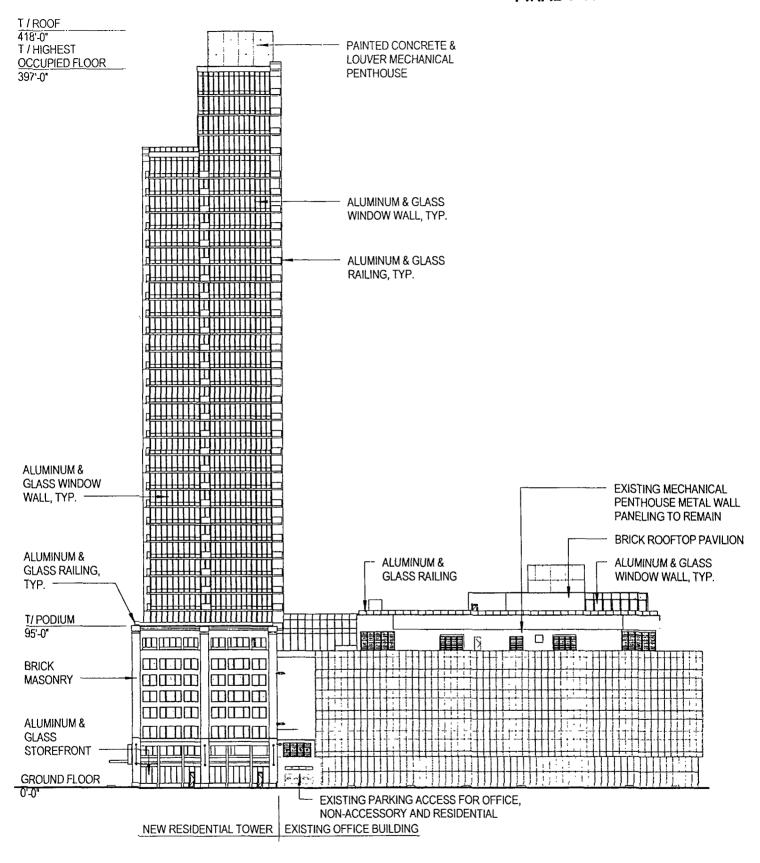




H.2 - WEST ELEVATION ALONG WELLS STREET

SCALE: 0 5 10 30 50

167 W. EF	RIE - PLANNED DEVELOPMENT EXHIBITS		
APPLICANT:	MAC West LLC	DATE:	08/21/14
ADDRESS:	167 W. ERIE / 640 N. LaSALLE STREET		SK-31.13-R4



H.3 - SOUTH ELEVATION ALONG ONTARIO STREET

167 W. ERIE - PLANNED DEVELOPMENT EXHIBITS

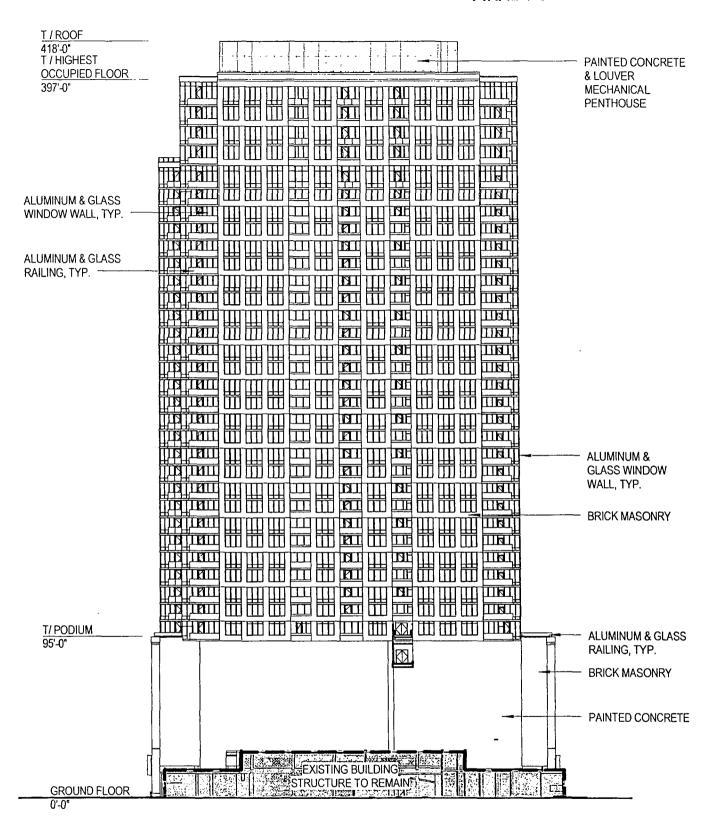
APPLICANT: MAC West LLC DATE: 08/21/14

ADDRESS: 167 W. ERIE / 640 N. LaSALLE STREET

SK-31.14-R4

50

SCALE: LTL



H.4 - EAST ELEVATION ALONG ALLEY

SCALE: 0 5 10 30 50

167 W. ERIE - PLANNED DEVELOPMENT EXHIBITS

APPLICANT: MAC West LLC

ADDRESS: 167 W. ERIE / 640 N. LaSALLE STREET

DATE:

08/21/14

SK-31.15-R4