

City of Chicago



O2014-8025

Office of the City Clerk Document Tracking Sheet

Meeting Date: 10/8/2014

Sponsor(s): City Clerk (transmitted by)

Type: Ordinance

Title: Zoning Reclassification Map No. 26-A at 10344-10476 S

Indianapolis Ave, 3900-3916 E 104th St and 3920-3966 E

105th St - App No. 18186

Committee(s) Assignment: Committee on Zoning, Landmarks and Building Standards

<u>ORDINANCE</u>

BE IT ORDAINED BY THE CITY COUNCIL OF THE CITY OF CHICAGO:

SECTION 1. Title 17, of the Municipal Code of Chicago, the Chicago Zoning Ordinance be amended by changing all the C1-1 Neighborhood Commercial District and M1-1 Limited Manufacturing/Business Park District symbols and indications as shown on Map No. 26-A in the area bounded by

beginning at a line 255.96 feet northwest of the intersection of South Indianapolis Avenue and East 104th Street, as measured along the southwest right-of-way line of South Indianapolis Avenue and perpendicular thereto; South Indianapolis Avenue; East 105th Street; a line 205 feet east of and parallel to South Avenue E; East 104th Street or the line thereof if extended; and the alley next southwest of and parallel to South Indianapolis Avenue (ToB),

to those of a RS3 Residential Single-Unit (Detached House) District and a corresponding use district is hereby established in the area above described.

SECTION 2. That the Chicago Zoning Ordinance be amended by changing all the RS3 Residential Single-Unit (Detached House) District symbols and indications within the area herein above as Institutional Planned Development Number _____, which is hereby established in the area above described, subject to such use and bulk regulations as are set forth in the Plan of Development herewith attached and made a part thereof and to no others.

SECTION 3. This ordinance shall be in force and effect from and after its passage and due publication.

Applicant:

Public Building Commission of Chicago

Addresses:

3930 East 105th Street

Date:

October 8, 2014

INSTITUTIONAL PLANNED DEVELOPMENT STATEMENTS

- 1. The area delineated herein as Planned Development Number , ("Planned Development") consists of approximately 239,960 SF net square feet of property which is depicted on the attached Planned Development Boundary and Property Line Map ("Property") and is owned or controlled by the Applicant, Public Building Commission, in trust for use of Schools.
- 2. The requirements, obligations and conditions contained within this Planned Development shall be binding upon the Applicant, its successors and assigns and, if different than the Applicant, the legal title holders and any ground lessors. All rights granted hereunder to the Applicant shall inure to the benefit of the Applicant's successors and assigns and, if different than the Applicant, the legal title holder and any ground lessors. Furthermore, pursuant to the requirements of Section 17-8-0400 of the Chicago Zoning Ordinance, the Property, at the time of application for amendments, modifications or changes (administrative, legislative or otherwise) to this Planned Development are made, shall be under single ownership or designated control. Single designated control is defined in Section 17-8-0400 of the Zoning Ordinance.
- 3. All applicable official reviews, approvals or permits are required to be obtained by the Applicant or its successors, assignees or grantees. Any dedication or vacation of streets or alleys or grants of easements or any adjustment of the right-of-way shall require a separate submittal to the Department of Transportation on behalf of the Applicant or its successors, assign or grantees.

Any requests for grants of privilege, or any items encroaching on the public way, shall be in compliance with the Plans.

Ingress or egress shall be pursuant to the Plans and may be subject to the review and approval of the Departments of Planning and Development. Closure of all or any public street or alley during demolition or construction shall be subject to the review and approval of the Department of Transportation.

All work proposed in the public way must be designed and constructed in accordance with the Department of Transportation Construction Standards for Work in the Public Way and in compliance with the Municipal Code of the City of Chicago. Prior to the issuance of any Part II approval, the submitted plans must be approved by the Department of Transportation.

4. This Plan of Development consists of 15 Statements: a Bulk Regulations Table; an Existing Zoning Map; an Existing Land-Use Map; a Planned Development Boundary and Property Line Map; Site Plan; and Building Elevations (North, South, East and West) dated October 8, 2014 submitted herein. Full-sized copies of the Site Plan and Building Elevations are on file with the Department of Planning and Development. In any instance where a provision of this Planned Development conflicts with the Chicago Building Code, the Building Code shall This Planned Development conforms to the intent and purpose of the Zoning control.

Applicant: Address:

Public Building Commission

Introduced:

10344-10476 S. Indianapolis; 3900-3916 E. 104th Street; 3920-3966 E. 105th Street

October 8, 2014 **TBD** Plan Commission:

Ordinance, and all requirements thereto, and satisfies the established criteria for approval as a Planned Development. In case of a conflict between the terms of this Planned Development Ordinance and the Zoning Ordinance, this Planned Development Ordinance shall control.

5. The following uses are allowed in the area delineated herein as an Institutional Planned Development: schools, park and recreational uses, parking, and all other related and accessory uses as permitted within the RS-3 Single Family Detached Residential District.

3

- 6. On-Premise signs and temporary signs, such as construction and marketing signs, shall be permitted within the Planned Development, subject to the review and approval of the Department of Planning and Development. Off-Premise signs are prohibited within the boundary of the Planned Development.
- 7. For purposes of height measurement, the definitions in the Zoning Ordinance shall apply. The height of any building shall also be subject to height limitations, if any, established by the Federal Aviation Administration.
- 8. The maximum permitted Floor Area Ratio ("FAR") for the site shall be in accordance with the attached Bulk Regulations Table. For the purposes of FAR calculations and measurements, the definitions in the Zoning Ordinance shall apply. The permitted FAR identified in the Bulk Regulations Table has been determined using a Net Site Area of 129,482 square feet.
- 9. Upon review and determination, "Part II Review", pursuant to Section 17-13-0610 of the Zoning Ordinance, a Part II Review Fee shall be assessed by the Department of Planning and Development. The fee, as determined by staff at the time, is final and binding on the Applicant and must be paid to the Department of Revenue prior to the issuance of any Part II approval.
- 10. The Site and Landscape Plans shall be in substantial conformance with the Landscape Ordinance and any other corresponding regulations and guidelines. Final landscape plan review and approval will be by the Department of Planning and Development. Any interim reviews associated with site plan review or Part II reviews, are conditional until final Part II approval.
- 11. The Applicant shall comply with Rules and Regulations for the Maintenance of Stockpiles promulgated by the Commissioners of the Departments of Streets and Sanitation, Environment and Buildings, under Section 13-32-125 of the Municipal Code, or any other provision of that Code.
- 12. The terms and conditions of development under this Planned Development ordinance may be modified administratively, pursuant to section 17-13-0611-A of the Zoning Ordinance by the Zoning Administrator upon the application for such a modification by the Applicant, its successors and assigns and, if different than the Applicant, the legal title holders and any ground lessors.

Applicant: Address:

Public Building Commission 10344-10476 S. Indianapolis; 3900-3916 E. 104th Street; 3920-3966 E. 105th Street

October 8, 2014 Introduced:

TRD

Plan Commission:

- 13. The Applicant acknowledges that it is in the public interest to design, construct and maintain the project in a manner which promotes, enables and maximizes universal access throughout the Property. Plans for all buildings and improvements on the Property shall be reviewed and approved by the Mayor's Office for People with Disabilities to ensure compliance with all applicable laws and regulations related to access for persons with disabilities and to promote the highest standard of accessibility.
- 14. The Applicant acknowledges that it is in the public interest to design, construct, renovate and maintain all buildings in a manner that provides healthier indoor environments, reduces operating costs and conserves energy and natural resources.
- 15. This Planned Development shall be governed by Section 17-13-0612 of the Zoning Ordinance. Should this Planned Development ordinance lapse, the Commissioner of the Department of Planning and Development shall initiate a Zoning Map Amendment to rezone the property to RS-3.

Applicant: Address:

Public Building Commission

10344-10476 S. Indianapolis; 3900-3916 E. 104th Street; 3920-3966 E. 105th Street

October 8, 2014 Introduced: **TBD**

Plan Commission:

INSTITUTIONAL PLANNED DEVELOPMENT BULK REGULATION AND DATA TABLE

Gross Site Area: 239,960 SF

Net Site Area: 129,482 SF

Maximum Floor Area Ratio: 1.0

Minimum Number of Off-Street 1 at 10 x 42

Loading Spaces:

Minimum Number of Off-Street 51

Parking Spaces:

Maximum Building Height: 50'

Minimum Required Setback: Per Site Plan

AFFIDAVIT

Chairman Solis
Committee on Zoning
Room 304, City Hall
121 North LaSalle Street
Chicago, Illinois 60602

Martin Cabrera, Chairman Chicago Plan Commission Room 1000, City Hall 121 North LaSalle Street Chicago, Illinois 60602

APPLICANTS:

Public Building Commission of Chicago

Daley Center, Room 200, Chicago, Illinois 60602

RE:

Southeast Area Elementary School

Dear Chairpersons:

The undersigned, Meg George, an attorney for one of the Applicants, the Public Building Commission of Chicago, being first duly sworn on oath, deposes and states the following:

That the undersigned certifies that she has complied with the requirements of Section 17-13-0107 of the Chicago Zoning Ordinance of the City of Chicago Municipal Code by sending the attached letter by United States Postal Service First Class Mail to the owners of all property within 250 feet in each direction of the property to be rezoned, as determined by the most recent Cook County tax records of Cook County, the address of which is commonly known as 10344-10476 S. Indianapolis; 3900-3916 E. 104th Street; 3920-3966 E. 105th Street, exclusive of public roads, streets, alleys and other public ways, or a total distance limited to 400 feet; and that the notice contained the common street address of the subject property, a description of the nature, scope and purpose of the application or proposal; the name and address of the Applicant; the date the Applicant intends to file the application to rezone the Property i.e. on October 4, 2014; that the Applicant has made a bona fide effort to determine the addresses of the parties to be notified under Section 17-13-107 and 17-13-0604-B of the Chicago Zoning Ordinance, that the Applicant certifies that the accompanying list of names and addresses of surrounding properties located within 250 feet of the subject property (excluding public roads, streets and alleys), is a complete list containing the names and last known addresses of the owners of the property required to be served, and that the Applicant has furnished, in addition, a list of the persons so served.

Meg George, Attorney

Subscribed and sworn to before me

thic

day of October 2014.

Notary Public

OFFICIAL SEAL
Notary Public - State of Illinois
My Commission Expires
May 08, 2017

NOTICE OF FILING OF APPLICATION FOR REZONING

APPLICANT: Public Building Commission of Chicago

PROPERTY: 10344-10476 S. Indianapolis; 3900-3916 E. 104th Street; 3920-3966 E.

105th Street

PROJECT: Southeast Elementary School

DATE: October 8, 2014

Dear Sir or Madam:

In accordance with the requirements of Section 17-13-0107 of the Municipal Code of the City of Chicago, please be informed that on or about October 8, 2014, the Public Building Commission of Chicago ("PBC"), will file an application to change the zoning for the property located at 10344-10476 S. Indianapolis; 3900-3916 E. 104th Street; 3920-3966 E. 105th Street, from its current C1-1 Neighborhood Commercial District and M1-1 Limited Manufacturing Business Park District designations to an Institutional Planned Development. The purpose of the rezoning is to allow the Public Building Commission of Chicago to construct a new Southeast Area Elementary School.

The property is currently owned by the Public Building Commission in Trust for Use of Schools on behalf of the Chicago Board of Education. The Public Building Commission of Chicago is going to construct the new school for the Board of Education.

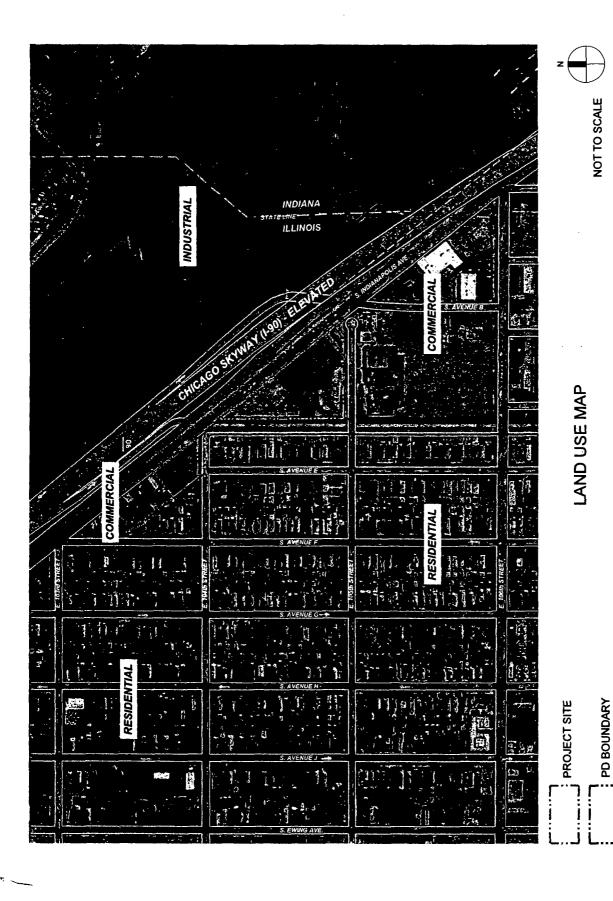
The Public Building Commission is located in Room 200 of the Daley Center, 50 West Washington, Chicago, Illinois 60602. Questions regarding this school project or the rezoning of the property may be addressed to Meg George at Neal & Leroy, LLC 120 North LaSalle Street, Suite 2600 Chicago, Illinois 60602 (312) 641-7144.

PLEASE NOTE: THE APPLICANT IS <u>NOT</u> SEEKING TO REZONE YOUR PROPERTY. THIS NOTICE IS BEING SENT TO YOU BECAUSE YOU OWN PROPERTY WITHIN 250 FEET OF THE BOUNDARIES OF THE NEW PROPOSED SCHOOL.

Very truly yours

Meg George





INSTITUTIONAL PLANNED DEVELOPMENT

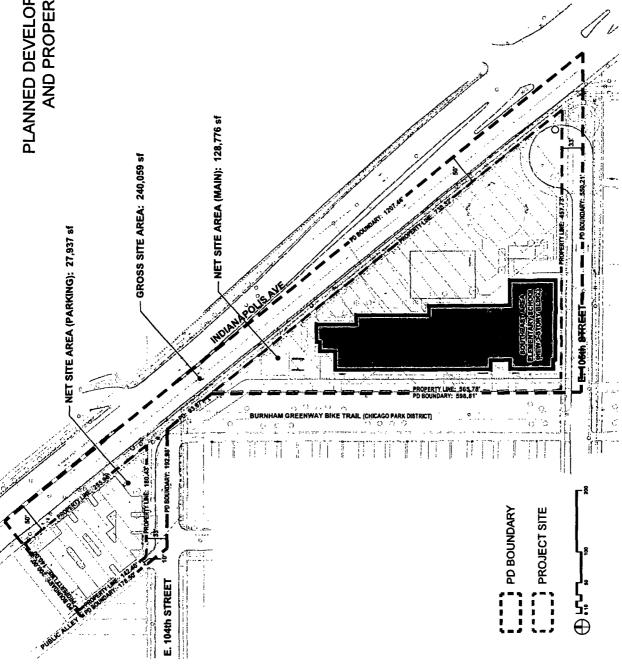
APPLICANT: PUBLIC BUILDING COMMISSION OF CHICAGO

ADDRESS: 3930 EAST 105th STREET CHICAGO, IL 60617

(NEW) SOUTHEAST AREA ELEMENTARY SCHOOL

PLANNED DEVELOPMENT BOUNDARY AND PROPERTY LINE MAP



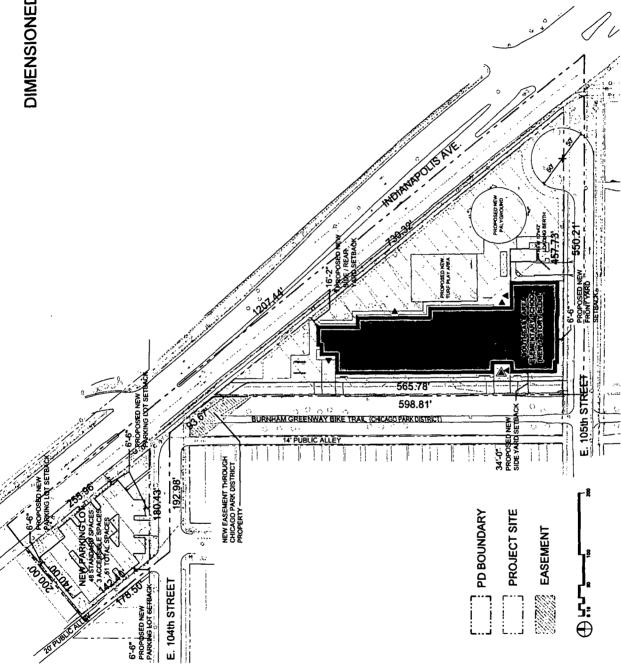


APPLICANT: PUBLIC BUILDING COMMISSION OF CHICAGO

ADDRESS: 3930 EAST 105th STREET CHICAGO, IL 60617

(NEW) SOUTHEAST AREA ELEMENTARY SCHOOL INSTITUTIONAL PLANNED DEVELOPMENT



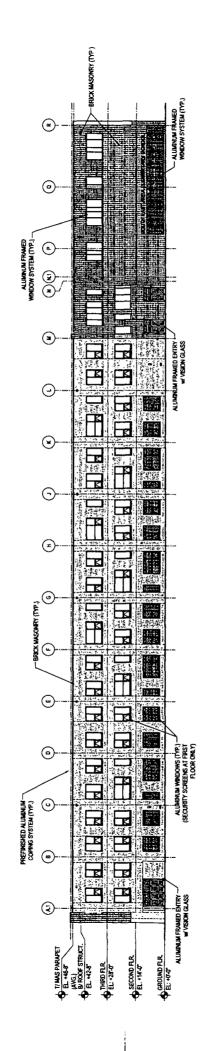


(NEW) SOUTHEAST AREA ELEMENTARY SCHOOL INSTITUTIONAL PLANNED DEVELOPMENT

APPLICANT: PUBLIC BUILDING COMMISSION OF CHICAGO

ADDRESS: 3930 EAST 105th STREET CHICAGO, IL 60617





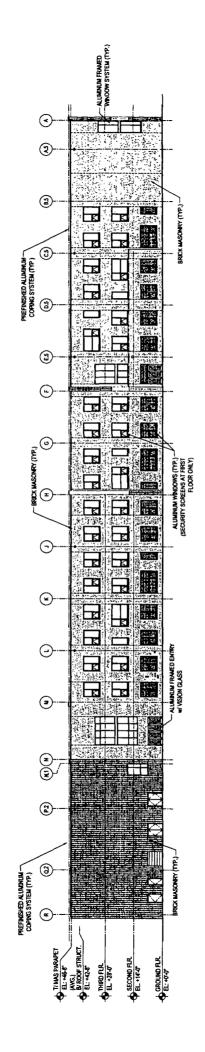
WEST ELEVATION

APPLICANT: PUBLIC BUILDING COMMISSION OF CHICAGO

ADDRESS: 3930 EAST 105th STREET CHICAGO, IL 60617

INSTITUTIONAL PLANNED DEVELOPMENT (NEW) SOUTHEAST AREA ELEMENTARY SCHOOL





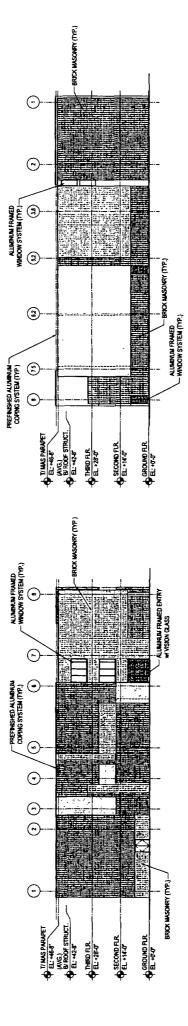
EAST ELEVATION

APPLICANT: PUBLIC BUILDING COMMISSION OF CHICAGO

ADDRESS: 3930 EAST 105th STREET CHICAGO, IL 60617

INSTITUTIONAL PLANNED DEVELOPMENT (NEW) SOUTHEAST AREA ELEMENTARY SCHOOL



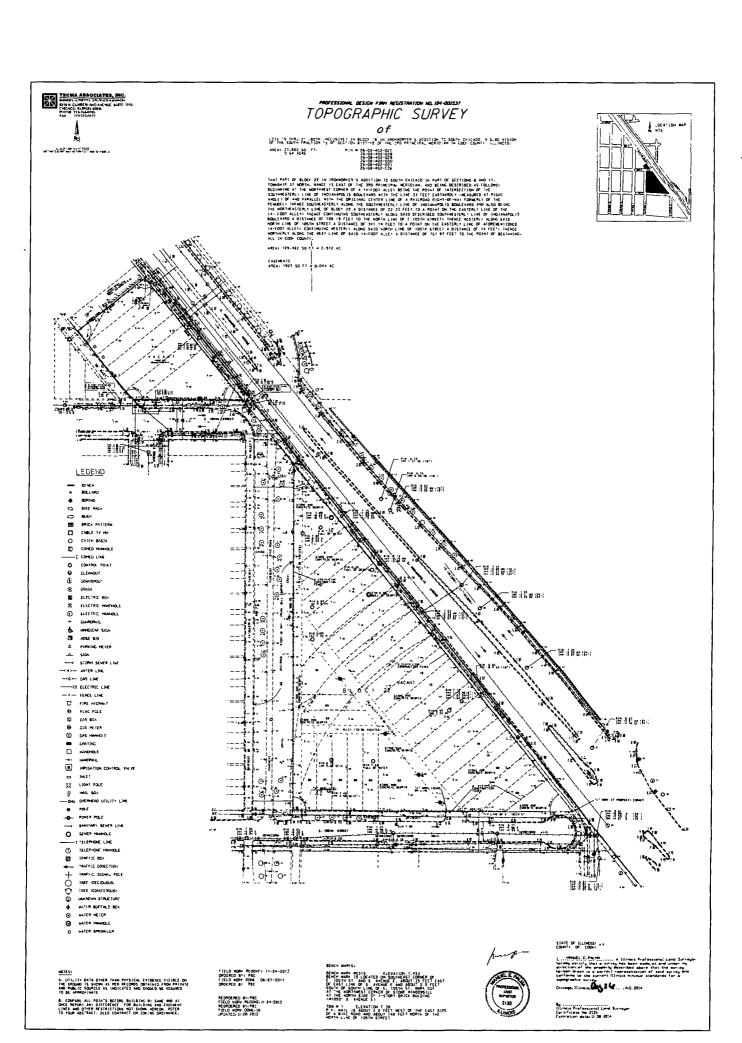


NORTH + SOUTH ELEVATIONS

APPLICANT: PUBLIC BUILDING COMMISSION OF CHICAGO

ADDRESS: 3930 EAST 105th STREET CHICAGO, IL 60617

(NEW) SOUTHEAST AREA ELEMENTARY SCHOOL INSTITUTIONAL PLANNED DEVELOPMENT



CITY OF CHICAGO

APPLICATION FOR AN AMENDMENT TO THE CHICAGO ZONING ORDINANCE

1.	ADDRESS of the property Applicant is seeking to rezone: 10344-10476 S. Indianapolis; 3900-3916 E. 104 th Street; 3920-3966 E. 105 th Street		
2.	Ward Number that property is located in: 10 th Ward		
3.	APPLICANT: Public Building Commission		
	ADDRESS: c/o Neal & Leroy, LLC, 120 N. LaSalle, Suite 2600		
	CITY Chicago STATE Illinois ZIP CODE 60602		
	PHONE: 312.641.7144 CONTACT PERSON Meg George		
4.	Is the applicant the owner of the property? YES X NO If the applicant is not the owner of the property, please provide the following information regarding the owner and attach written authorization from the owner allowing the application to proceed.	· · · · · · · · · · · · · · · · · · ·	
	OWNER		
	ADDRESS		
	CITYSTATEZIP CODE		
	PHONE CONTACT PERSON		
5.	If the Applicant/Owner of the property has obtained a lawyer as their representative for the rezoning, please provide the following information:	:	
	ATTORNEY Meg George, Neal and Leroy, LLC		
	ADDRESS 120 N. LaSalle Street, Suite 2600 CITY Chicago		
	CITY Chicago STATE IL ZIP CODE 60602		
	PHONE (312) 641-7144 FAX (312) 641-5137		

on the Econo	nt is a corporation please provide the names of all shareholders as disclosed mic Disclosure Statements. is not a corporation.		
January, 201	did the owner acquire legal title to the subject property?		
Has the prese	nt owner previously rezoned this property? If yes, when?		
No it has not.			
Present Zonin Development	ng: M1-1 and C1-1 Proposed Zoning: RS-3 then to an Institutional Planned		
Lot size in sq	Lot size in square feet (or dimensions?) 2.972 acres 129,482 SF		
Current Use of	of the Property vacant		
Reason for r School.	ezoning the property To allow for a new Chicago Public Elementary		
dwelling unit	proposed use of the Property after the rezoning. Indicate the number of s; number of parking spaces; approximate square footage of any commercial ight of the proposed building (BE SPECIFIC)		
The Public B	uilding Commission will be constructing a new elementary school on behalf		
	ublic Schools.		
On May 14, 2007, The Chicago City Council passed the Affordable Requirements Ordinance (ARO) that requires on-site affordable housing units or a financial contribution if residential housing projects receive a zoning change under certain circumstances. Based on the lot size of the project in question and the proposed zoning classification, is this project subject to the Affordable Requirements Ordinance? (See Fact Sheet for more information)			
YES	NO <u>x</u>		

j

COUNTY OF COOK STATE OF ILLINOIS

Tem: Haymake. be the above statements and the statement	eing first duly sworn, on oath deposes and states, that all of ents contained in the documents submitted herewith are true.			
OFFICIAL SEAL DAWN SANTANA NOTARY PUBLIC - STATE OF ILLINOIS MY COMMISSION EXPIRES MARCH 13, 2017	Deni Haznala			
Subscribed and sworn to before me	this			
30nd day of September 2014				
Notary Public				
For Office Use Only				
INTRODUCED BY:	DATE			
REFERRED TO: FILE NO.: WARD NO.:	COMMITTEE ON BUILDINGS & ZONING REZONING STAFF CHICAGO PLAN COMMISSION			