

City of Chicago



SO2014-6801

Office of the City Clerk

Document Tracking Sheet

Meeting Date:

9/10/2014

Sponsor(s):

City Clerk (transmitted by)

Type:

Ordinance

Title:

Zoning Reclassification Map No. 5-L at 2231 N Central Ave -

App No. 18160

Committee(s) Assignment:

Committee on Zoning, Landmarks and Building Standards

i !	
·	
·	
; ;	

ORDINANCE

BE IT ORDINANED BY THE CITY COUNCIL OF THE CITY OF CHICAGO

Section 1. That the Chicago Zoning Ordinance be amended by changing all of the Institutional Planned Development No. 1105 and RS-3 Single Unit Detached House District symbols and indications as shown in Map 5-L in the area bounded by:

North Central Avenue; a line 730 feet south of and parallel to West Fullerton Avenue; a line 526 feet east of and parallel to North Central Avenue; a line 850.5 feet south of and parallel to West Fullerton Avenue; a line 628 feet east of and parallel to North Central Avenue; a line 1,303 feet south of and parallel to West Fullerton Avenue; a line 100 feet east of and parallel to North Central Avenue; and a line 1,156 feet south of and parallel to West Fullerton Avenue.

to Institutional Planned Development No. 1105, As Amended which is hereby established in the area above described, subject to such use and Bulk Regulations as set forth in the Plan of Development herewith attached and made a part hereof and to no others.

Section 2. This Ordinance shall be in full force and effect from and after its passage and due publication.

•	· •
	,

Institutional Planned Development Number 1105, As Amended Prieto Math and Science Academy Bulk Regulation and Data Table

Gross Site Area:

346,911 square feet (7.96 acres)

Site Area in the Public Right of Way:

14,058 square feet (0.32 acres)

Net Site Area:

332,853 square feet (7.64 acres)

Maximum Floor Area:

0.9

Minimum Number of Off-Street

Loading Spaces:

0

Minimum Number of Off-Street

Parking Spaces:

219

Minimum Number of Bicycle

Parking Spaces:

32

Maximum Building Height:

60 feet (excluding mechanical equipment, such as

wind turbines)

Minimum Required Setback:

In accordance with the Site Plan

Maximum Percent of Site Coverage:

In accordance with the Site Plan

Applicant:

Chicago Board of Education

Address:

2231 North Central Avenue, Chicago, IL

Filing Date:

September 10, 2014

Plan Commission:

October 16, 2014

INSTITUTIONAL PLANNED DEVELOPMENT NO. 1105, AS AMENDED PLAN OF DEVELOPMENT STATEMENTS

- 1. The area delineated herein as Residential Business Planned Development No. 1105, As Amended consists of property commonly known as 2231 North Central Avenue, Chicago Illinois ("the Property"). The Property consists of approximately 332,853 square feet (7.64 acres), which is depicted on the attached Planned Development Boundary and Property Line Map. The Chicago Board of Education is the Applicant (the "Applicant") and controls the Property.
- 2. All applicable official reviews, approvals or permits are required to be obtained by the Applicant or its successors, assignees or grantees. Any dedication or vacation of streets or alleys, or grants of easements, or any adjustment of the right-of-way, shall require a separate submittal to the Department of Transportation on behalf of the Applicant or its successors, assignees, or grantees. Any requests for grants of privilege, or any items encroaching on the public way, shall be in compliance with the Plans. Ingress or egress shall be pursuant to the Plans and may be subject to the review and approval of the Departments of Planning and Development and Transportation. Closure of all or any public street or alley during demolition or construction shall be subject to the review and approval of the Department of Transportation. All work proposed in the public way must be designed and constructed in accordance with the Department of Transportation Construction Standards for Work in the Public Way and in compliance with the Municipal Code of the City of Chicago. Prior to the issuance of any Part II approval, the submitted plans must be approved by the Department of Transportation.
- 3. The requirements, obligations and conditions contained within this Planned Development shall be binding upon the Applicant, its successors and assigns and, if different than the Applicant, the legal title holders and any ground lessors. All rights granted hereunder to the Applicant shall inure to the benefit of the Applicant's successors and assigns and, if different then to the owners of record title to all of the Property and to any ground lessors. Furthermore, pursuant to the requirements of Section 17-8-0400 of the Zoning Ordinance, the Property, at the time applications for amendments, modifications or changes (administrative, legislative or otherwise) to this Planned Development are made, shall be under single ownership or under single designated control. Single designated control for purposes of this paragraph shall mean that any application to the City for any amendment to this Planned Development or any other modification or change thereto (administrative, legislative or otherwise) shall be made or authorized by all the owners of the Property.
- 4. This Plan of Development consists of fifteen (15) Statements; Bulk Regulations and Data Table; Existing Zoning Map; Existing Land Use Map; Planned Development Boundary & Property Line Map; Site and Landscape Plan, and Building Elevations prepared by Wallin Gomez Architects, Ltd., and dated September 10, 2014. Full size sets of the Site and Landscape Plan and Building Elevations are on file with the Department of Planning and

APPLICANT: ADDRESS:

•

Chicago Board of Education 2231 North Central Avenue

FILING DATE:

September 10, 2014

PLAN COMMISSION DATE: October 16, 2014

Development. This Planned Development conforms to the intent and purpose of the Zoning Ordinance, and all requirements thereto, and satisfies the established criteria for approval as a Planned Development. In case of a conflict between the terms of this Planned Development Ordinance and the Zoning Ordinance, this Planned Development Ordinance shall control.

- 5. The following uses shall be permitted within the Planned Development: schools and all other permitted uses in the RS-3 Single Unit Detached House District.
- 6. On premise Business Identification signs shall be permitted within the Planned Development provided such signage conforms with the requirements of the RS-3 Single Unit Detached House District and subject to the review and approval of the Department of Planning and Development. Temporary signs, such as construction and marketing signs shall be permitted, subject to the review and approval of the Department of Planning and Development. No off premise signs shall be permitted.
- 7. For the purposes of measuring height, the definition in the Zoning Ordinance shall apply. In addition to the maximum height of the building and any appurtenance thereto prescribed in this Planned Development, the height of any improvement shall also be subject to height limitations approved by the Federal Aviation Administration.
- 8. The maximum permitted Floor Area Ratio ("FAR") for the site shall be in accordance with the attached Bulk Regulations Table. For the purposes of FAR calculations and measurements, the definitions in the Zoning Ordinance shall apply. The permitted FAR identified in the Bulk Regulations Table has been determined using a Net Site Area of 332,853 square feet and a base FAR of 0.9.
- 9. The Applicant will comply with Rules and Regulations for the Maintenance of Stockpiles promulgated by the Commissioner of the Streets and Sanitation, the Commissioner of the Environment and the Commissioner of Buildings under Section 13-32-125 of the Municipal Code or any other provision of that Code.
- 10. The City of Chicago established a Part II Review Fee in the amount of Zero and 25/100 Dollars (\$0.25) per square foot of the total buildable square footage (floor area). Unless otherwise exempt, the Part II Review Fee will be assessed by the Department of Planning and Development during the actual Part II Review of each sub-area. Unless otherwise exempt, the fee as determined by the Department of Planning and Development staff at that time is final and binding on the Applicant and must be paid to the Department of Planning and Development prior to the issuance of the Part II approval of each sub-area.
- 11. The improvements on the property shall be designed, installed and maintained in substantial conformance with the Site and Landscape Plan and Building Elevations and in accordance

APPLICANT: Chicago Board of Education ADDRESS: 2231 North Central Avenue

FILING DATE: September 10, 2014 PLAN COMMISSION DATE: October 16, 2014 with the parkway tree provisions of the Zoning Ordinance and corresponding regulations and guidelines.

Notwithstanding any statement to the contrary, this Planned Development shall be subject to the provisions of Chapter 17-11 of the Zoning Ordinance governing landscaping and screening. In any instance where a provision of this Planned Development conflicts with landscape and screening provisions of the Zoning Ordinance, the Zoning Ordinance shall control. Nothing in this Planned Development is intended to waive the applicability of the landscape and screening provisions of the Zoning Ordinance.

- 12. The terms and conditions of development under this Planned Development ordinance may be modified administratively, pursuant to section 17-13-0611-A of the Zoning Ordinance by the Zoning Administrator upon the application for such a modification by the Applicant, its successors and assigns and, if different than the Applicant, the legal title holders and any ground lessors.
- 13. The Applicant acknowledges that it is in the public interest to design, construct, renovate and maintain all buildings in a manner that provides healthier indoor environments, reduces operating costs and conserves energy and natural resources. The existing school building is LEED Gold certified and contains a green roof of 10,865 sf, or 50% of its Net Roof Area. The new modular facility has been designed and constructed in accordance with LEED certification requirements and will utilize a cistern system to retain rainwater.
- 14. The Applicant acknowledges that it is in the public interest to design, construct and maintain the project in a manner which promotes, enables, and maximizes universal access throughout the property. Plans for all new buildings and improvements on the Property shall be reviewed and approved by the Mayor's Office for People with Disabilities (MOPD) to ensure compliance with all applicable laws and regulations related to access for persons with disabilities and to promote the highest standard of accessibility. No approvals shall be granted pursuant to Section 17-13-0610 of the Zoning Ordinance until the Director of MOPD has approved detailed construction drawings for each building or improvement.
- 15. Unless substantial construction has commenced within six (6) years following adoption of this Planned Development, and unless completion is thereafter diligently pursued, then this Planned Development shall expire. If this Planned Development expires under the provisions of this section, then the zoning of the property within the Planned Development shall automatically convert to that of the Institutional Planned Development Number 1105 and RS-3 Single Unit Detached House Districts.

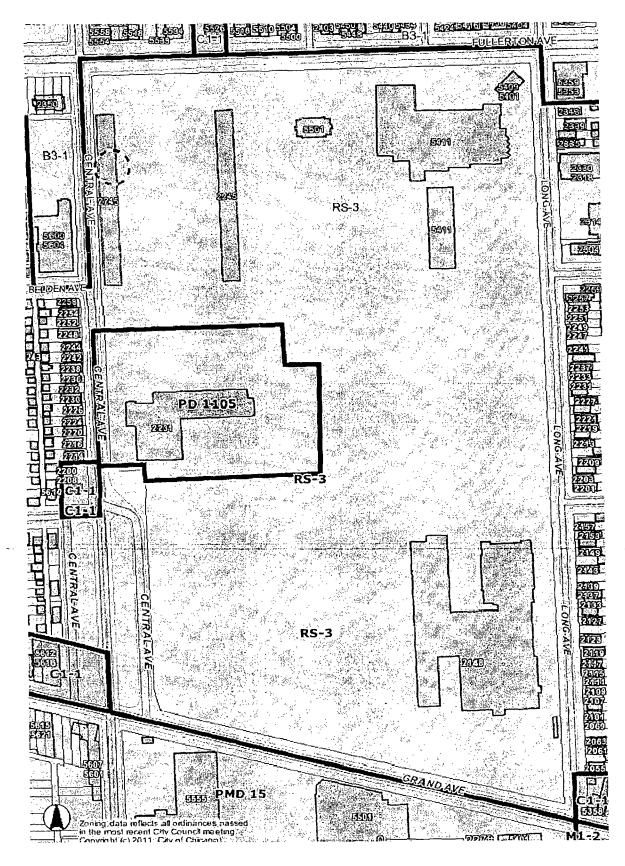
APPLICANT: ADDRESS:

Chicago Board of Education 2231 North Central Avenue

FILING DATE:

September 10, 2014

PLAN COMMISSION DATE: October 16, 2014



Wallin . Gomez

A R C H I T E C T S L T D
711 South Dearborn Street, Suite 606
Chicago, Illinois 60605-1827
P: 312-427-4702 ■ F: 312-427-6611
DATE: OCTOBER 16, 2014

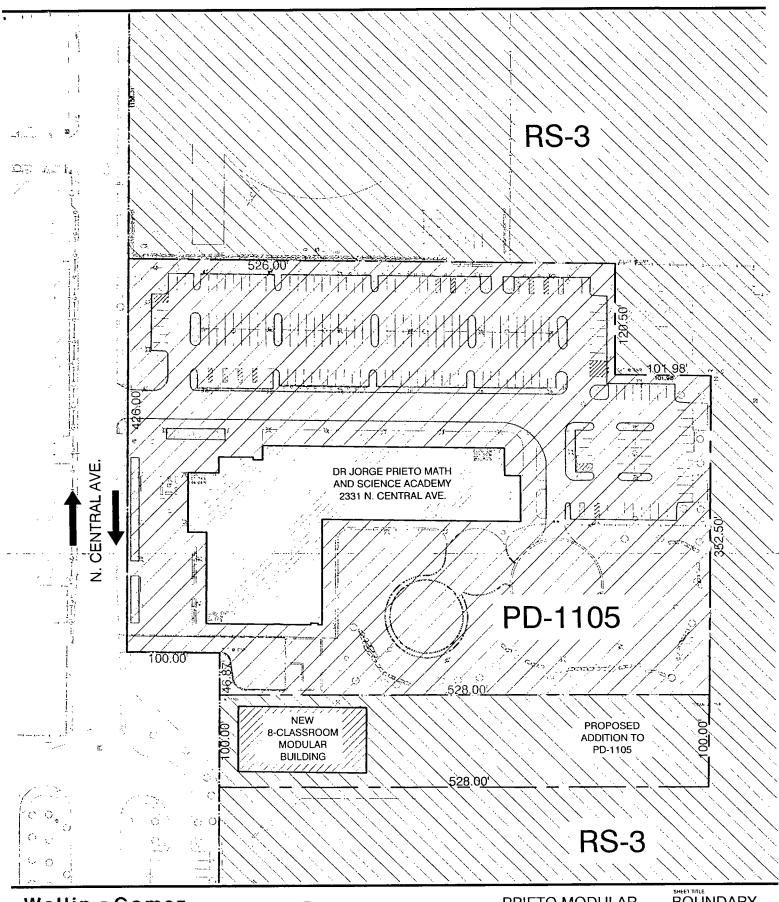


ZONING MAP

PRIETO MODULAR BUILDING 2231 N. CENTRAL AVE CHICAGO, IL 60638

EXISTING ZONING MAP

Z-1



Wallin Gomez

ARCHITECIS LTD

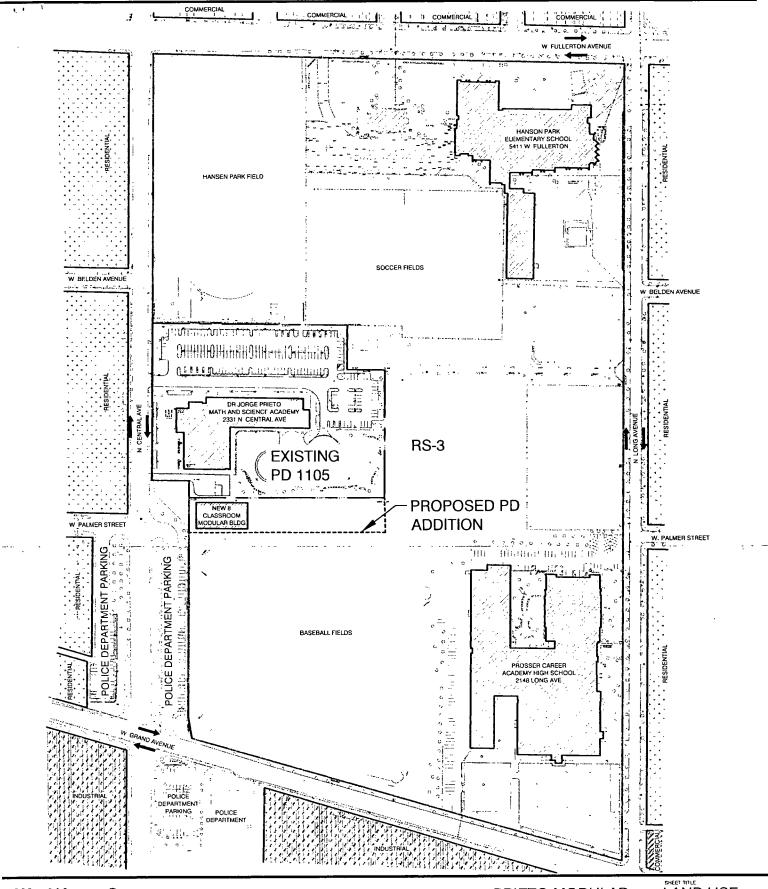
711 South Dearborn Street, Suite 606

711 South Dearborn Street, Suite 606 Chicago, Illinois 60605-1827 P: 312-427-4702 ■ F: 312-427-6611 DATE: OCTOBER 16, 2014



PRIETO MODULAR BUILDING 2231 N. CENTRAL AVE CHICAGO, IL 60638

BOUNDARY
LINE MAP
SHEET NUMBER
7-2



Wallin Gomez

A R C H I T E C T S L T D
711 South Dearborn Street, Suite 606
Chicago, Illinois 60605-1827
P: 312-427-4702 ■ F: 312-427-6611
DATE: OCTOBER 16, 2014

D COPYRIGHT 2014 WALLINGONE? ARCHITECTS, LTD



PRIETO MODULAR BUILDING 2231 N. CENTRAL AVE CHICAGO, IL 60638

LAND USE
MAP
SHEET NUMBER

LANDSCAPING SITE PLAN -

Z-4

2231 N. CENTRAL AVE CHICAGO, IL 60638

PRIETO MODULAR BUILDING 0.00 GRASS AREA SIDEWALK CONNECTION PROPOSED CONCRETE EXISTING PRIETO MATH & SCIENCE ACADEMY MAIN BUILDING 3 STORY MASONRY 2231 N. CENTRAL EXISTING PARKING LOT **EXISTING LOADING ZONE** EXISTING PARKWAY TREE - TYPICAL MODULAR BUILDING PROPOSED 8 CLASSROOM 70.0'x138.83' PROPOSED PLANNED ———
DEVELOPMENT BOUNDARY

A R C H I T E C T S L T D 711 South Dearborn Street, Suite 606 Wallin

■ Gomez

MER ST.

P: 312-427-4702 **F**: 312-427-6611 DATE: OCTOBER 16, 2014 Chicago, Illinois 60605-1827

