

## City of Chicago



O2015-1803

Office of the City Clerk Document Tracking Sheet

Meeting Date:

Sponsor(s):

Туре:

Title:

3/18/2015

Foulkes (15)

Ordinance

Grant(s) of privilege in public way for Wreck and Roll Auto Body South, Inc. (for 16th Ward) Committee on Transportation and Public Way

Committee(s) Assignment:

ORDINANCE WRECK AND ROLL AUTO BODY SOUTH, INC. Acct. No. 347187 - 1 Permit No. 1116422

Be It Ordained by the City Council of the City of Chicago:

SECTION 1. Permission and authority are hereby given and granted to WRECK AND ROLL AUTO BODY SOUTH, INC., upon the terms and subject to the conditions of this ordinance to maintain and use, as now constructed, one (1) Facade(s) projecting over the public right-of-way adjacent to its premises known as 5436 S. Ashland Ave..

1.1

Said Facade(s) at Public Alley measure(s):

4 C - 2

÷.,

One (1) at thirty-five point three three (35.33) feet in length, and five (5) feet in width for a total of one hundred seventy-six point six five (176.65) square feet. Existing façade is approximately fifteen (15) feet above grade level.

The location of said privilege shall be as shown on prints kept on file with the Department of Business Affairs and Consumer Protection and the Office of the City Clerk.

Said privilege shall be constructed in accordance with plans and specifications approved by the Department of Planning and Development and Department of Transportation (Division of Project Development).

This grant of privilege in the public way shall be subject to the provisions of Section 10-28-015 and all other required provisions of the Municipal Code of Chicago.

The grantee shall pay to the City of Chicago as compensation for the privilege #1116422 herein granted the sum of four hundred (\$400.00) per annum in advance.

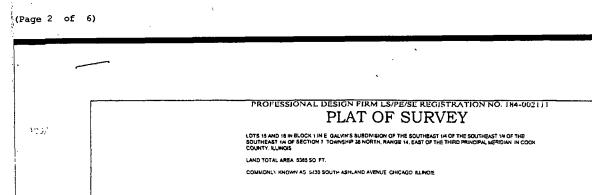
A 25% penalty will be added for payments received after due date.


The permit holder agrees to hold the City of Chicago harmless for any damage, relocation or replacement costs associated with damage, relocation or removal of private property caused by the City performing work in the public way.

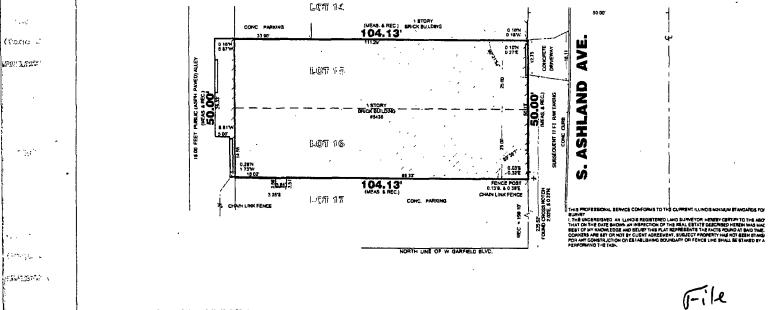
Authority herein given and granted for a period of five (5) years from and after 12/16/2014.

Alderman

Joann Thompson 16th Ward Joann THompson.







NO DAVENHICHS SHOULD BE ASSUMED BY SCALE MEANIMENTS UPON THE PLAT BOUNDARY DIMENSIONS ARE SASED ON THE PUBLIC RECORDS AND/OR DESCRIPTION PRO FOR LEGENDS SEE OTHER SIDE OF THIS PAGE

	MAN MORADI MULTI DIMENSIONS CONSULTING ENGINEERS (D) TEL (724/76400, FAX, (772)/724087	ACB = 34440 ORANA.INA OATE 08 148200 CUBPT VARIAGO LAZAROC   BMET" 1 CHECKED 81 SLALER-W CHTE 09 FEED WORF	THE LEGAL DESCRIPTION NOTED ON THIS PLAT WAS PROVADE BY THE CLERT AND MUST BE COMPARED WITH DEED AND/OR THIS POLICY BUILDING LINES AND SARESMETS AND BE ONLY WHORE THERE AND DO THIS POLICY BUILDING LINES AND SARESMETS AND RESTRICTIONS AND OR SARESMENTS INTERN TO YOUR DEED. COMPARET, THIS POLICY, AND/OR DOWNO MESSARESMENTS INTERN TO YOUR DEED. COMPARET, THIS POLICY, AND/OR DOWNO MESSARESMENTS INTERN TO YOUR DEED. COMPARET, THIS POLICY, AND/OR DOWNO MESSARESMENTS INTERN TO YOUR DEED. COMPARET, THIS POLICY, AND/OR DOWNO MESSARESMENTS INTERNATION ONLY IF COMPARET INTERNATIONAL DOWNOUNDER AND SALL OF THE SUPPORTOR, IF YOU HAVE ANY OURSTOINS PLEASE DO NOT RESTRICTED SOLUTION.	Binds Land Surveyor Number 038-00349 SENROZ MORADI, PhD, F.S. S.L. P.L.S. B. Pers LANDAINNY FE LEVIS LAP DVI: Nor N.
--	--	---	---	--

1022

٠. .

.

Bioge 14

90.0002.08

 $\mathcal{O}$ 

1.2.1.1 18.50.51

11 4