

# City of Chicago

## Office of the City Clerk

## **Document Tracking Sheet**



SO2015-1375

Meeting Date:

Sponsor(s):

Type:

Title:

Committee(s) Assignment:

3/18/2015

City Clerk (transmitted by)

Ordinance

Zoning Reclassification Map No. 3-H at 1239 N Wood St -App No. 18311T1 Committee on Zoning, Landmarks and Building Standards

K18311T ] INTRO DATE 03-18-2015

#### **ORDINANCE**

BE IT ORDAINED BY THE CITY COUNCIL OF THE CITY OF CHICAGO:

SECTION 1. Title 17 of the Municipal Code of Chicago, the Chicago Zoning Ordinance, is hereby amended by changing all of the RS3 Residential Single-Unit (Detached House) District symbols and indications as shown on Map No. 3-H in area bound by

North Wood Street, West Potomac Avenue, a line 144.09 feet East of and parallel to North Wood Street, the alley next South and parallel to West Potomac Avenue

to those of a RM5.5 Residential Multi-Unit District.

SECTION 2. This ordinance takes effect after its passage and approval.

Common Address of Property: 1239 N Wood St.

ELLE #

#### Substitute NARRATIVE and PLANS <u>1239 N Wood St</u> <u>RS3 to RM5.5</u>

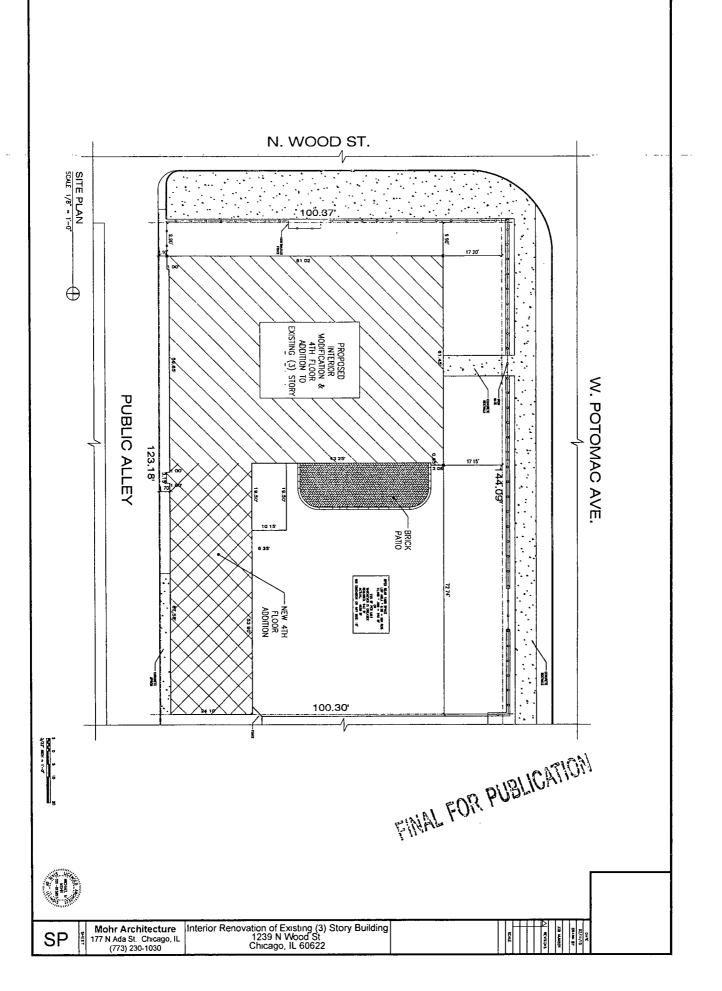
Applicant proposes to add a 4th floor to the existing building to add an enclosed 1200 sq. ft. greenhouse and add 2 more parking spaces for a total of 6 indoor parking spaces. The height of the building will be 55 ft. There will be a total of three residential dwelling units.

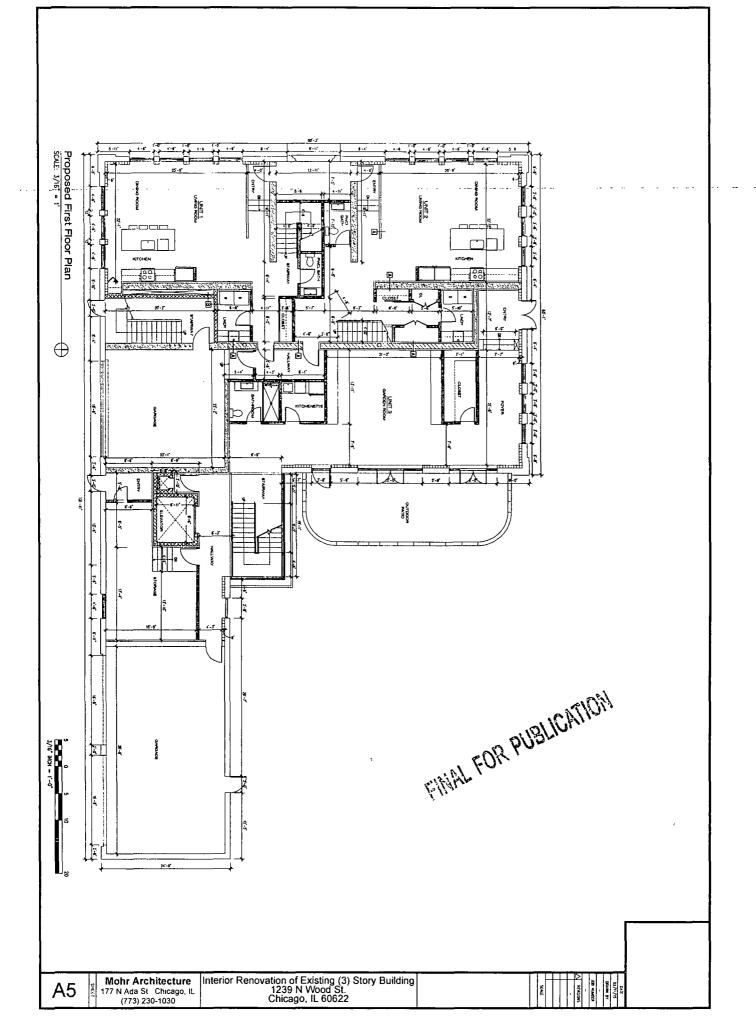
	Zoning
	RM5.5
FAR	2.5
Lot Area	14,459 s.f.
Lot Area per Unit	4,819 s.f.
Buildable Area	36,147 sq. ft.
No. of Units	3
Bldg Height	55'
Front Setback*	9.90'
Rear Setback*	0'
North Side Setback	17.20'
South Side Setback	1.7'
Parking	6 Spaces
Rear Open Space	4650 sq. ft.

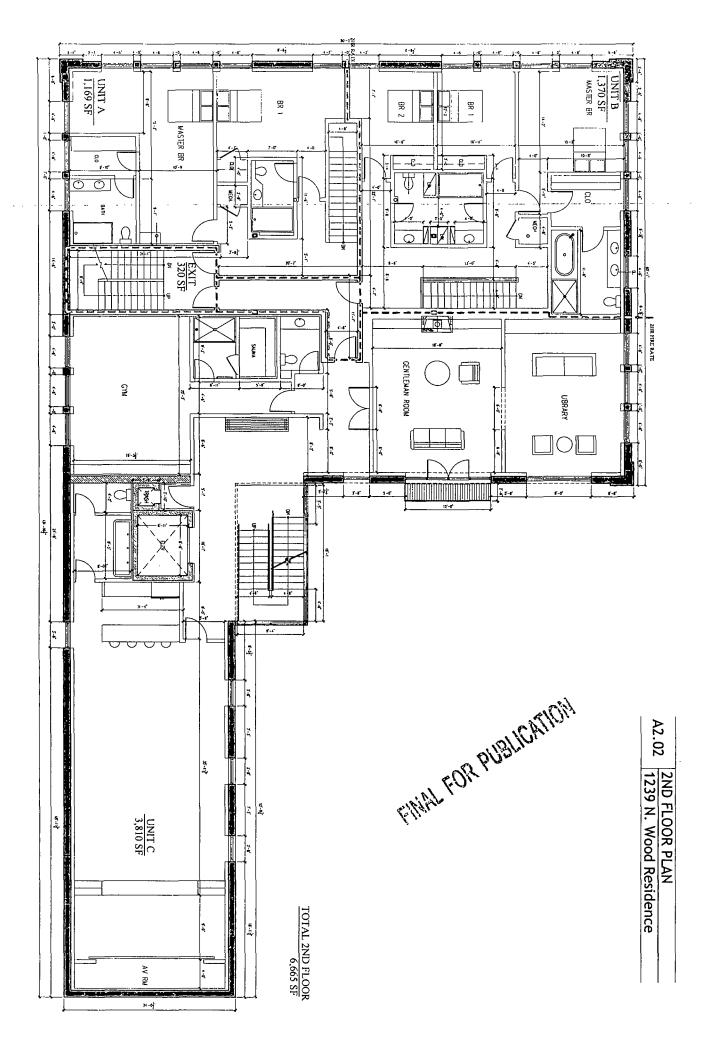
\*Applicant will seek zoning variations or administrative adjustments for all setbacks as required.

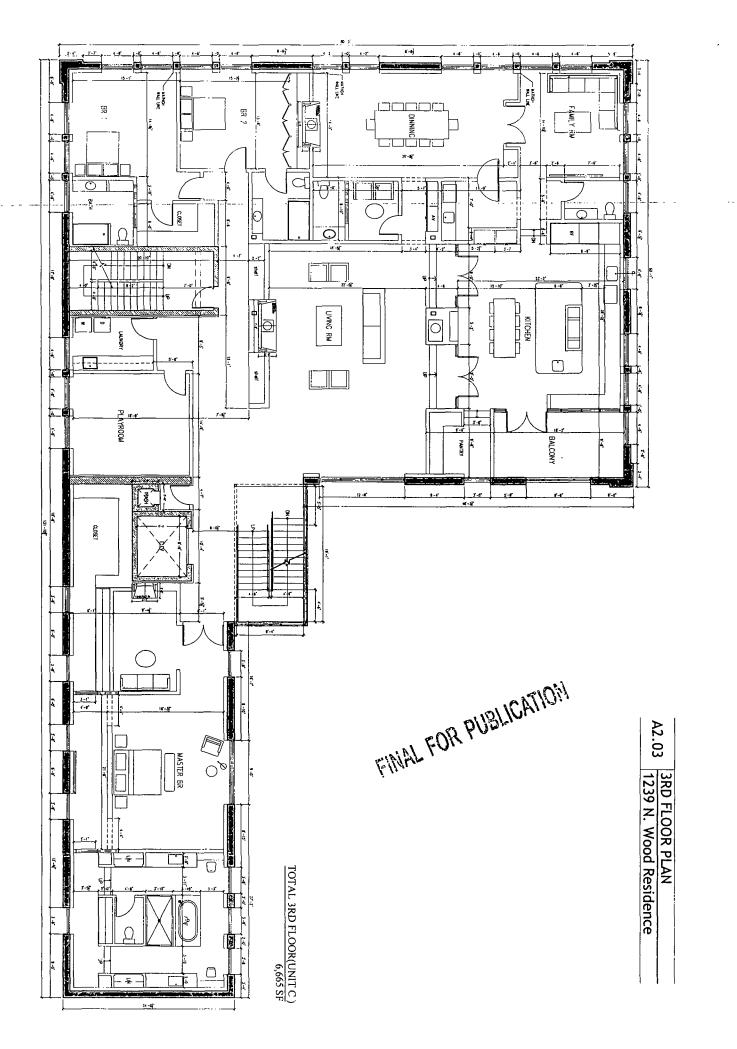
FINIAL FOR PUBLICATION

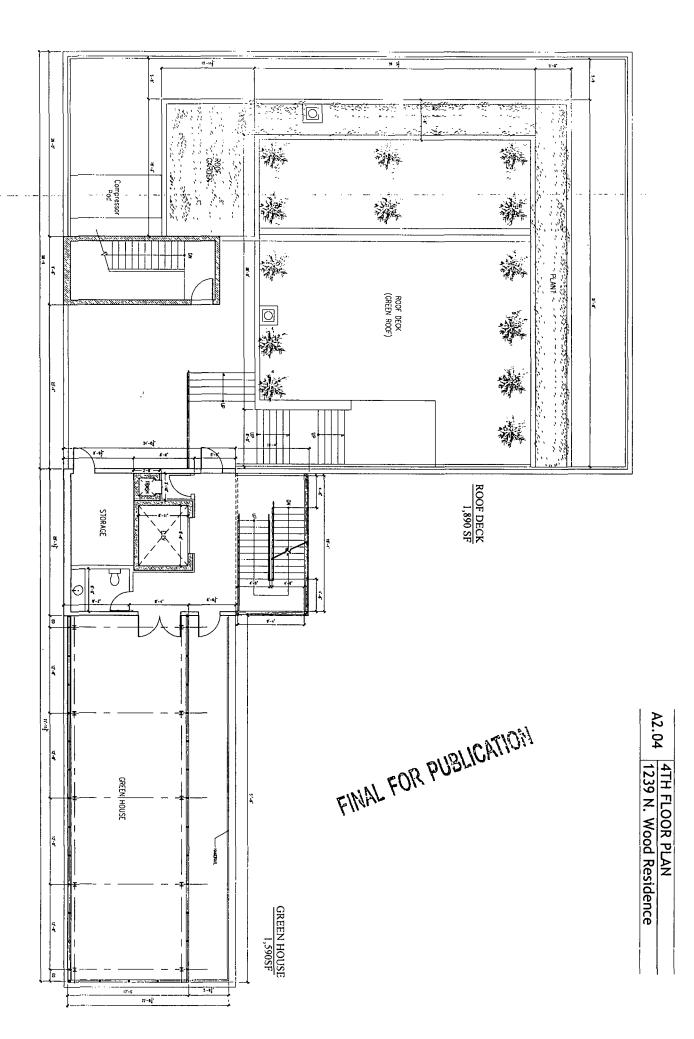
• ..

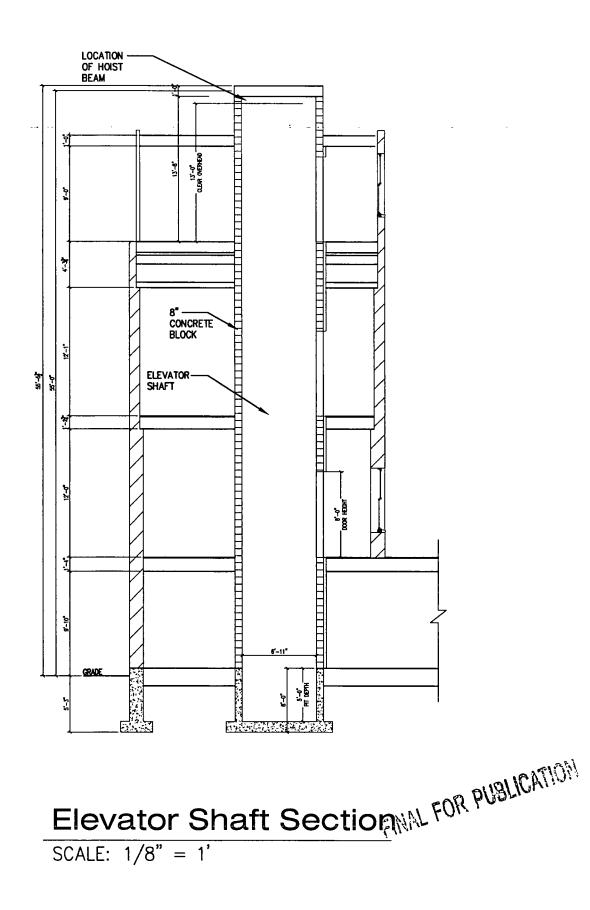






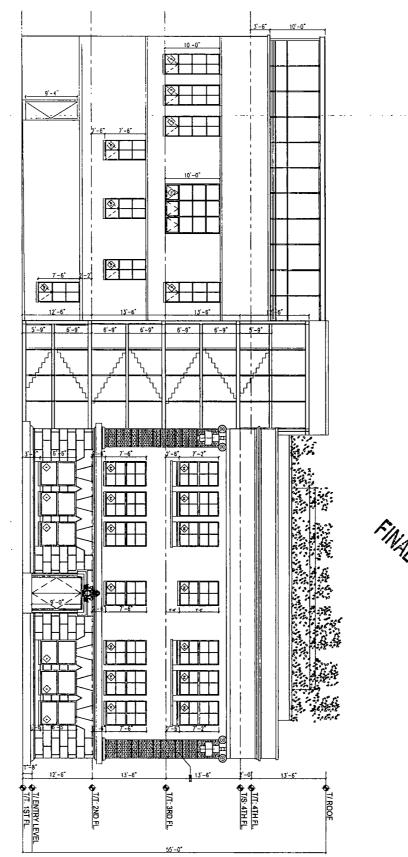






NORTH ELEVATION SCALE: 3/16"=1

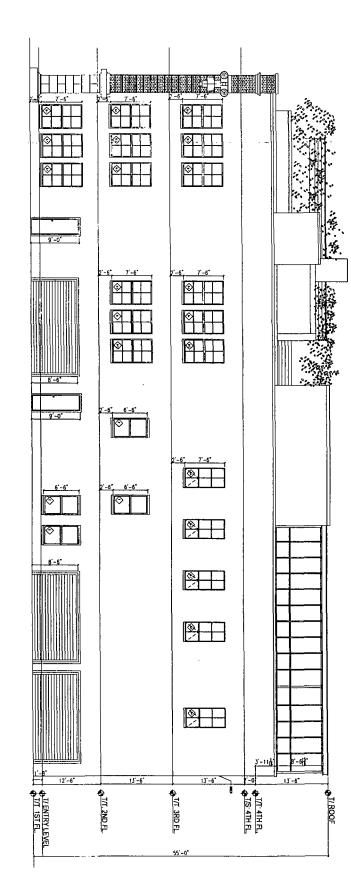




FINAL FOR PUBLICATION

SOUTH ELEVATION SCALE: 3/16"=1"

1239 N. Wood Residence

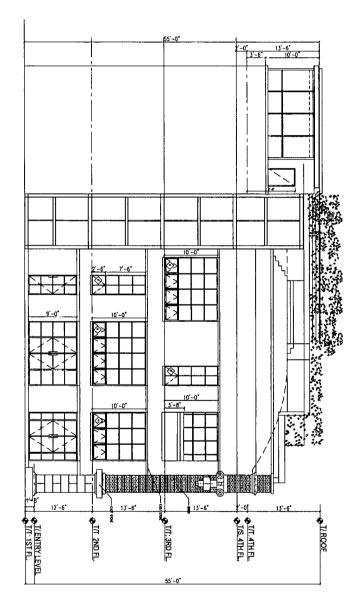




# EAST ELEVATION SCALE: 3/16"=1'

.

1239 N. Wood Residence

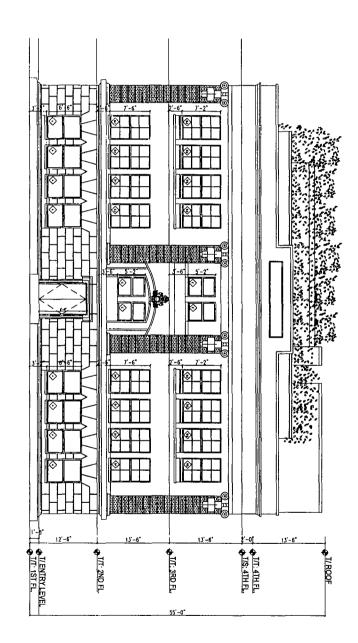


FINAL FOR PUBLICATION



1239 N. Wood Residence

ì



FOR PUBLICATION