

City of Chicago

Office of the City Clerk

Document Tracking Sheet



SO2015-52

Meeting Date:

Sponsor(s):

Type:

Title:

Committee(s) Assignment:

1/21/2015

City Clerk (transmitted by)

Ordinance

Zoning Reclassification Map No. 9-G at 3535 N Ashland Ave - App No. 18268T1 Committee on Zoning, Landmarks and Building Standards

QAN. 21, 2015

ORDINANCE

BE IT ORDAINED BY THE CITY COUNCIL OF THE CITY OF CHICAGO:

SECTION 1. Title 17 of the Municipal Code of Chicago, the Chicago Zoning Ordinance, is hereby

amended by changing all of the B2-2 Neighborhood Mixed-Use District and indications as shown on Map

No. 9-G in the area bounded by

A line 50 feet south of and parallel to West Addison Street; The 16 foot north-south alley east of and parallel to North Ashland Avenue; a line 475.62 feet south of and parallel to West Addison Street; a line 77.38 feet east of and parallel to North Ashland Avenue; a line 479.79 feet south of and parallel to West Addison Street; North Ashland Avenue;

to those of a B2-3 Neighborhood Mixed-Use District

SECTION 2. This ordinance takes effect after its passage and approval.

Common Address of Property:

3535 North Ashland Avenue



PROJECT NARRATIVE TYPE 1 ZONING AMENDMENT 3535 NORTH ASHLAND AVENUE

Proposed Zoning Change B2-3 Neighborhood Mixed-Use District

The applicant is requesting a zoning amendment to a B2-3 Neighborhood Mixed-Use District to allow for the construction of a senior assisted living facility with 140 assisted living units and 34 parking spaces.

Floor Area Ratio	1.85 (84,012 sf)
Parking	34
Front Setback	None
Rear Yard	16 feet
Side Setback (Reverse Corner)	None
Height	65 feet

QAN. 21, 2015

ORDINANCE

BE IT ORDAINED BY THE CITY COUNCIL OF THE CITY OF CHICAGO:

SECTION 1. Title 17 of the Municipal Code of Chicago, the Chicago Zoning Ordinance, is hereby

amended by changing all of the B2-2 Neighborhood Mixed-Use District and indications as shown on Map

No. 9-G in the area bounded by

A line 50 feet south of and parallel to West Addison Street; The 16 foot north-south alley east of and parallel to North Ashland Avenue; a line 475.62 feet south of and parallel to West Addison Street; a line 77.38 feet east of and parallel to North Ashland Avenue; a line 479.79 feet south of and parallel to West Addison Street; North Ashland Avenue;

to those of a B2-3 Neighborhood Mixed-Use District

SECTION 2. This ordinance takes effect after its passage and approval.

Common Address of Property:

3535 North Ashland Avenue

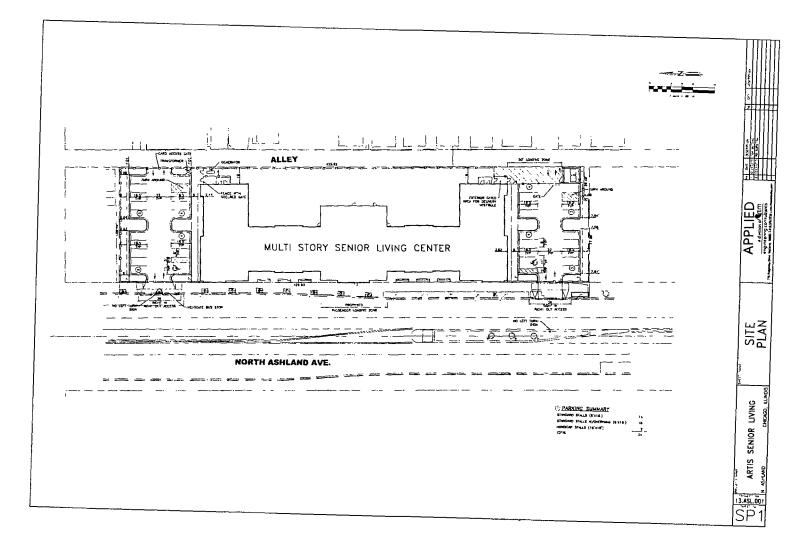


PROJECT NARRATIVE TYPE 1 ZONING AMENDMENT 3535 NORTH ASHLAND AVENUE

Proposed Zoning Change B2-3 Neighborhood Mixed-Use District


The applicant is requesting a zoning amendment to a B2-3 Neighborhood Mixed-Use District to allow for the construction of a senior assisted living facility with 140 assisted living units and 34 parking spaces.

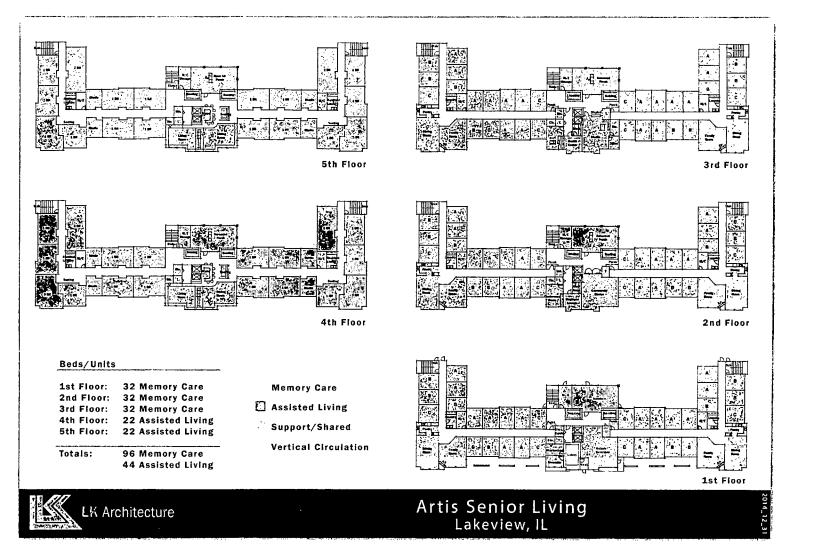
Floor Area Ratio	1.85 (84,012 sf)
Parking	34
Front Setback	None
Rear Yard	16 feet
Side Setback (Reverse Corner)	None
Height	65 feet



FINAL FOR PUBLICATION

.





40

FINAL FOR PUBLICATION

MULT OF LODGIOU

