

City of Chicago



SO2014-4169

Office of the City Clerk

Document Tracking Sheet

Meeting Date:

5/28/2014

Sponsor(s):

City Clerk (transmitted by)

Type:

Ordinance

Title:

Zoning Reclassification Map No. 3-F at 341-355 W Walton St, 325-333 W Walton St, 900-920 N Orleans St, 901-921 N Orleans St, 324-332 W Locust St and 340-354 W Locust St -

App No. 18038

Committee(s) Assignment:

Committee on Zoning, Landmarks and Building Standards

ORDINANCE

BE IT ORDAINED BY THE CITY COUNCIL OF THE CITY OF CHICAGO:

SECTION 1: That the Chicago Zoning Ordinance be amended by changing all of the C1-2, Neighborhood Commercial District and symbols and indications as shown on Map Number 3-F in the area bounded by:

North Orleans Street; West Walton Street; the public alley next east of and parallel to North Orleans Street; and West Locust Street,

to those of C1-5, Neighborhood Commercial District.

SECTION 2: That the Chicago Zoning Ordinance be amended by changing all of the RT-4, Residential Two-Flat, Townhouse and Multi-Unit District symbols and indications as shown on Map Number 3-F in the area bounded by:

North Orleans Street; West Walton Street; a line approximately 155.20 feet west of and parallel to North Orleans Street; and West Locust Street,

to those of C1-5, Neighborhood Commercial District.

SECTION 3: That the Chicago Zoning Ordinance be amended by changing all of the C1-5, Neighborhood Commercial District symbols and indications as shown on Map Number 3-F in the area bounded by:

West Walton Street; the public alley next east of and parallel to North Orleans Street; West Locust Street; and a line approximately 155.20 feet west of and parallel to North Orleans Street,

to those of Planned Development [__], which is hereby established in the area above described, subject to such use and bulk regulation as set forth in the Plan of Development herewith attached and made a part hereof and to no others.

SECTION 4: This Ordinance shall be in full force and effect from and after its passage and due publication.

PLAN OF DEVELOPMENT STATEMENTS

- 1. The area delineated herein as Planned Development No. [___] ("Planned Development") consists of approximately 55,681 square feet of net site area which is depicted on the attached Planned Development Boundary Map and Property Line Boundary Maps (the "Property" and is owned or controlled by Ascend Real Estate Group, LLC (herein referred to as the "Applicant"). All required disclosures are contained within the economic disclosure statements filed with the City of Chicago in accordance with the applicable requirements. This Planned Development is divided into two Subareas (Subarea A and Subarea B).
- 2. The requirements, obligations and conditions contained within this Planned Development shall be binding upon the Applicant, its successors and assigns and, if different than the Applicant, the legal title holders and any ground lessors. All rights granted hereunder to the Applicant shall inure to the benefit of the applicant's successors and assigns and, if different than the applicant, the legal title holder and any ground lessors. Furthermore, pursuant to the requirements of Section 17-8-0400 of the Chicago Zoning Ordinance, the Property, at the time of application for amendments, modifications or changes (administrative, legislative or otherwise) to this Planned Development are made, shall be under single ownership or designated control. Single designated control is defined section 17-8-0400 of the Zoning Ordinance.
- 3. All applicable official reviews, approvals or permits are required to be obtained by the applicant or its successors, assignees or grantees. Any dedication or vacation of streets or alleys or grants of easements or any adjustment of the right-of-way shall require a separate submittal to the Department of Transportation on behalf of the Applicant or its successors, assign or grantees.

Any requests for grants of privilege, or any items encroaching on the public way, shall be in compliance with the Plans, and subject to review and approval by the Department of Business Affairs and Consumer Protection.

Ingress or egress shall be pursuant to the Plans and may be subject to the review and approval of the Departments of Planning and Development and Transportation. Closure of all or any public street or alley during demolition or construction shall be subject to the review and approval of the Department of Transportation.

All work proposed in the public way must be designed and constructed in accordance with the Department of Transportation Construction Standards for Work in the Public Way and in compliance with the Municipal Code of the City of Chicago. Prior to the

APPLICANT:

Ascend Real Estate Group, LLC

ADDRESS:

341 – 355 W. Walton St., 325 – 333 W. Walton St.,

900 – 920 N. Orleans St., 901 – 921 N. Orleans St., 324 – 332

W. Locust St., and 340 - 354 W. Locust St.

DATE INTRODUCED:

May 28, 2014

REVISED:

issuance of any Part II approval, the submitted plans must be approved by the Department of Transportation.

- This Plan of Development consists of eighteen (18) Statements: a Bulk Regulations Table; the following plans pertaining to the Applicant's proposed project (the "Project") prepared by Fitzgerald Associates Architects dated May 21, 2015 for Subarea A: Existing Land Use Area Map, Subarea Map, Property Line/ Planned Development Boundary Map, Existing Zoning and Street System Map, Landscape Plan, Site Plan, and Building Elevations (North, South, East, and West) Full-sized copies of the Site Plan, Landscape Plan and Building Elevations are on file with the Department of Planning and Development. In any instance where a provision of this Planned Development conflicts with the Chicago Building Code, the Building Code shall control. This Planned Development conforms to the intent and purpose of the Zoning Ordinance, and all requirements thereto, and satisfies the established criteria for approval as a Planned Development. In case of a conflict between the terms of this Planned Development Ordinance shall control.
- 5. The following uses shall be permitted on the Property:

Subarea A: Dwelling Units located above the ground floor, Commercial, Retail, Accessory Parking, and other related uses. Additionally 25% (38 spaces) of the number of accessory parking spaces required for residential uses may be leased out on a daily, weekly or monthly basis to persons who are not residents, tenants, patrons, employees or guests of the principal use.

Subarea B: Religious Assembly, Accessory Parking, Classrooms, as an accessory use to the religious assembly, and related uses.

- 6. On-Premise signs and temporary signs, such as construction and marketing signs, shall be permitted within the Planned Development, subject to the review and approval of the Department of Planning and Development. Off-Premise signs are prohibited within the boundary of the Planned Development.
- 7. For purposes of height measurement, the definitions in the Zoning Ordinance shall apply. The height of any building shall also be subject to height limitations established by the Federal Aviation Administration.
- 8. The maximum permitted Floor Area Ratio ("FAR") for the site shall be in accordance with the attached Bulk Regulations Table. For the purposes of FAR calculations and measurements, the definitions in the Zoning Ordinance shall apply. The permitted FAR identified in the Bulk Regulations Table has been determined using a Total Combined

APPLICANT:

Ascend Real Estate Group, LLC

ADDRESS:

341 – 355 W. Walton St., 325 – 333 W. Walton St.,

900 – 920 N. Orleans St., 901 – 921 N. Orleans St., 324 – 332

W. Locust St., and 340 -- 354 W. Locust St.

DATE INTRODUCED:

May 28, 2014

REVISED:

Net Site Area of 55,681 square feet (Subarea A, Net Site Area: 21,890 square feet and Subarea B, Net Site Area: 33,791 square feet).

- 9. Upon review and determination, "Part II Review", pursuant to Section 17-13-0610 of the Zoning Ordinance, a Part II Review Fee shall be assessed by the Department of Planning and Development. The fee, as determined by staff at the time, is final and binding on the Applicant and must be paid to the Department of Revenue prior to the issuance of any Part II approval.
- 10. The Site and Landscape plans shall be in substantial conformance with the Landscape Ordinance and any other corresponding regulations and guidelines. Final landscape plan review and approval will be by the Department of Planning and Development. Any interim reviews associated with site plan review or Part II reviews, are conditional until final Part II approval.
- 11. Prior to the Part II Approval (per Section 17-13-0610 of the Zoning Ordinance) of any additional improvements in Subarea B, the Applicant shall submit a site plan, landscape plan and building elevations for review and approval by the Department of Planning and Development. Review and approval by the Department of Planning and Development is intended to assure that specific development components conform with the Planned Development and to assist the City in monitoring ongoing development. Site Plan Approval Submittals need only include that portion of the Property for which approval is being sought by the Applicant. If the Applicant is seeking approval for a portion of the Property that represents less than an entire subarea, the Applicant shall also include a site plan for that area of the Property which is bounded on all sides by either public Rights-of-Way or the boundary of the nearest subarea. The site plan provided shall include all dimensioned and planned street Rights-of-Way.

No Part II Approval for any such improvement on Subarea B shall be granted until Site Plan Approval has been granted. If the Site Plan Approval Submittals substantially conform to the provisions of the Planned Development, the Department of Planning and Development shall approve the submittal in a prompt and timely manner. Following approval by the Department of Planning and Development, the approved Site Plan Approval Submittals, supporting data and materials shall be made part of the main file and shall be deemed to be an integral part of the Planned Development.

After approval of the Site Plan, changes or modifications may be made pursuant to the provisions of Statement 13. In the event of any inconsistency between approved plans and the terms of the Planned Development, the terms of the Planned Development shall govern. Any Site Plan Approval Submittals shall, at a minimum, provide the following information:

APPLICANT:

Ascend Real Estate Group, LLC

ADDRESS:

341 – 355 W. Walton St., 325 – 333 W. Walton St.,

900 – 920 N. Orleans St., 901 – 921 N. Orleans St., 324 – 332

W. Locust St., and 340 – 354 W. Locust St.

DATE INTRODUCED:

REVISED:

May 28, 2014

- fully-dimensioned site plan (including a footprint of the proposed improvements);
- fully-dimensioned building elevations;
- fully-dimensioned landscape plan(s) and Roof Plan (if applicable); and,
- statistical information applicable to the subject Sub-Area, including floor area, the applicable FAR, uses to be established, building heights and setbacks.

Site Plan Approval Submittals shall include all other information necessary to illustrate substantial conformance to the Planned Development

- 12. The Applicant shall comply with Rules and Regulations for the Maintenance of Stockpiles promulgated by the Commissioners of the Departments of Streets and Sanitation, Environment and Buildings, under Section 13-32-125 of the Municipal Code, or any other provision of that Code.
- 13. The terms and conditions of development under this the Planned Development ordinance may be modified administratively, pursuant to section 17-13-0611-A of the Zoning Ordinance by the Zoning Administrator upon the application for such a modification by the Applicant, its successors and assigns and, if different than the Applicant, the legal title holders and any ground lessors.
- 14. The Applicant acknowledges that it is in the public interest to design, construct and maintain the project in a manner which promotes, enables and maximizes universal access throughout the Property. Plans for all buildings and improvements on the Property shall be reviewed and approved by the Mayor's Office for People with Disabilities to ensure compliance with all applicable laws and regulations related to access for persons with disabilities and to promote the highest standard of accessibility.
- 15. The applicant acknowledges that it is in the public interest to design, construct, renovate and maintain all buildings in a manner that provides healthier indoor environments, reduces operating costs and conserves energy and natural resources. At the time of a hearing before the Chicago Plan Commission, all developments must be in substantial compliance with the current City of Chicago Sustainable Development Policy set forth by the Department of Planning and Development. The Applicant agrees to a minimum of "LEED" (Leadership in Energy and Environmental Design) basic certification. The Applicant also agrees to provide a vegetative ("green") roof system on a minimum of 50 percent of the net roof area for new buildings in Subarea A and 25 percent for all new buildings in Subarea B. "Net roof area" shall be defined as the total area of the flat roof minus any required perimeter setbacks, rooftop structures and roof-mounted equipment and mechanical penthouses required by the City Codes. A vegetative ("green") roof system of a minimum of 50 percent (6,978 square feet) of the net flat roof on Subarea A shall be installed and maintained. A vegetative ("green") roof system of a minimum of

APPLICANT:

Ascend Real Estate Group, LLC

ADDRESS:

341 - 355 W. Walton St., 325 - 333 W. Walton St.,

900 – 920 N. Orleans St., 901 – 921 N. Orleans St., 324 – 332

W. Locust St., and 340 - 354 W. Locust St.

DATE INTRODUCED:

REVISED:

May 28, 2014 May 21, 2015 25 percent of the net flat roof on Subarea B shall be installed and maintained. Copies of these standards may be obtained from DPD.

- 16. The Applicant acknowledges and agrees that this Project including 202 residential units is subject to the requirements of Section 2-45-110 of the Municipal Code (the "Affordable Housing Ordinance"). Any developer of a "residential housing project" within the meaning of the Affordable Housing Ordinance must: (i) develop affordable housing units as part of the residential housing project; (ii) pay a fee in lieu of the development of affordable housing units; or (iii) any combination of (i) and (ii). In accordance with these requirements and the Affordable Housing Profile Form attached hereto as Exhibit A, the Applicant has agreed to make a cash payment to the Affordable Housing Opportunity Fund in the amount of Two Million One Hundred Thousand Dollars (\$2,100,000) ("Cash Payment"), or \$100,000 per unit in lieu of providing 21 affordable housing units. At the time of each Part II review for the Project, Applicant shall update and resubmit the Affordable Housing Profile Form to DPD for review and approval. If the Applicant subsequently reduces the number of dwelling units in the Project, DPD shall reduce the amount of the Cash Payment accordingly without amending this Planned Development. Prior to the issuance of any building permits for the Residential Project, including, without limitation, excavation or foundation permits, the Applicant must make the required Cash Payment.
- 17. In order to develop the proposed improvements in Subarea A, the Applicant has contracted to acquire unused FAR and square footage (for minimum lot area purposes) from Subarea B (the "Development Rights"). The Property will have an initial FAR of 5.0 and a Net Site Area of 55,681 square feet. At the time the Applicant submits for Part II review to construct the improvements on Subarea A, the maximum permitted Buildable Area for Subarea A shall, without amendment to this Planned Development, increase by 124,301 square feet, the maximum number of permitted dwelling units for Subarea A shall increase by 73 dwelling units to a total maximum of 202 dwelling units, the maximum permitted Buildable Area for Subarea B shall decrease by 124,301 square feet and the maximum number of dwelling units for Subarea B shall decrease to zero (0) dwelling units, all as set forth in the Bulk Regulations and Data Table. Prior to Part II approval, Applicant shall deliver to the Department an executed and recorded Agreement of Covenants and Restrictions ("Covenant A") which shall set forth the amount of Development Rights acquired for the benefit of Subarea A. Delivery of Covenant A shall cause corresponding increases and decreases in FAR, Buildable Area and permitted dwelling units in Subarea A and Subarea B. The City of Chicago is not party to Covenant A and is not responsible for enforcing anything in said covenant other than the above provisions governing the transfer of floor area and dwelling units.

APPLICANT:

Ascend Real Estate Group, LLC

ADDRESS:

341 – 355 W. Walton St., 325 – 333 W. Walton St.,

900 – 920 N. Orleans St., 901 – 921 N. Orleans St., 324 – 332

W. Locust St., and 340 – 354 W. Locust St.

DATE INTRODUCED:

May 28, 2014

REVISED:

18. This Planned Development shall be governed by Section 17-13-0612 of the Zoning Ordinance. Unless substantial construction of the proposed improvements as contemplated in this Planned Development has commenced within six (6) years following the adoption of this Planned Development, and is diligently pursued, then this Planned Development shall expire. If this Planned Development expires under the provision of this section, then the Commissioner of the Department of Planning and Development shall initiate a Zoning Map Amendment to rezone the property to C1-5, Neighborhood Commercial District.

APPLICANT:

Ascend Real Estate Group, LLC

ADDRESS:

341 - 355 W. Walton St., 325 - 333 W. Walton St.,

900 – 920 N. Orleans St., 901 – 921 N. Orleans St., 324 – 332

W. Locust St., and 340 – 354 W. Locust St.

DATE INTRODUCED:

REVISED:

May 28, 2014 May 21, 2015

FINAL

PLANNED DEVELOPMENT BULK REGULATIONS AND DATA TABLE

FINAL FOR PUBLICATION

Site Area		
Gross Site Area:		
Public Right-of-Way:		

94,440 sq. ft. 38,759 sq. ft. 55,681 sq. ft.

Sub-arca A: Sub-area B:

Net Site Area:

21,890 sq. ft. 33,791 sq. ft.

Total Net Site Area:

55,681 sq. ft.

Maximum Height

Sub-area A: Sub-area B:

196'-0" feet 69'-0" feet

Floor Area Ratio & Buildable Area

Overall Maximum FAR:

5.0

Overall Maximum Buildable Area:

278,405 sq. ft.

Sub-area A:

Net Site Area:

21,890 sq. ft.

Buildable Area:

109,450 sq. ft.

Buildable Area

Transferred from Sub-Area B:

124,301 sq. ft.

Proposed Building Sq. Ft:

232,790 sq. ft.

Sub-area B:

Net Site Area:

33,791 sq. ft.

Buildable Area:

168,955 sq. ft.

Proposed Building Sq. Ft.:

44,654 sq. ft.

Transferred to Sub-area A:

124,301 sq. ft.

APPLICANT:

Ascend Real Estate Group, LLC

ADDRESS:

341 – 355 W. Walton St., 325 – 333 W. Walton St.,

900 – 920 N. Orleans St., 901 – 921 N. Orleans St., 324 – 332

W. Locust St., and 340 – 354 W. Locust St.

DATE INTRODUCED:

May 28, 2014

PLAN COMMISSION:

FINAL FOR PUBLICATION

<u>Maximum Number of</u> Dwelling Units:

Subarea A:

202

Subarea B:

0

Setbacks

Sub-area A:

Rear yard: 13 feet at residential floors (balconies at 7' setback

from property line)

Sub-area B:

In accordance with Site Plan Approval

Minimum Bicycle Spaces:

Sub-area A:

108

Sub-area B:

1 bike space per 10 car spaces

Minimum Parking Spaces:

Sub-area A:

149

Sub-area B:

150

Loading Spaces:

Sub-area A:

1

(10' x 25')

Sub-area B:

1

(10' x 25')

APPLICANT:

Ascend Real Estate Group, LLC

ADDRESS:

341 – 355 W. Walton St., 325 – 333 W. Walton St.,

900 – 920 N. Orleans St., 901 – 921 N. Orleans St., 324 – 332

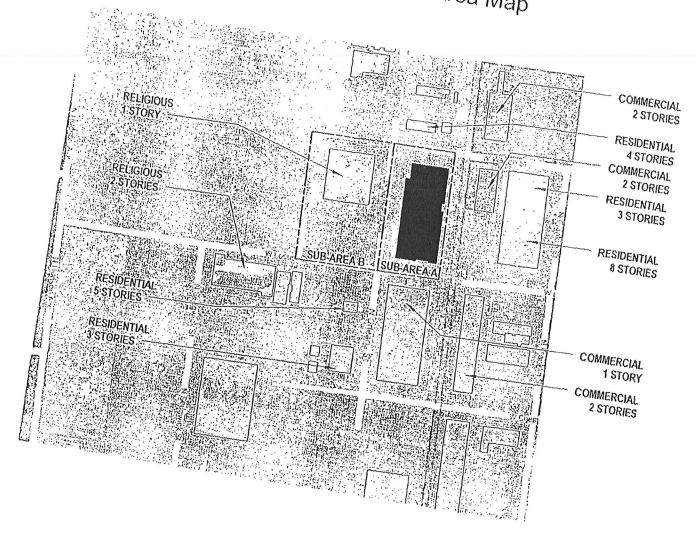
W. Locust St., and 340 – 354 W. Locust St.

DATE INTRODUCED:

May 28, 2014

PLAN COMMISSION:

Rlanned Development No. Existing Land Use Area Map



INDICATES AREA OF PLANNED DEVELOPMENT

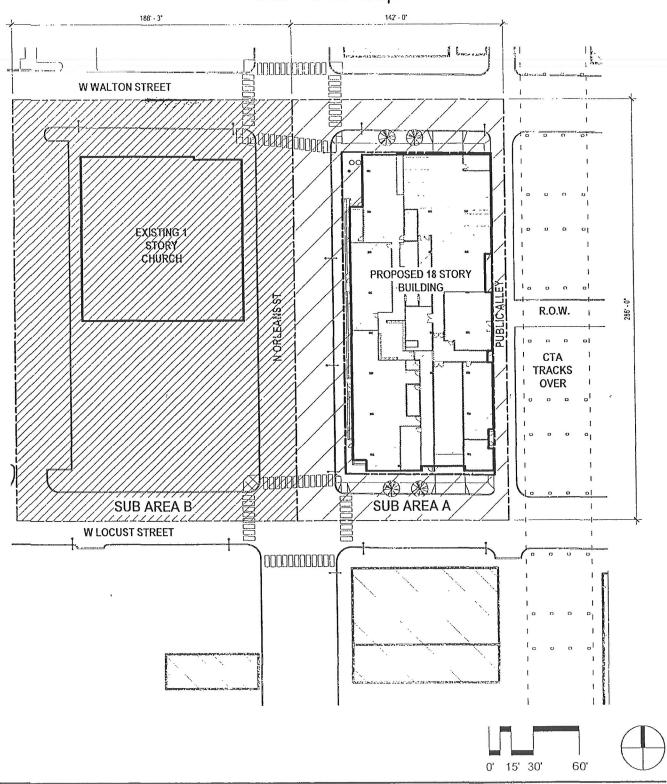
Applicant: Address:

Ascend Real Estate Group LLC

Ascend Real Estate Group LLC 341 - 355 W. Walton St., 900 - 920 N. Orleans St., 901 - 921 N. Orleans St., 324 - 332 W. Locust St., 340 - 354 W. Locust St., 340 - 354 W. Locust St. May 28, 2014

Date: Revised:

Planned Development No. Sub-Area Map



Applicant:

Ascend Real Estate Group LLC

Address:

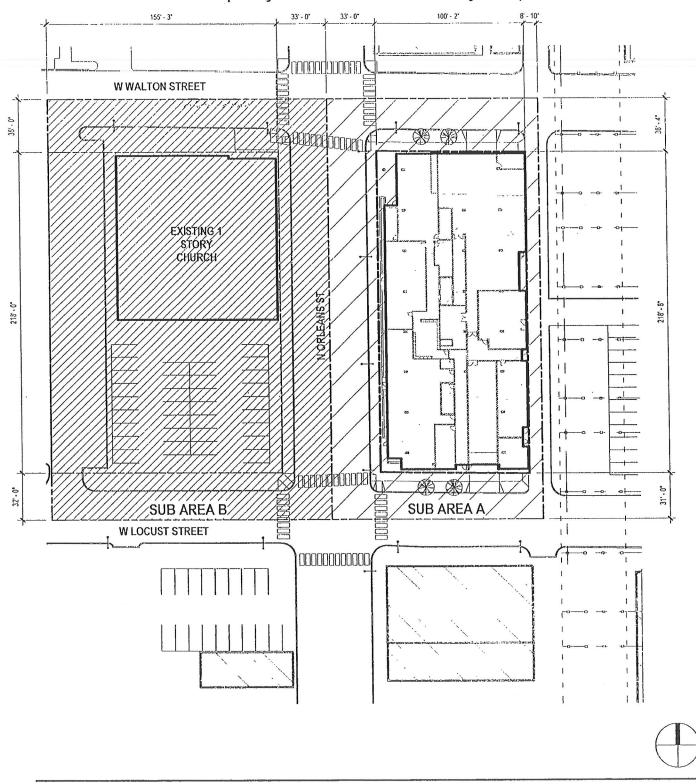
341 - 355 W. Walton St., 325 - 333 W. Walton St., 900 - 920 N. Orleans St., 901 - 921 N. Orleans St., 324 - 332 W Locust St., 340 - 354 W. Locust St.

Date:

May 28, 2014

Revised:

Planned Development No. Property Line / PD Boundary Map



Applicant:

Ascend Real Estate Group LLC

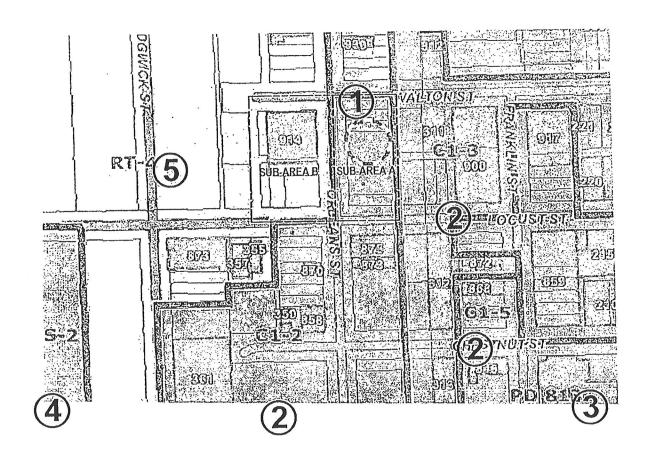
Address

341-355 W. Walton St., 325-333 W. Walton St., 900-920 N. Orleans St., 901-921 N. Orleans St., 324-332 W. Locust St., 340-354 W. Locust St.

May 28, 2014

Date: Revised:

- Planned Development No. Existing Zoning and Street System Map



INDICATES AREA OF PLANNED DEVELOPMENT

INDICATES ZONING BOUNDARY

KEY

COMMUNITY SHOPPING

19345 NEIGHBORHOOD COMMERCIAL

PD - PLANNED DEVELOPMENT APPLICATION

PARKS AND OPEN SPACE

RESIDENTIAL

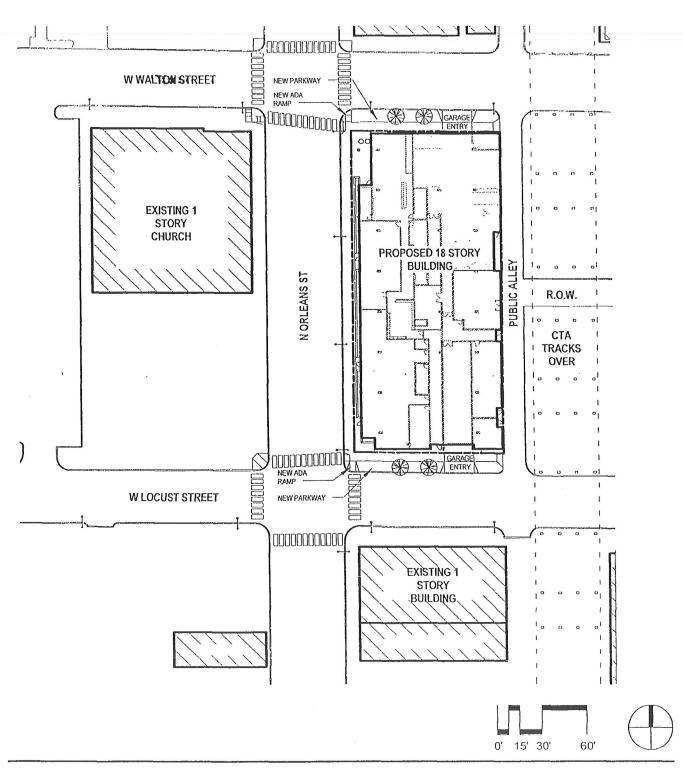


341 – 355 W. Walton St., 325 – 333 W. Walton St., 900 – 920 N. Orleans St., 901 – 921 N. Orleans St., 324 – 332 W. Locust St., 340 – 354 W. Locust St.

May 28, 2014 Date: May 21, 2015 Revised:

Address:

Sub-Area A - Generalized Site Plan



Applicant:

Ascend Real Estate Group LLC

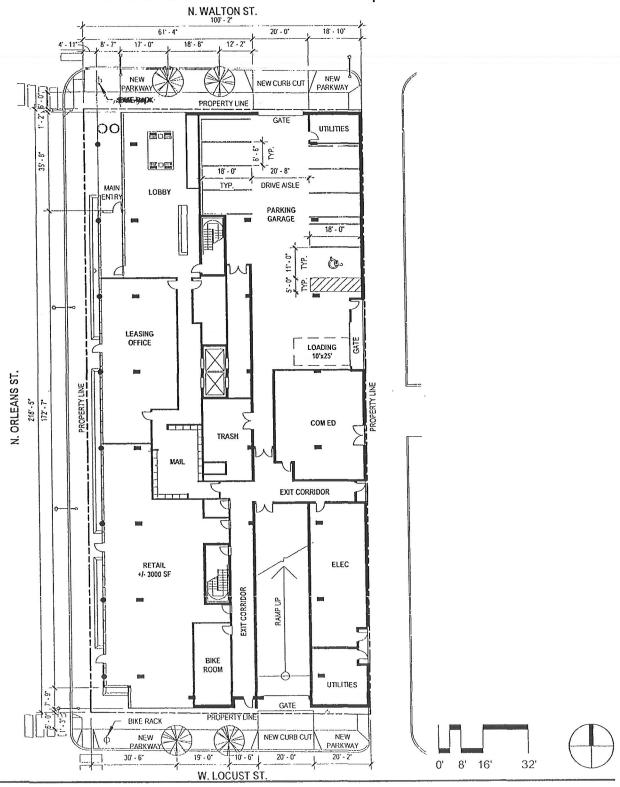
Address:

341-355 W. Walton St., 325-333 W. Walton St., 900-920 N. Orleans St., 901-921 N. Orleans St., 324-332 W. Locust St., 340-354 W. Locust St.

Date: Revised: May 28, 2014

sed: May 21, 2015

Planned Development No. Ground Floor and Landscape Plan



Applicant:

Ascend Real Estate Group LLC

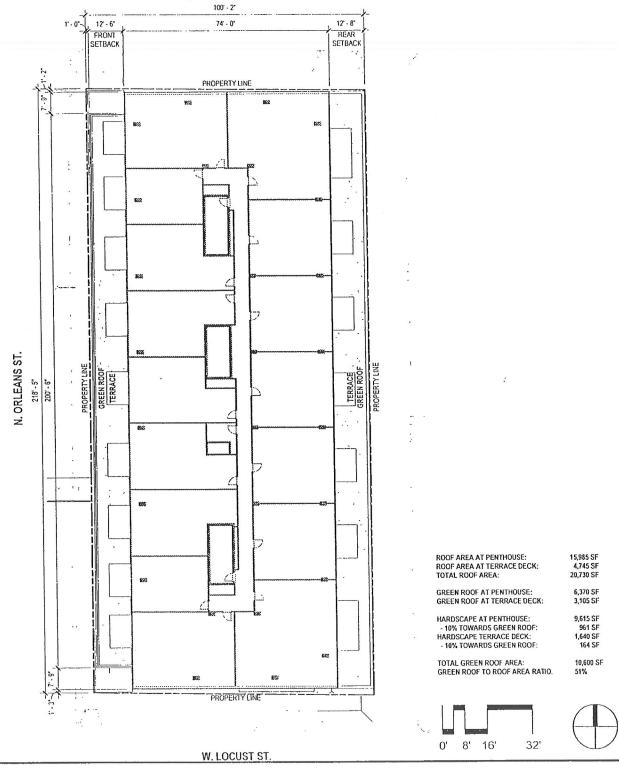
Address:

341 – 355 W. Walton St., 325 – 333 W. Walton St., 900 – 920 N. Orleans St., 901 – 921 N. Orleans St., 324 – 332 W. Locust St., 340 – 354 W. Locust St.

Date: Revised: May 28, 2014

Planned Development No. Terrace Roof Deck

N. WALTON ST.



Applicant.

Ascend Real Estate Group LLC

Address: 3

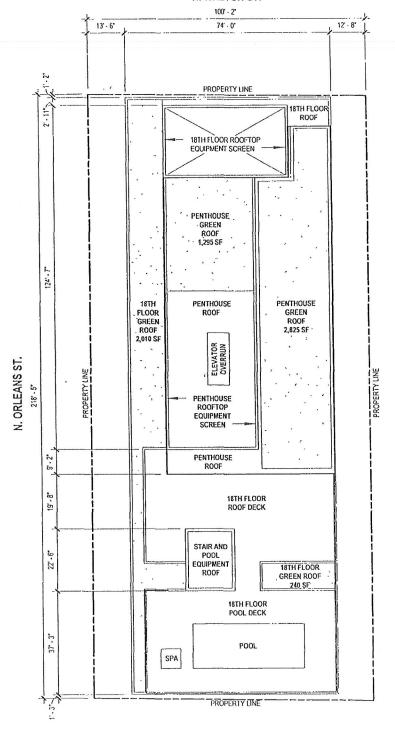
341 – 355 W. Walton St., 325 – 333 W. Walton St., 900 – 920 N. Orleans St., 901 – 921 N. Orleans St., 324 – 332 W. Locust St., 340 – 354 W. Locust St.

Date: Revised: May 28, 2014 May 21, 2015

FINAL FOR PUBLICATION

Planned Development No. Roof Plan

N. WALTON ST.



ROOF AREA AT PENTHOUSE:
ROOF AREA AT TERRACE DECK:
TOTAL ROOF AREA:

GREEN ROOF AT PENTHOUSE:
GREEN ROOF AT TERRACE DECK:
3,105 SF

HARDSCAPE AT PENTHOUSE:
-10% TOWARDS GREEN ROOF:
-10% TOWARDS GR





W. LOCUST ST.

Applicant:

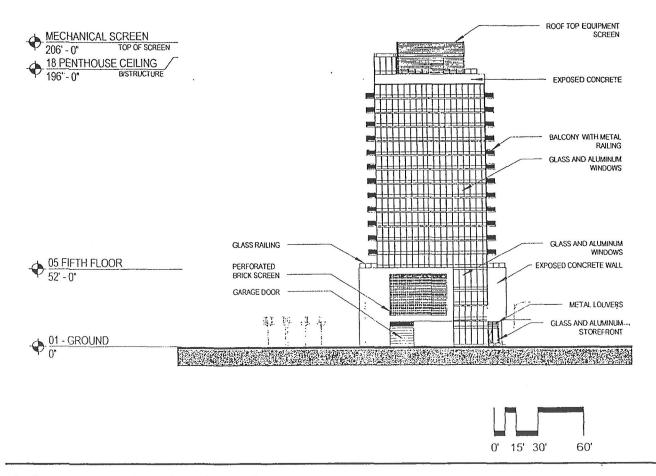
Ascend Real Estate Group LLC

Address:

341 – 355 W. Walton St., 325 – 333 W. Walton St., 900 – 920 N. Orleans St., 901 – 921 N. Orleans St., 324 – 332 W. Locust St., 340 – 354 W. Locust St.

Date: Revised: May 28, 2014

Planned Development No. North Elevation



Applicant.

Ascend Real Estate Group LLC

Address.

341 - 355 W. Walton St., 325 - 333 W. Walton St., 900 - 920 N. Orleans St.,

901 - 921 N. Orleans St., 324 - 332 W. Locust St., 340 - 354 W. Locust St.

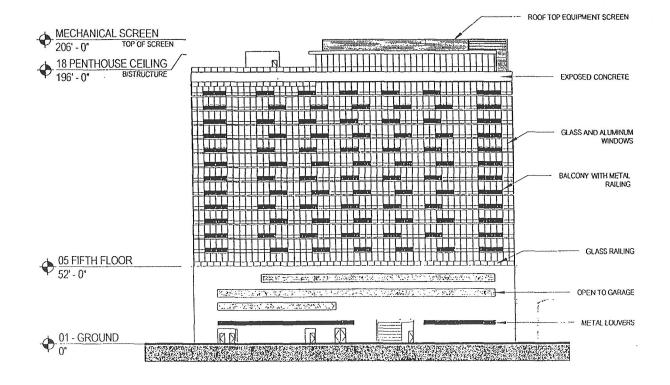
Date:

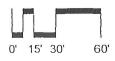
May 28, 2014

Revised:

Planned Development No. East Elevation

FINAL FOR PUBLICATION





Applicant:

Ascend Real Estate Group LLC

Address:


341-355 W. Walton St , 325-333 W. Walton St , 900-920 N. Orleans St .. 901-921 N. Orleans St ., 324-332 W. Locust St ., 340-354 W. Locust St .

Date:

May 28, 2014

Revised:

Planned Development No. South Elevation



Applicant:

Ascend Real Estate Group LLC

Address:

341 - 355 W. Walton St., 325 - 333 W. Walton St., 900 - 920 N. Orleans St., 901 - 921 N. Orleans St., 324 - 332 W. Locust St., 340 - 354 W. Locust St.

Date:

May 28, 2014

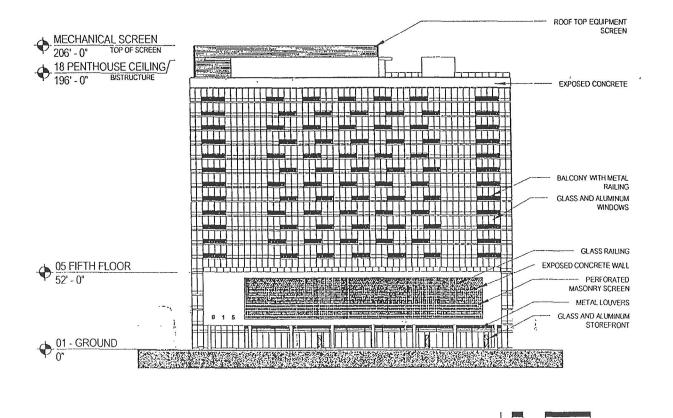
Revised:

May 21, 2015

0' 15' 30'

60'

West Elevation



Applicant:

Ascend Real Estate Group LLC

Address:

341-355 W. Walton St., 325-333 W. Walton St., 900-920 N. Orleans St., 901-921 N. Orleans St., 324-332 W. Locust St., 340-354 W. Locust St.

Date:

May 28, 2014

Revised:

May 21, 2015

0' 15' 30'

60'

Affordable Housing Profile Form (Rental)

Submit this form to the Department of Planning & Development for each project that triggers an affordability requirement (including CPAN, ARO, and the Density Bonus).

This completed form should be returned (via e-mail, fax, postal service or interoffice mail), to: Kara Breems, Department of Planning & Development, 121 N. LaSalle Street, Chicago, IL 60602. E-mail: kara.breems@cityofchicago.org Telephone: (312) 744-6746.

For information on these programs/requirements, visit www.cityofchicago.org/dpd

Date: May 14 2015							
SECTION 1: DEVELOPMENT INFORMATION Development Name: 915 N. Orleans Development Address: 915 N. Orleans Ward: Alderman Burnett - 27th Ward If you are working with a Planner at the City, what is his/her name? Fernado Tspinoza Type of City involvement: Land write-down (check all that apply) Financial Assistance (If receiving TIF assistance, will TIF funds be used for housing construction?							
SECTION 2: DEVELOPER INFORMATION Developer Name: Ascend Real Estate Group LLC Developer Contact (Project Coordinator): William Wolk Developer Address: 912 W. Lake Street Chis. II. 60607 Email address: 5 wolk@AREGILG. Com May we use email to contact you? (Yes) No Telephone Number: 312 251-9216							
SECTION 3: DEVELOPMENT INFORMATION a) Affordable units required							
For ARO projects: 202 x 10%* = 21 (always round up) Total units total affordable units required *20% if TIF assistance is provided							
For Density Bonus projects: X 25% =							
*Note that the maximum allowed bonus is 20% of base FAR in dash-5; 25% in dash-7 or -10; and 30% of base FAR in dash-12 or -16 (www.cityofchicago.org/zoning for zoning info).							
b) building details							
In addition to water, which of the following utilities will be included in the rent (circle applicable):							
Cooking gas electric gas heat electric heat other (describe on back)							
Is parking included in the rent for the: affordable units? yes no market-rate units? yes no figure parking is not included, what is the monthly cost per space?							

Estimated date for the commencement of marketing: January 2011 Estimated date for completion of construction of the affordable units:

For each u	ınit configur	ation, fill ou	a separa	te row, as app	licable (see	e example)			
	Unit Type*	Number of Units	Number of Bedroo ms/Unit	Total Square Footage/Unit	Expected Market Rent	Proposed Affordable Rent*	Proposed Level of	Unit Mix OK to proceed?	
Example	1 bed/1 bath	4	1	800	\$1000	759	60%		
Affordable Units	NA								
Market Rate						N/A	N/A		
Units						N/A	N/A		
						N/A	N/A		
*Rent amount	s updated annua	ally in the "City"	of Chicago's N	Aaximum Affordable	Monthly Rent	Chart"			
When do you expect to make the payment -in-lieu? Building Permit - December 2015 (typically corresponds with issuance of building permits) Month/Year For ARO projects, use the following formula to calculate payment owed: \[\frac{100}{\text{Number of total units}} \times \frac{100}{\text{Number of total units}} \ti									
				Bonus fees-in-i		ons) p	ledian Land Pr er Base FAR F		
	Loop: Chicago River on north/west; Congress on south; Lake Shore Dr on east \$31 North: Division on north; Chicago River on south/west; Lake Shore Dr. on east \$43								
South: Co	South: Congress on north; Stevenson on south; Chicago River on west; Lake Shore Dr. on east \$22								
							\$29		
Kara Bree	19h			Date	-15-	15	,		
Develope	(Nov (Project Co	UC pordinator			14/15				