

City of Chicago



Or2015-394

Office of the City Clerk

Document Tracking Sheet

Meeting Date:

7/29/2015

Sponsor(s):

Hairston (5)

Type:

Order

Title:

Issuance of permits for sign(s)/signboard(s) at 1414 E 59th

SI

Committee(s) Assignment:

Committee on Zoning, Landmarks and Building Standards

COMMITTEE ON ZONING, LANDMARKS & BUILDING STANDARDS

(signs)

ORDERED, That the Commissioner of Buildings is hereby directed to issue a sign permit to:

Doyle Signs, Inc 232 W Interstate Road Addison, IL 60101

For the erection of a sign/signboard over 24 feet in height and/or 100 square feet (in area of one face) at:

The University of Chicago 1414 E 59th Street Chicago, IL 60637

Dimensions: Length: 15 feet – 7 inches

Height: 6 feet - 10 inches

Height above grade/roof to top of sign: 6' feet - 9-3/4" inches

TOTAL SQUARE FOOT AREA: 106 square feet Monument Sign

Such sign(s) shall comply with all applicable provisions of TITLE 17 of the Chicago Zoning Ordinance and all other applicable provisions of the Municipal Code of the CITY OF CHICAGO governing the construction and maintenance of outdoor sign, signboards and structures.

5th Ward Alderman Leslie Hairston

Liste A Hauston

EPARTMENT OF BUILDINGS

	5)	ğu Permik	zpplicat	100				
APPROVAL NUMBER	application number 100599142	ANNUAL FEE	٧	VORK CODE		DRAWI ATTAC	HED TEST	res IO
ATE OF APPLICATION	06/09/2015			FLAT (OR BOX			
DDRESS OF SIGN			ë	FŤ	iN		FT	IN

1414 E 59TH ST, 60637-BUILDING ORIGINAL PERMIT NUMBER TYPE OF PERMIT NEW CONSTRUCTION (SIGN) PAYER OF ANNUAL INSPECTION THE UNIVERSITY OF CHICAGO, 5235 S. HARPER CT. SIGN WILL READ CHICAGO, IL 60615 THE UNIVERSITY OF CHICAGO (773)834-1825 X SIGN MANUFACTURER DOYLE SIGNS, INC ADDRESS WHERE SIGN CAN BE SEEN PRIOR TO ERECTION

TICKET NUMBER 0 TYPE OF SUPPORT FOR SIGN **GROUND STRUCTURE** SIGN BOARD SUPPORT MEMBERS NONE ANNUAL FEE 400.00 CONSTRUCTION FEE

400.00

200.00

\$ 200.00

	TYPE OF SIGN	FLAT C	R B	OX			
では、	LENGTH	ғт 15		7	HEIGHT	ft 6	и 01
はままれる	AREA	sq ft 106			WEIGHT		LBS 500
The state of	SIGN HEIGHT ABOV	'E GRADE/ROOF					FT 1
ΗA	APE OF SIGN RI	EGULAR					

NO OF LAMPS	5	TOTAL WATTAGE 480
TYPE OF LAMP	OTHER	
NO OF BALLACT	TRANSFORMERS	INDUST OF MR LANGUE BANKS

		! 		120	
	CUNTRACTOR W	ILL INSTALL	N Y	FEEDERS C'USTOMER LEADS	_
TYPE	OF SWITCH	SPECIAL			

LOCATION OF SWITCH	LISTED FLUSH TOGGLE
SIGN LOCATION	
INSTALLATIO	N OF (1) NEW DOUBLE FACED
INTERNALLY	ILLUMINATED MONUMENT SIGN TO BE
MOUNTED PE	R THE ATTACHED SITE DI AN

The undersigned certify that the statements in this application are true and correct and that all work done under the proposed permit will conform to the requirements of the Chicago Municipal Code

Check # for Zoning

Check # for DCAP

	REG NO	E92684	BOND NO COULD 966	REG NO	E92684
ELECT CONTR DOYLE SIGINS INC		ELECTR	SIGN ERECTOR DOYLE SIGINS INC	,	SIGNER
ADDRESS 232 INTERSTATE RD - P.O BOX 10 ADDISON, IL 60101-	68		ADDRESS 232 INTERSTATE RD - P.O. BO ADDISON IL, 60101-	X 1068	
SUPERVISOR SIGNATURE			SIGNATURE		1

The permit issued on this application will authorize only signs here applied for 1f other signs are to be erected they must be covered by additional permits

City of Chicago Rahm Emanuel, Mayor



Department of Buildings Felicia Davis, Commissioner

1017 B FEE

TOTAL FEE

AMOUNT PAID

BALANCE DUE

PAC COLLEGE Other	SIGN BOND REQUIRED? YE	SS
Name' THE UNIVERSITY OF CHICAGO	COUNCIL ORDER REQUIRED X YE	S
LIC#: NOT REGUIRED		
Renewal Date:	IS SPECIAL PERMISSION REQUIRED FROM CHIE	F ELECTRICAL
Projects Over:	YES	
N Private Property		
Y Public Way Grant Permit # 1111282	IF YES, ATTACH LETTER OF REQUEST	
X Planned Development/Manufacturing PMD/PD# 43 Zoning District OTHER Other PD43	TIME STAMP	
TYPE OF SIGN	1	
ADVERTISING X ILLUMINATE MOVEABLE		
X BUSINESS FLASHING	1	
TOTAL STREET FRONTAGE OF LOT (IN FEET) 800		
TOTAL AREA OF NEW SIGN (SQ FT) 106		
TOTAL AREA OF ALL SIGNS ON LOT (SQ.FT) 150		
HEIGHT OF SIGN ABOVE GRADE (TO TOP) 7ft 10in		
DISTANCE OF CURB LINE OUTER EDGE (ft) 44	SIGN CLERK	APPROVED FOR PERMIT
DISTANCE OF STRUCTURE INNER EDGE (ft) 49		
DISTANCE FROM (ft):	REMARKS	
A PUBLIC PARK (OVER 10 ACRES)		
B EXPRESSWAY (IF LESS THAN 1,000 FT.)		
C RESIDENCE DISTRICT (ADVERTISING SIGNS ONLY)		
IF REPLACEMENT SIGN OR CHANGE OF FACE, WHAT DOES THE EXISTING SIGN READ?		
Original Payee:		
Landmark Hold: Status:		
ZONING (OFFICE USE ONLY)		
1		
i		
į		

Expediter:		
		License #:
Phone #:	Mobile #:	Email:
Website:		
	Section 3 - Sign	and Structure Details
	(Please che	ck all that apply)
Sign Category:		
On-Premise (Business	ID): ☐ Dynamic ᠍⊠Static	
Business License # of	Tenant Business: Not Required	
Off-Premise (Advertisi	ng): 🛘 Dynamic 🗘 Static	
Temporary: 🗆 Spec	ial Event: 🗖	
Sign will read (Please pro	ride a description, picture and sho	p drawing):
The	e University of Chicago	
Type of sign (Mark all that	apply):	
☐ Awning	☐ Canopy ☐ Freestanding ☐ I	Marquee 🛘 Projecting 🗘 Dynamic Image Display
☐ Wall ☐	Painted ☐ Cabinet/Frame ☐ Viny	l ☐ Projected image ☐ Flashing
☐ High Ris	e Building 🗆 Hotel/Hospitals 🗀 0	ther buildings:
What is the	dimension of the wall on which the	sign will be installed?
ls the sign or sign structur		☐ Yes ☑k No If yes, which wall of building? N E S W
Does any portion of the whether occupied or no		cover, obscure or obstruct an existing window in a residential unit
Does any portion of the sig	n, sign structure, or attachments	extend on or over the public way? 😡 Yes 🛚 No
If yes, what is the public	c way use permit number?11	11282
Sign Panels: Back to back w	rithin 30 degrees of parallel 💂 Yes	□ No
Number of Faces:2		
	_	ng 🗆 Windows 🗆 Other:
, ,	sign or sign structure extend 24 inc 9 of the Municipal Code of Chicago	

Picture or rendering must be attached depicting sign placement with before and after view.

CITY OF CHICAGO SIGN PERIVITY APPLICATION CONTINUED. Section 3 continued
Dimensions of Sign Structure (i.e. cabinet, frame, awning, canopy)
Length: 15 Feet 7 Inches Height: 6 Feet 10 Inches Depth: 2 Feet 0 Inch
Area: <u>106</u> Sq Ft. Weight: <u>500</u> lbs.
Shape of Sign:regular
Sign Keight above Grade:
From Grade to Bottom of sign or sign structure, whichever is lowest:1Ft.
From Grade to Top of sign or sign structure, whichever is highest:7Ft.
Is City Council Order required?*
*All signs in excess of 100 Square Feet in area OR in excess of 24 feet above grade require a City Council Order pursuant Section 13-20-680 of the Municipal Code of Chicago
Dimension of Sign Elements pursuant to Section 17-12-0601 of the Chicago Zoning Ordinance:
Length: 15 Feet 7 Inches Height: 6 Feet 10 inches Area: 106 Sq Ft.
Number of Lamps:5 Total Wattage:480 Type of Lamp:LED Number of Ballast/Transformers:2
Max Nits Max Foot Candles Message Time (Screen Hold):seconds
Self Dimming Capability: ☐ Yes ☐ No
What is the total of the sign face area devoted to dynamic image display? Sq Ft.
Section 4 - Zoning Information
Zoning District or Planned Development #: PD43
s sign located in a special sign district? □ Yes ☑×No
If yes: ☐ Michigan Avenue Corridor ☐ Oak Street Corridor ☐ State Street/Wabash Avenue Corridor
otal Street frontage of Zoning Lot: 800 (Ft.)
otal Area of new sign: (Sq Ft.) Gross Area of all proposed signs: 106 (Sq Ft.)
otal Area of all existing signs on Zoning Lot:44 (Sq Ft.)
Picture or rendering must be attached denicting sign placement with before and after view.

Section 4 continues on next page

STATE OF GH	icago. Sign: Permit Application: continued - 🐉 🖰
Section 4 continued	
Distance from outer edge of sign or etr	ueture te curb line: (Ft.)
Distance from inner edge of eign or eig	n structure to early line: (Ft.)
Distance from:	
Public Park 10 acres or more:	(Ft.)
Public Park 2 acres or more:	(Ft.)
Expressway or foll Road:	(Ft.)
Lake Shore Drive:	(Ft.)
Michigan Avenue (Oak St. to Roose	velt Rd.):(Ft.)
Residential District:	(FC.)
Residential building in a D district:	(Ft.)
Existing off-premise/advertising sig	ns on same side of street? 🗆 Yes 🖼 No
in a B or C District:	(Ft.)
In a D or M District:	(Ft.)
Waterways:	(Ft.)
Property of the Control of the Contr	SECTION SUSPECTMENT FOR A SECTION SUSPECTION OF THE SECTION OF THE
If yes, were permits issued for the sig	er replace an existing sign? Yes No Yes No Replaced, changed or altered? Yes No
If yes, were permits issued for the sig If yes, please list each permit numbe	gn being replaced, changed or altered? □ Yes □ No er and date each permit was issued:
If yes, were permits issued for the sig If yes, please list each permit numbe Permit Number:	gn being replaced, changed or altered? Yes No r and date each permit was issued: Date issued:
If yes, were permits issued for the sign of the sign o	gn being replaced, changed or altered? Yes No r and date each permit was issued: Date issued: Date issued:
If yes, were permits issued for the sign of the sign o	gn being replaced, changed or altered? Yes No er and date each permit was issued: Date issued: Date issued: Date issued:
If yes, were permits issued for the sign of the sign o	gn being replaced, changed or altered? Yes No er and date each permit was issued: Date issued: Date issued: Date issued: Date issued:
If yes, were permits issued for the significant yes, please list each permit number. Permit Number: Permit Number: Permit Number: Does the proposed sign change a state of the proposed sign change or all poes the proposed sign change an or other proposed sign change an other proposed sign change an or other proposed sign change and other propose	gn being replaced, changed or altered?
If yes, were permits issued for the significant yes, please list each permit number. Permit Number: Permit Number: Permit Number: Does the proposed sign change a state of the proposed sign change or all poes the proposed sign change an or other proposed sign change an other proposed sign change an or other proposed sign change and other propose	gn being replaced, changed or altered? □ Yes □ No er and date each permit was issued: Date issued: Date issued: Date issued: atic sign to a dynamic image display sign? □ Yes □ No lter the square footage or the height of the sign or sign structure? □ Yes □ No
If yes, were permits issued for the significant yes, please list each permit number. Permit Number: Permit Number: Permit Number: Does the proposed sign change a state of the proposed sign change and ones the proposed sign change and other proposed sign	gn being replaced, changed or altered?
If yes, were permits issued for the significant yes, please list each permit number. Permit Number: Permit Number: Permit Number: Does the proposed sign change a state of the proposed sign change or all poes the proposed sign change and one of the proposed sign change are one of the proposed sign change and one of the proposed sign change are one of the proposed sign change and one of the proposed sign change are one of the proposed sign change are one of the proposed sign change and one of the proposed sign change are one o	gn being replaced, changed or altered? □ Yes □ No er and date each permit was issued: □ Date issued: □ □ □ □ Date issued: □ □ □ □ Date issued: □ □ □ □ □ Date issued: □ □ □ □ □ □ □ □ □ □ □ □ □ □ □ □ □ □ □
If yes, were permits issued for the significant for the significant for the significant formula in the	gn being replaced, changed or altered?
If yes, were permits issued for the significance of Real Property. If yes, please list each permit number. Permit Number: Permit Number: Permit Number: Does the proposed sign change a state of the proposed sign change or all poes the proposed sign change and of the proposed sign change as the proposed sign change and of the proposed sign change are proposed sign change and of the proposed sign change are proposed sign change and of the proposed sign change are proposed sign change and of the proposed sign change are proposed sign change are proposed sign change and of the proposed sign change are proposed sign ch	gn being replaced, changed or altered?
If yes, were permits issued for the significant for the significant for the significant formula in the	er and date each permit was issued: Date Issued: Date issued: Date issued: Date issued: Date issued: Date issued: Date issued: Date issued: Date issued: Date issued: Date issued: Date issued: Date issued: Date issued: Date issued: Date issued:
If yes, were permits issued for the significance of the proposed significance of	gn being replaced, changed or altered?

City of Chicago Sign Permit Application continued:

	For Office Use		
2	ONING	PUBLIC WAY	
n Review Fee:			
	T. 15 A		
Zoning Review Fee: \$	Total Fee: \$		

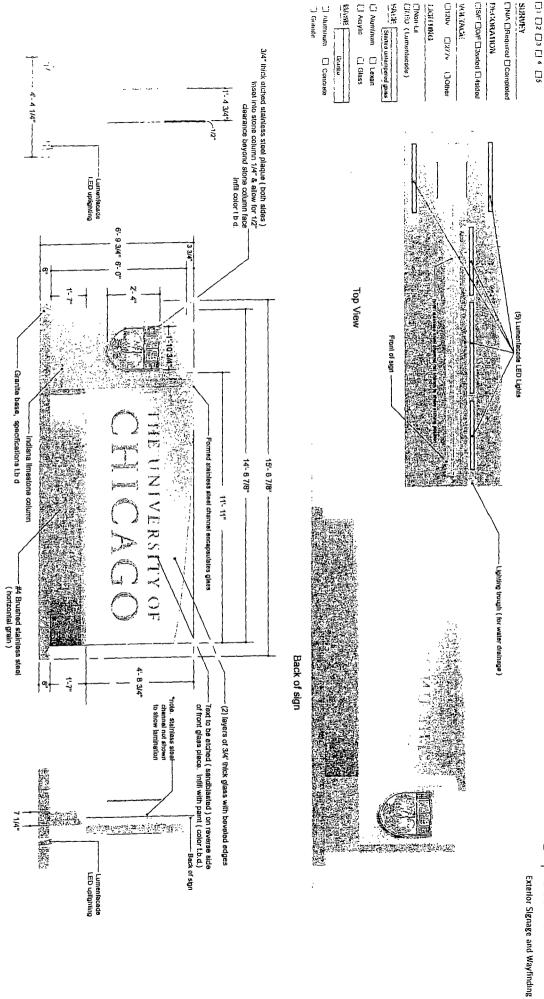
* Once zoning fee is paid, this application is valid for a period of up to six months from payment date.

Applies to sign permits applied for on or after April 2, 2014.

City of Chicago Mayor Rahm Emanuel



Department of Buildings Felicia Davis, Commissioner



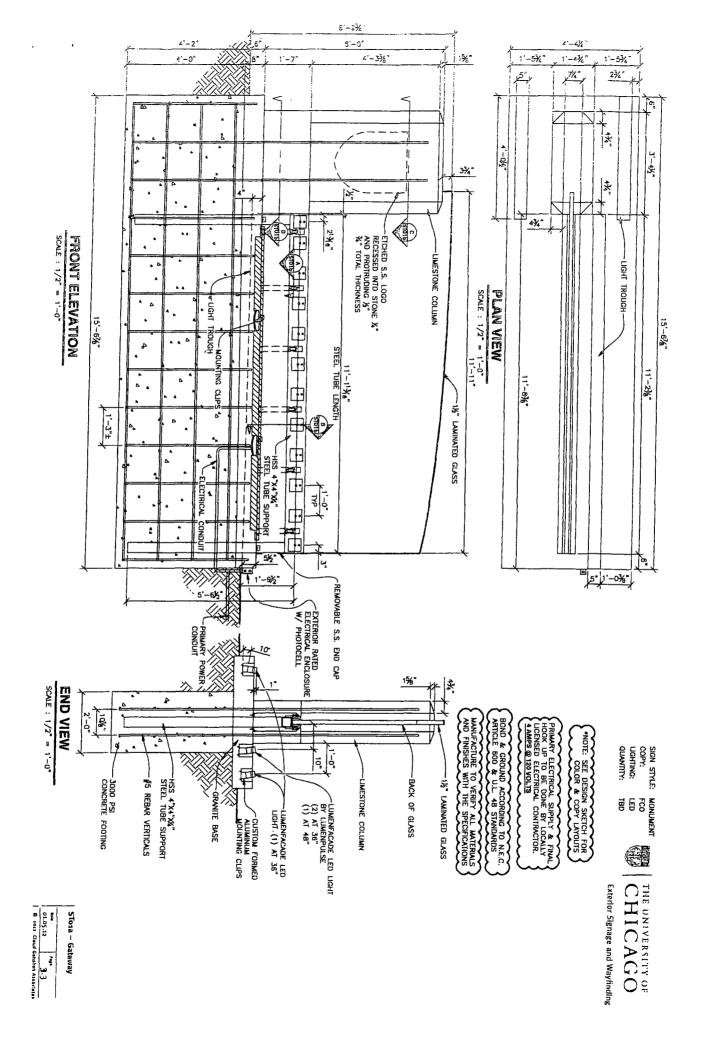
野瀬丁

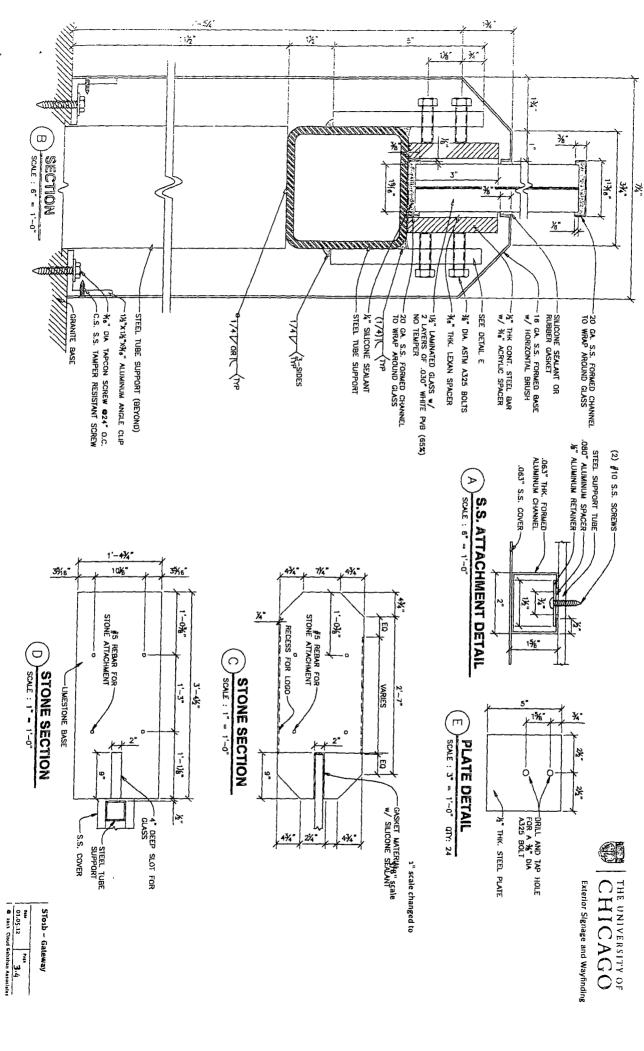
() Grande

[] Acıylıc

01.05.12

D 2013 Cloud Gehahen Aszaciates 3.2 STo1 - Gateway





The University of Chicago CAMPUS MAP LOCATION Site B

