

City of Chicago

Office of the City Clerk Document Tracking Sheet



Or2015-401

Meeting Date:

Sponsor(s):

Type:

Title:

Committee(s) Assignment:

7/29/2015

Cochran (20)

Order

Issuance of permits for sign(s)/signboard(s) at 1414 E 59th St Committee on Zoning, Landmarks and Building Standards

COMMITTEE ON ZONING, LANDMARKS & BUILDING STANDARDS

(signs)

٠.

ORDERED, That the Commissioner of Buildings is hereby directed to issue a sign permit to:

Doyle Signs, Inc 232 W Interstate Road Addison, IL 60101

For the erection of a sign/signboard over 24 feet in height and/or 100 square feet (in area of one face) at:

The University of Chicago 1414 E 59th Street Chicago, IL 60637

Dimensions: Length: 15 feet – 7 inches

Height: 6 feet – 10 inches

Height above grade/roof to top of sign: 6' feet - 9-3/4" inches

TOTAL SQUARE FOOT AREA: 106 square feet Monument Sign

Such sign(s) shall comply with all applicable provisions of TITLE 17 of the Chicago Zoning Ordinance and all other applicable provisions of the Municipal Code of the CITY OF CHICAGO governing the construction and maintenance of outdoor sign, signboards and structures.

20th Ward Alderman Willie Cochran

DEPARTMENT OF BUILDINGS								
Sign Perniti Application								
APPROVAL NUMBER	APPLICATION NUMBER 100599142	ANNUAL FEE	W	ORK CODE		DRAWIN ATTACH		YES
UATE OF APPLICATION 06/09/2015			TYPE OF SIGN	FLAT OF	RBOX			
DDRESS OF SIGN 1414 E 59TH ST, 606:	37-		LENGTH	гт 15	או 7	HEIGHT	гт. 6	וא 10
UILDING	ORIGINAL PERMIT NUMBER			sq ft. 106		WEIGHT		lbs. 500
YPE OF PERMIT NEW CON	STRUCTION (SIGN)		SIGN HEIGHT ABOVE GRADE/ROOF			-		
AYER OF ANNUAL INSPECTION THE UNIVERSITY OF (CHICAGO,		SHAPE OF SIGN REGULAR					
5235 S. HARPER CT. CHICAGO, IL 60615 (773)834-1825 X			sign will read THE UNIVERS	TY OF CHI	CAGO		<u> </u>	
IGN MANUFACTURER JOYLE SIGNS, INC			NO OF LAMPS	5		TOTAL WATTAG 480	ε	
DDRESS WHERE SIGN CAN BE SEEN PRIOR TO ERECTION			TYPE OF LAMP OTHER					
ICKET NUMBER 0 D H+ E3UCO			NO OF BALLAST	ransformers 2		120	ANSFORMERS	
YPE OF SUPPORT FOR SIGN GROUND STRUCTURE			CUNTRACTUR WILL INSTALL N FEEDERS					
GN BOARD SUPPORT MEMBERS NONE			TYPE OF SWITCH	SPECIAL	,			
NNUAL FEE			LOCATION OF SWITCH	LISTED	FLUSH TO	OGGLE	<u></u>	
ONSTRUCTION FEE 017 B FEE OTAL FEE MOUNT PAID IALANCE DUE	AID 200.00 Check # for DCAP SIGN LOCATION OF (1) NEW DOUBLE FACED INTERNALLY ILLUMINATED MONUMENT SIGN TO BE MOUNTED PER THE ATTACHED SITE PLAN							
The undersigned certify that the statements in this application are true and correct and that all work done under the pronosed permit will conform to the requirements of the Chicago Municipal Code								
	REG. NO.	E92684	BOND NO LOY	6966	2	REG. NO	E92	684
ELECT CONTR			SIGN ERECTOR	-				

DOYLE SIGINS INC	- ELECTR	DOYLE SIGINS INC	SIGNER
ADDRESS		ADURESS	
232 INTERSTATE RD - P.O. BOX 1068		232 INTERSTATE RD - P.O. BOX 1068	
ADDISON, IL 60101-		ADDISON IL, 60101-	
JPERVISOR SIGNATURE		SIGNATURE	· · · · · · · · · · · · · · · · · · ·

The permit issued on this application will authorize only signs here applied for. If other signs are to be erected they must be covered by additional permits

City of Chicago Rahm Emanuel, Mayor



Department of Buildings

Felicia Davis, Commissioner

	SIGN BUND REQUIRED?	is a second s
PAC CULLEGE Other 'Name. 'THE UNIVERSITY OF CHICAGO	COUNCIL ORDER REQUIRED X YE	S
LIC #: NOT REGUIRED	IS SPECIAL PERMISSION REQUIRED FROM CHIE	FEI FCIRICAL
Renewal Date:		
Projects Over: Private Property		
Y Public Way Grant Permit #: 1111282	IF YES, ATTACH LETTER OF REQUEST	
X Planned Development/Manufacturing PMD/PD#: 43 Zoning District: OTHER Other: PD43	TIME STAMP	
YPE OF SIGN: ADVERTISING X ILLUMINATE MOVEABLE		
X BUSINESS FLASHING		
OTAL STREET FRONTAGE OF LOT (IN FEET) 800		
DTAL AREA OF NEW SIGN (SQ.FT.) 106		
TAL AREA OF ALL SIGNS ON LOT (SQ.FT.) 150		
IGHT OF SIGN ABOVE GRADE (TO TOP) 7ft 10in		
STANCE OF CURB LINE OUTER EDGE (ft) 44	SIGN CLERK	APPROVED FOR PERMIT
TANCE OF STRUCTURE INNER EDGE (ft) 49		
TANCE FROM (fi):	REMARKS	
UBLIC PARK (OVER 10 ACRES)		
XPRESSWAY (IF LESS THAN 1,000 FT.)		
ESIDENCE DISTRICT (ADVERTISING SIGNS ONLY)		
PLACEMENT SIGN OR CHANGE OF FACE, WHAT DOES THE EXISTING SIGN		
, ,		
inal Payee:		
admark Hold: Status:		
NG (OFFICE USE ONLY)		

,

Expediter:		
Address:		License #:
Phone #:	Mobile #:	Email:
Website:		
• • • •	Section 3 - Sigr	and Structure Details
	(Please c	heck all that apply)
Sign Category:		
On-Premise (Busine	ss ID): 🛛 Dynamic 🖾×Static	
Business License #	of Tenant Business: <u>Not Required</u>	
Off-Premise (Advert	sing): 🗆 Dynamic 🗖 Static	<i>,</i>
Temporary: 🗖 Sp	ecial Event: 🗖	· · · ·
Sign will read (Please p	rovide a description, picture and s	shop drawing):
-	he University of Chicago	
Type of sign (Mark all th	at apply):	
🗆 Awnir	g 🗖 Canopy 🖾 Freestanding 🕻	🕽 Marquee 🛛 Projecting 🗂 Dynamic Image Display
- Wall	🗆 Painted 🔲 Cabinet/Frame 🔲 V	/inyl
🗖 High	Rise Building 🗆 Hotel/Hospitals	Other buildings:
What is t	he dimension of the wall on which t	the sign will be installed?
the sign or sign struc this a freestanding si 'hich direction does sig	gn? \boxtimes Yes \square No Location of sign copy face? $N(E) S(W)$ the sign, sign structure or attachme	ilding \mathbf{E} Outside the building !?: \Box Yes \mathbf{E} No If yes, which wall of building? N E S W gn on lot: $N(E)S$ W ents cover, obscure or obstruct an existing window in a residential un
es any portion of the	sign, sign structure, or attachmen	its extend on or over the public way? 😡 Yes 🛛 No
If yes, what is the pu	blic way use permit number?	1111282
in Panels: Back to bac	k within 30 degrees of parallel 🙀	Yes 🗆 No
mber of Faces:	2	
MIDCI 01 144000		uilding 🗅 Windows 🗅 Other:
	LI POLE LI ROOT LA GROUND LI BU	
in Support Structure:	the sign or sign structure extend 24	

Section 3 continues on next page

•

Ĉity of Chicago Ŝign Permit Application continued
Section 3 continued
Dimensions of Sign Structure (i.e. cabinet, frame, awning, canopy)
Length: <u>15</u> Feet <u>7</u> Inches Height: <u>6</u> Feet <u>10</u> Inches Depth: <u>2</u> Feet <u>0</u> Inches
Area: 106 Sq Ft. Weight: 500 lbs.
Shape of Sign:regular
Sign Height above Grade:
From Grade to Bottom of sign or sign structure, whichever is lowest:Ft.
From Grade to Top of sign or sign structure, whichever is highest:7
Is City Council Order required?* 🖾 Yes 🗆 No
*All signs in excess of 100 Square Feet in area OR in excess of 24 feet above grade require a City Council Order pursuant to Section 13-20-680 of the Municipal Code of Chicago
Dimension of Sign Elements pursuant to Section 17-12-0601 of the Chicago Zoning Ordinance:
Length: <u>15</u> Feet <u>7</u> Inches Height: <u>6</u> Feet <u>10</u> inches Area: <u>106</u> Sq Ft.
Electrical Contractor will install: Feeders: 🔂 Yes 🗆 No 🛛 Customer Leads: 🗔 Yes 🖾 No
Number of Lamps: <u>5</u> Total Wattage: <u>480</u> Type of Lamp: <u>LED</u>
Number of Ballast/Transformers:2 Input of Transformers:120
Type of Switch: toggle Location of Switch:outside sign
itatic: 🖾 Yes 🔲 No
lluminated: 🖾 Yes 🔲 No
If yes - External InternalX
Hynamic Image Display: Yes Xe No An affidavit of compliance is required for all dynamic image display signs pursuant to Section 13-20-675(d)(2) of the Municipal code of Chicago.) Max Nits Max Foot Candles Max Nits Max Foot Candles Message Time (Screen Hold): Self Dimming Capability: Yes
What is the total of the sign face area devoted to dynamic image display? Sq Ft.
Section 4 - Zoning Information
oning District or Planned Development #: PD43
; sign located in a special sign district? 🖸 Yes 🖾 No
If yes: 🗖 Michigan Avenue Corridor 🗇 Oak Street Corridor 🗇 State Street/Wabash Avenue Corridor
otal Street frontage of Zoning Lot:800 (Ft.)
Ital Area of new sign:(Sq Ft.) Gross Area of all proposed signs:106(Sq Ft.)
stal Area of all existing signs on Zoning Lot:44 (Sq Ft.)
Picture or rendering must be attached depicting sign placement with before and after view.
Section 4 continues on next page

		\sim		· ·	
~~~~~~~~~~~~~~~~~~~~~~~~~~~~~~~~~~~~~~	a = (c + m - m - m - m - m - m - m - m - m - m	(Eacher S			
( ICOV	ME FURNINGIN	SPAN	EXCLOSIVE FR		5~6~XXX6~66X16600=
	マンション・ニーロ ついしょうしつ	272020001			THE BANG DERING PERMIT
			່ງພາຍບ່າວບໍ່ບ	APPLICATION	

Section & continued

Section & continued	
Distance from outer edge of sign or struc	cure to curb ling: (Ft.)
Distance from inner edge of sign or sign	structure to curb line: (Ft.)
Distance from:	·
Public Park 10 acres or more:	(Ft.)
Public Park 2 acres or more:	(Ft.)
Expressway or Toll Road:	(ft.)
Løke Shore Drive:	(FL)
Michigan Avenue (Oak St. to Rooseve	elt Rd.): (Ft.)
Residential District:	(Ft.)
Residential building in a D district: _	(Ft.)
••••	s on same side of street? 🖸 Yes 🖾 No
	(Ft.)
	(ft.)
-	(FL)
	Seation 5- Sign Pormit History
Does the proposed sign, change, alter or	replace an existing sign?  Yes  No
If yes, were permits issued for the sign	n being replaced, changed or altered? 🗆 Yes 🛛 No
If yes, please list each permit number	r and date each permit was issued:
Permit Number:	Date issued:
Permit Number:	Date issued:
Permit Number:	Date issued:
Permit Number:	Date issued:
Does the proposed sign change a sta	ntic sign to a dynamic image display sign? 🖸 Yes 🛛 No
•••••••	ter the square footage or the height of the sign or sign structure? $\Box$ Yes $\Box$ No
Does the proposed sign change an o	n-premise sign to an off-premise/advertising sign? 🛛 Yes 🖾 No
We, the undersigned, under penalty of perju acknowledge that incorrect information is g	Home Frances and a permit.
Owner of Real Property:	1111 10 10 10 10 10 10 10 10 10 10 10 10
Lessee of Real Property:	Man Date 3-17-15
Expediter:	Date
Supervising Electrician:	Terrence J Doyle Date
Sign Erector;	
Picture or rendering mu	ust be attached depicting sign placement with before and after view.
	5

	For Office Use
ZONING	PUBLIC WAY
·	— -··- /
Sign Daviaw Fee	
Sign Review Fee: Zoning Review Fee: \$T	fotal Fee: \$

Amount Paid: \$______ Balance Due: \$_____

## PERMIT IS VALID FOR A PERIOD OF FIVE YEARS AFTER ISSUANCE. IT IS SOLELY THE RESPONSIBILITY OF THE OWNER OR LESSEE TO FILE FOR RENEWAL

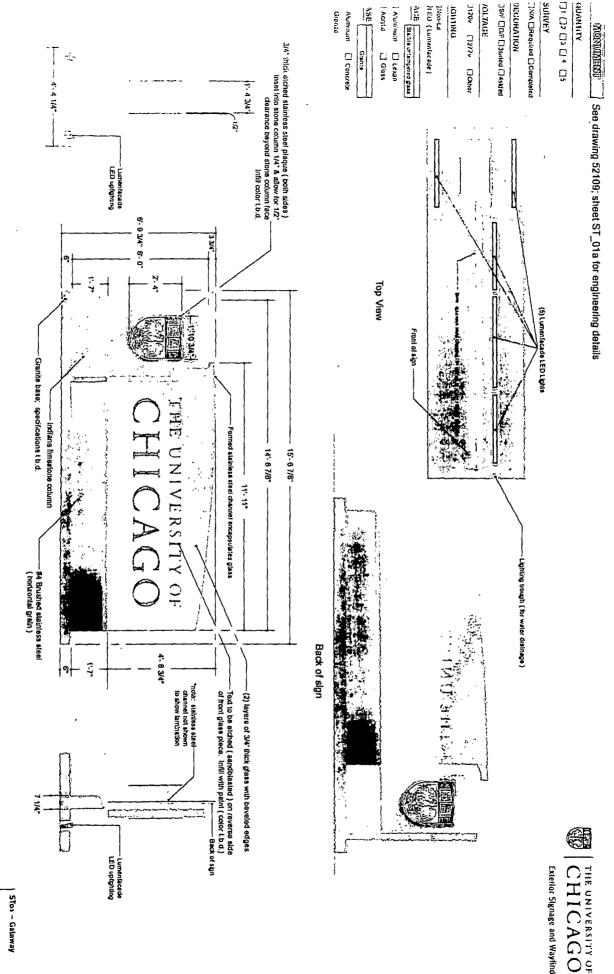
* Once zoning fee is paid, this application is valid for a period of up to six months from payment date.

Applies to sign permits applied for on or after April 2, 2014.

City of Chicago Mayor Rahm Emanuel



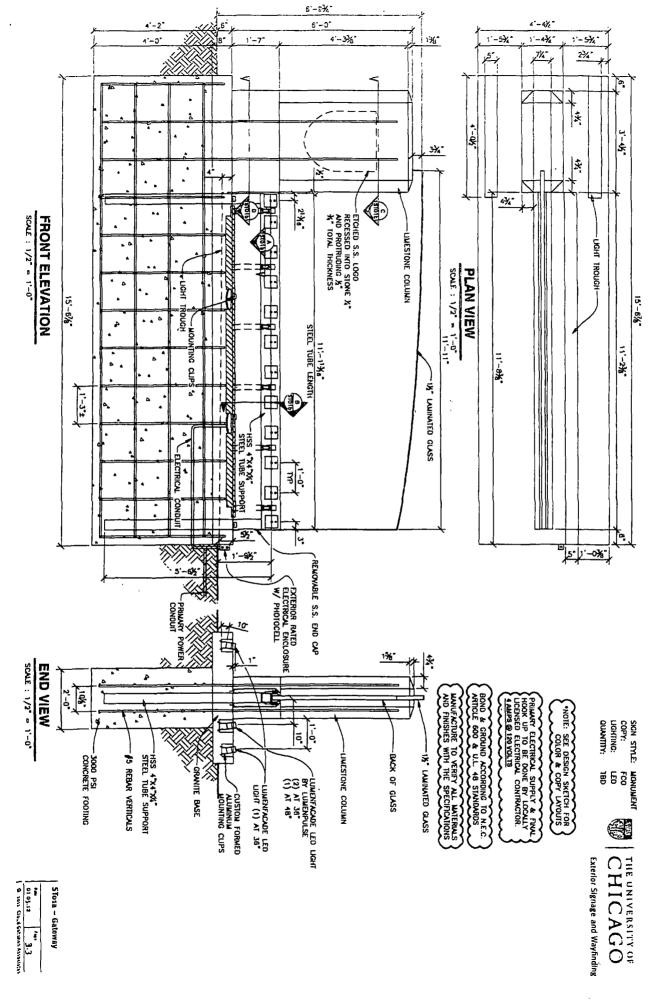
Department of Buildings Felicia Davis, Commissioner

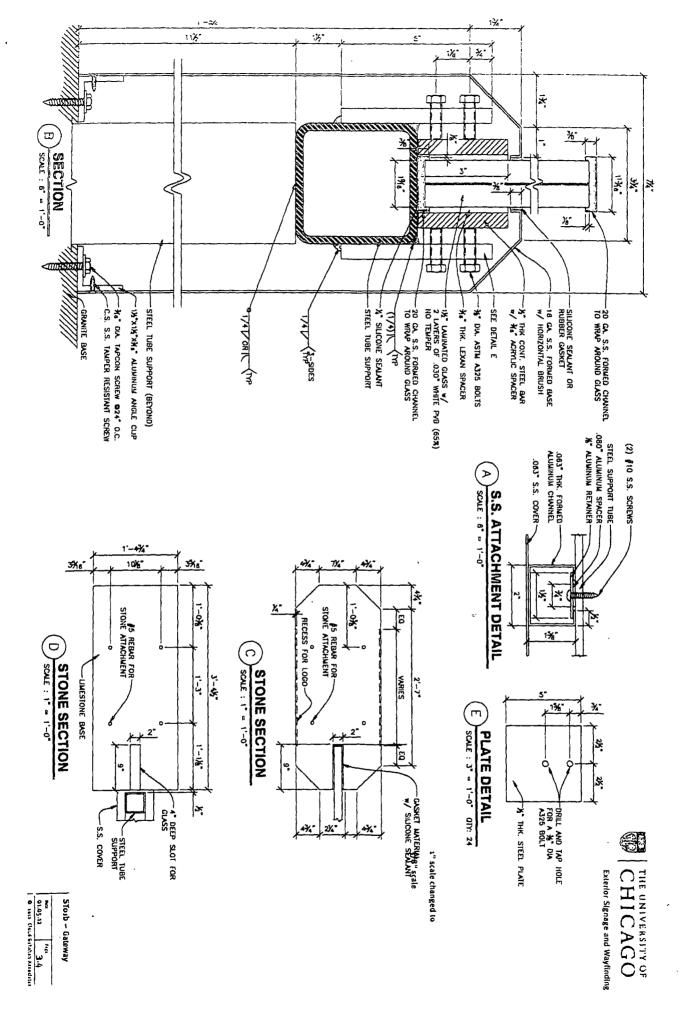


Exterior Signage and Wayfinding

01.05.12 Page 3.2

2





/

The University of Chicago CAMPUS MAP LOCATION Site B

