

City of Chicago



Office of the City Clerk

Document Tracking Sheet

Meeting Date: 11/19/2014

Sponsor(s): City Clerk (transmitted by)

Type: Ordinance

Zoning Reclassification Map No. 9-G at 3401-3409 N Southport Ave - App No. 18230 Title:

Committee(s) Assignment: Committee on Zoning, Landmarks and Building Standards

SUBSTITUTE ORDINANCE

BE IT ORDAINED BY THE CITY COUNCIL OF THE CITY OF CHICAGO:

SECTION 1. That the Chicago Zoning Ordinance be amended by changing all of the B3-2 Community Shopping District symbols and indications as shown on Map No. 9-G in the area bound by:

A line 92.14 feet north of and parallel to West Roscoe Avenue, running east for 60.70 feet; a line 60.70 feet east of and parallel to North Southport Avenue, running south for 16.28 feet; a line 75.86 feet north of parallel to West Roscoe Avenue, running east for 13.87 feet; a line 74.57 east of and parallel to North Southport Avenue, running northeast for 7.82 feet to a point 36.36 feet west of the north-south public alley east of Southport Avenue; a line 80.99 feet north of West Roscoe Avenue, running east for 36.39 feet; the north-south public alley east of and parallel to North Southport Avenue; West Roscoe Avenue; North Southport Avenue

SECTION 2: To those of a B3-3, Community Shopping District:

SECTION 3: Changing all of the B3-3 Community Shopping District symbols and indications as shown on Map No. 9-G in the area bounded by:

A line 92.14 feet north of and parallel to West Roscoe Avenue, running east for 60.70 feet; a line 60.70 feet east of and parallel to North Southport Avenue, running south for 16.28 feet; a line 75.86 feet north of parallel to West Roscoe Avenue, running east for 13.87 feet; a line 74.57 east of and parallel to North Southport Avenue, running northeast for 7.82 feet to a point 36.36 feet west of the north-south public alley east of Southport Avenue; a line 80.99 feet north of West Roscoe Avenue, running east for 36.39 feet; the north-south public alley east of and parallel to North Southport Avenue; West Roscoe Avenue; North Southport Avenue

SECTION 4: To those of a Residential-Business Planned Development, and a corresponding use district is hereby established in the area above described.

This ordinance shall be in force and effect from and after its passage and due publication.

Commonly known as: 3401-3409 North Southport Avenue, Chicago, Illinois

RESIDENTIAL BUSINESS PLANNED DEVELOPMENT NO._____BULK REGULATIONS AND DATA TABLE

Gross Site Area: 21,342 sq. ft.

Area in Public Right of Way: 11,053 sq. ft.

Net Site Area: 10,289 sq. ft.

Maximum F.A.R.: 3.5

Maximum No. of Dwelling Units: 30

Minimum No. of Parking Spaces: 7

Minimum No. of Bicycle Parking: 30

Minimum No. of Loading Berths: 0

Maximum Building Height: 50'-0"

Minimum Building Setbacks: Per approved plans

Applicant: 3401-3409 N. Southport LLC Address: 3401-3409 N. Southport Avenue

Introduced: November 19, 2014 Plan Commission: July 16, 2015

6065688.3

RESIDENTIAL BUSINESS PLANNED DEVELOPMENT NO. PLANNED DEVELOPMENT STATEMENTS

- 1. The area delineated herein as Residential Business Planned Development Number _____, ("Planned Development") consists of approximately 10,289 square feet of property which is depicted on the attached Planned Development Boundary and Property Line Map ("Property") and is owned or controlled by the Applicant, 3401-3409 N. Southport LLC.
- 2. The requirements, obligations and conditions contained within this Planned Development shall be binding upon the Applicant, its successors and assigns and, if different than the Applicant, the legal title holders and any ground lessors. All rights granted hereunder to the Applicant shall inure to the benefit of the Applicant's successors and assigns and, if different than the Applicant, the legal title holder and any ground lessors. Furthermore, pursuant to the requirements of Section 17-8-0400 of the Chicago Zoning Ordinance, the Property, at the time of application for amendments, modifications or changes (administrative, legislative or otherwise) to this Planned Development are made, shall be under single ownership or designated control. Single designated control is defined in Section 17-8-0400 of the Zoning Ordinance.
- 3. All applicable official reviews, approvals or permits are required to be obtained by the Applicant or its successors, assignees or grantees. Any dedication or vacation of streets or alleys or grants of easements or any adjustment of the right-of-way shall require a separate submittal to the Department of Transportation on behalf of the Applicant or its successors, assigns or grantees.

Any requests for grants of privilege, or any items encroaching on the public way, shall be in compliance with the Plans.

Ingress or egress shall be pursuant to the Plans and may be subject to the review and approval of the Departments of Planning and Development and Transportation. Closure of all or any public street or alley during demolition or construction shall be subject to the review and approval of the Department of Transportation.

All work proposed in the public way must be designed and constructed in accordance with the Department of Transportation Construction Standards for Work in the Public Way and in compliance with the Municipal Code of the City of Chicago. Prior to the issuance of any Part II approval, the submitted plans must be approved by the Department of Transportation.

4. This Plan of Development consists of 16 Statements; a Bulk Regulations Table; an Existing Zoning Map; a Planned Development Boundary and Property Line Map; Site Plan/Landscape Plan; Green Roof Plan; and Building Elevations (North, South, East and West) prepared by SPACE Architects & Planners and dated July 16, 2015, submitted herein. Full-sized copies of the Site Plan, Landscape Plan and Building Elevations are on file with the Department of Planning and Development. In any instance where a provision of this Planned Development

Applicant. 3401-3409 N Southport LLC Address. 3401-3409 North Southport Avenue

Introduced. November 19, 2014 Plan Commission: July 16, 2015 conflicts with the Chicago Building Code, the Building Code shall control. This Planned Development conforms to the intent and purpose of the Zoning Ordinance, and all requirements thereto, and satisfies the established criteria for approval as a Planned Development. In case of a conflict between the terms of this Planned Development Ordinance and the Zoning Ordinance, this Planned Development Ordinance shall control.

- 5. The following uses are permitted in the area delineated herein as a Residential Business Planned Development: multi-family residential, eating and drinking establishments, financial services (excluding payday/title secured loan store and pawn shop), food and beverage retail sales, general retail sales, medical service, personal service, dry cleaning service, office, accessory parking and accessory uses.
- 6. On-Premise signs and temporary signs, such as construction and marketing signs, shall be permitted within the Planned Development, subject to the review and approval of the Department of Planning and Development. Off-Premise signs are prohibited within the boundary of the Planned Development.
- 7. For purposes of height measurement, the definitions in the Zoning Ordinance shall apply. The height of any building shall also be subject to height limitations, if any, established by the Federal Aviation Administration.
- 8. The maximum permitted Floor Area Ratio ("FAR") for the site shall be in accordance with the attached Bulk Regulations Table. For the purposes of FAR calculations and measurements, the definitions in the Zoning Ordinance shall apply: The permitted FAR identified in the Bulk Regulations Table has been determined using a Net Site Area of 10,289 square feet.
- 9. Upon review and determination, "Part II Review", pursuant to Section 17-13-0610 of the Zoning Ordinance, a Part II Review Fee shall be assessed by the Department of Planning and Development. The fee, as determined by staff at the time, is final and binding on the Applicant and must be paid to the Department of Revenue prior to the issuance of any Part II approval.
- 10. The Site and Landscape Plans shall be in substantial conformance with the Landscape Ordinance and any other corresponding regulations and guidelines. Final landscape plan review and approval will be by the Department of Planning and Development. Any interim reviews associated with site plan review or Part II reviews, are conditional until final Part II approval.
- 11. The Applicant shall comply with Rules and Regulations for the Maintenance of Stockpiles promulgated by the Commissioners of the Departments of Streets and Sanitation, Fleet and Facility Management and Buildings, under Section 13-32-125 of the Municipal Code, or any other provision of that Code.

Applicant Address. Introduced.

3401-3409 N Southport LLC 3401-3409 North Southport Avenue

Introduced. November 19, 2014 Plan Commission. July 16, 2015

- 12. The Applicant acknowledges and agrees that the rezoning of the Property from B3-2 to B3-3 for construction of this Planned Development triggers the requirements of Section 2-45-110 of the Municipal Code (the "Affordable Housing Ordinance"). Any developer of a "residential housing project" within the meaning of the Affordable Housing Ordinance ("Residential Project") must: (i) develop affordable housing units as part of the Residential Project; (ii) pay a fee in lieu of the development of affordable housing units; or (iii) any combination of (i) and (ii). In accordance with these requirements and the Affordable Housing Profile Form attached hereto as Exhibit A, the Applicant has agreed to provide three (3) affordable housing units (for rental units, 10% of total if leased at prices affordable at 60% AMI in the Residential Project for households earning up to 60% of the Chicago Primary Metropolitan Statistical Area median income (the "Affordable Units"), or make a cash payment to the Affordable Housing Opportunity Fund in the amount of \$100,000 per unit ("Cash Payment"). At the time of each Part II review for the Residential Project, Applicant may update and resubmit the Affordable Housing Profile Form to the Department If the Applicant of Planning and Development ("DPD") for review and approval. subsequently reduces the number of dwelling units in the Residential Project, DPD may adjust the requirements of this Statement 12 (i.e., number of Affordable Units and/or amount of Cash Payment) accordingly without amending the Planned Development. Prior to the issuance of any building permits for the Residential Project, including, without limitation, excavation or foundation permits, the Applicant must either make the required Cash Payment, or execute an Affordable Housing Agreement in accordance with Section 2-45-110(i)(2). The terms of the Affordable Housing Agreement and any amendments thereto are incorporated herein by this reference. The Applicant acknowledges and agrees that the Affordable Housing Agreement will be recorded against the Residential Project and will constitute a lien against each Affordable Unit. The City shall execute partial releases of the Affordable Housing Agreement prior to or at the time of the sale of each Affordable Unit to an income-eligible buyer at an affordable price, subject to the simultaneous execution and recording of a mortgage, restrictive covenant or similar instrument against such Affordable Unit. The Commissioner of Planning and Development may enforce remedies for breach of the Affordable Housing Agreement, and enter into settlement agreements with respect to any such breach, subject to the approval of the Corporation Counsel, without amending the Planned Development.
- 13. The terms and conditions of development under this Planned Development ordinance may be modified administratively, pursuant to section 17-13-0611-A of the Zoning Ordinance by the Zoning Administrator upon the application for such a modification by the Applicant, its successors and assigns and, if different than the Applicant, the legal title holders and any ground lessors.
- 14. The Applicant acknowledges that it is in the public interest to design, construct and maintain the project in a manner which promotes, enables and maximizes universal access throughout the Property. Plans for all buildings and improvements on the Property shall be reviewed and approved by the Mayor's Office for People with Disabilities to ensure compliance with all applicable laws and regulations related to access for persons with disabilities and to promote the highest standard of accessibility.

Applicant:
Address

3401-3409 N Southport LLC 3401-3409 North Southport Avenue

Introduced November 19, 2014 Plan Commission: July 16, 2015

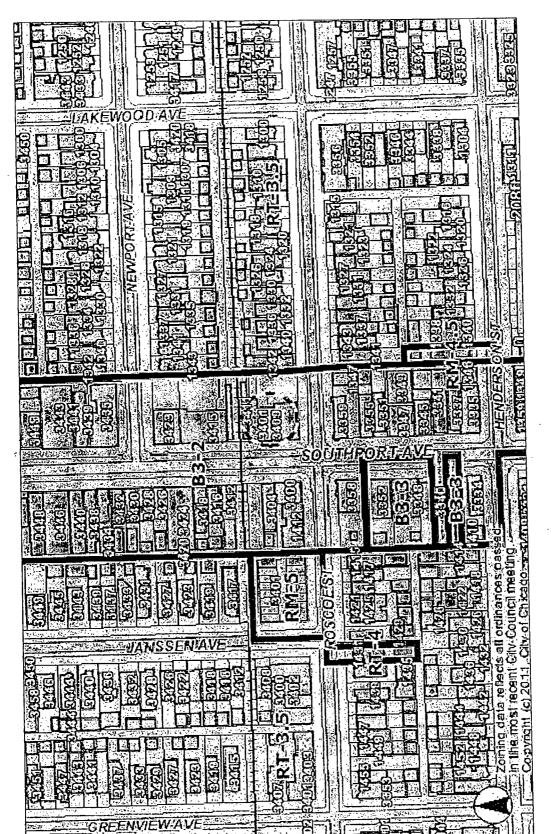
FINAL FOR PUBLICATION

- 15. The Applicant acknowledges that it is in the public interest to design, construct, renovate and maintain all buildings in a manner that provides healthier indoor environments, reduces operating costs, conserves energy and maximizes the preservation of natural resources. At the time of a hearing before the Chicago Plan Commission, all developments must be in substantial compliance with the current City of Chicago Sustainable Development Policy set forth by the Department of Planning and Development. The Applicant will achieve Energy Star certification for the Project and will have a 4,643 square foot green roof (51% of 9,098 sq. ft. net roof area).
- 16. This Planned Development shall be governed by Section 17-13-0612 of the Zoning Ordinance. Should this Planned Development ordinance lapse, the Commissioner of the Department of Planning and Development shall initiate a Zoning Map Amendment to rezone the Property to B3-2.

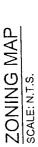
Applicant Address: Introduced. Plan Commission. 3401-3409 N Southport LLC 3401-3409 North Southport Avenue November 19, 2014 July 16, 2015

FINAL FOR PUBLICATION

SPACE 07/16/15



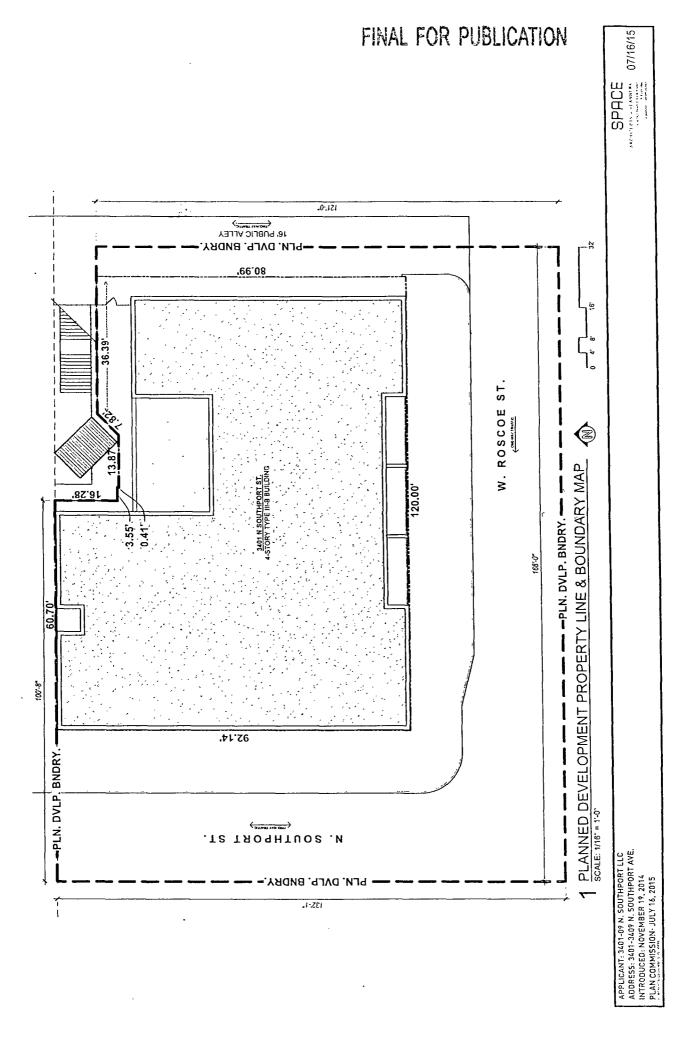


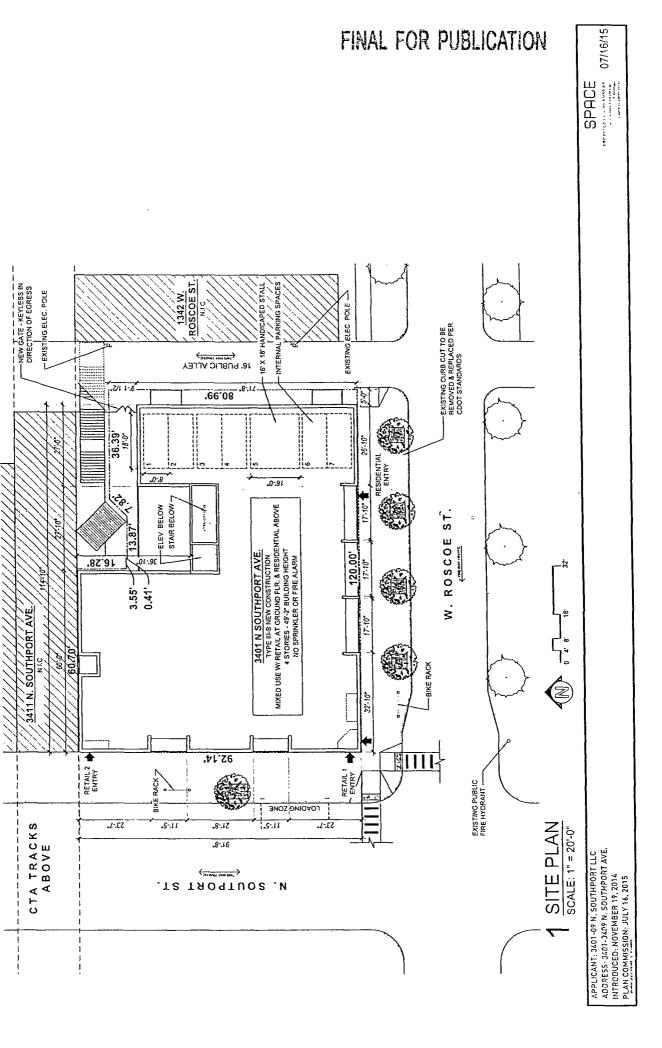


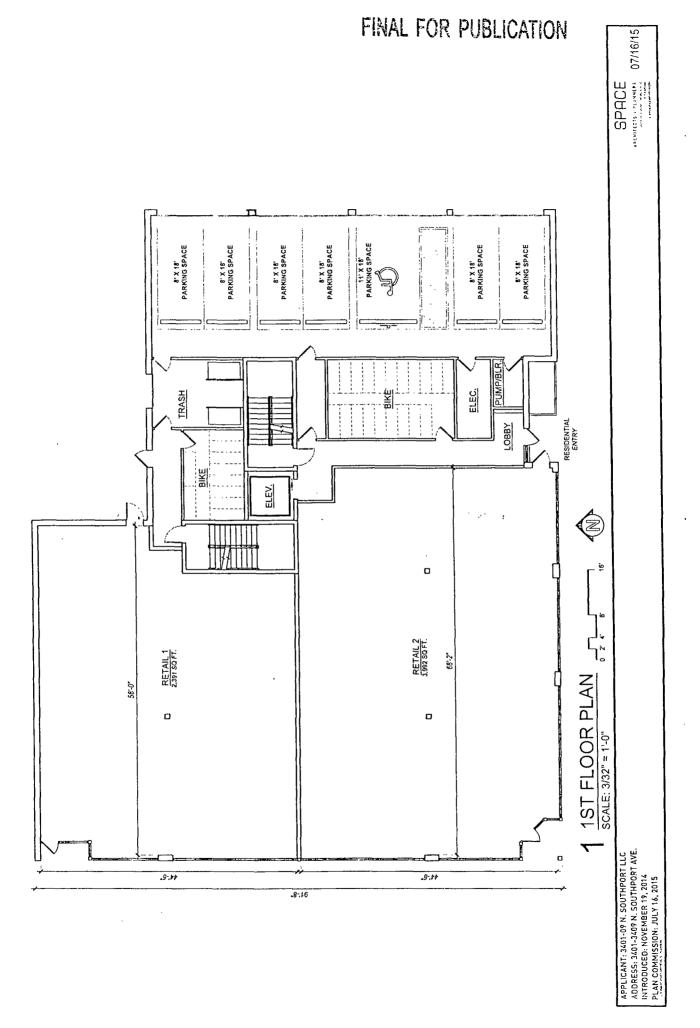
7

SCALE: N.T.S.

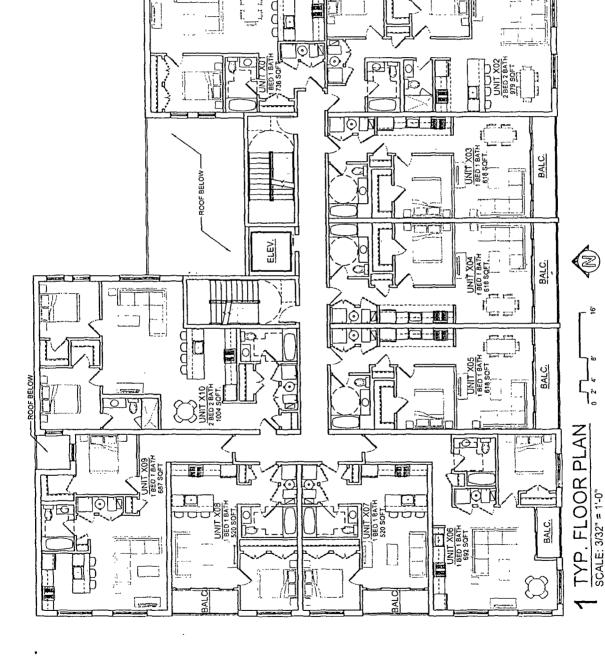
APPLICANT: 3401-09 N. SOUTHPORT LLC ADDRESS: 3401-3409 N. SOUTHPORT AVE. INTRODUCED: NOVEMBER 19, 2014 PLAN COMMISSION: JULY 16, 2015







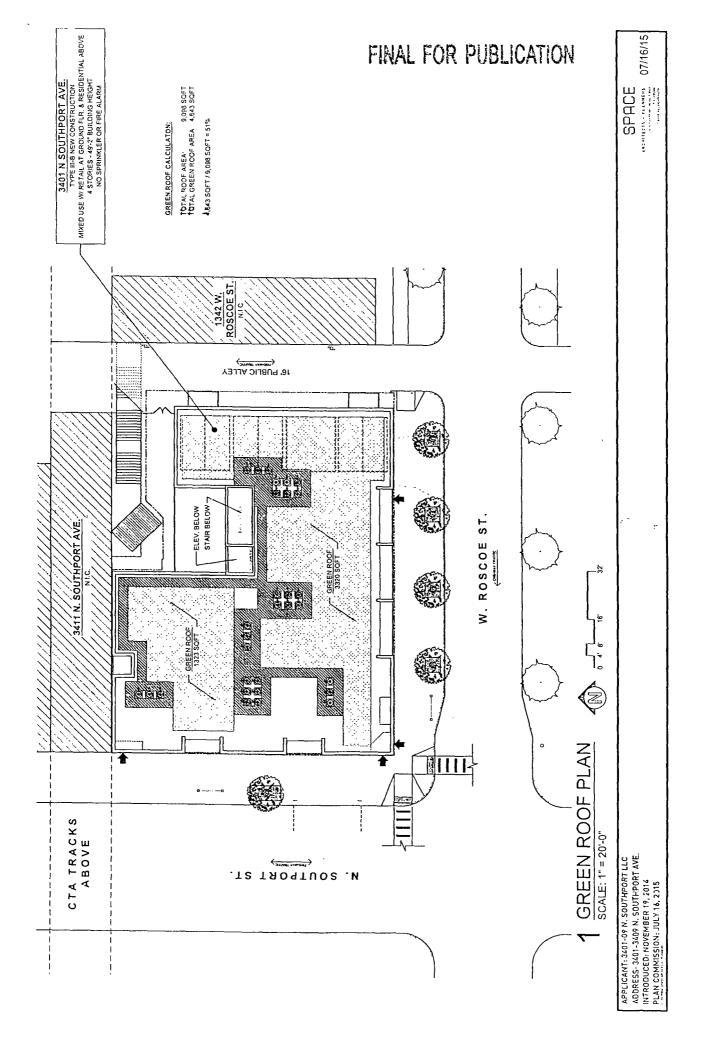
BALC.



BALC.

Auril Arms

APPLICANT: 3401-09 N. SOUTHPORT LLC
ADDRESS: 3401-3409 N. SOUTHPORT AVE.
INTRODUCED: NOVEMBER 19, 2014
PLAN COMMISSION: JULY 16, 2015



FINAL FOR PUBLICATION 07/16/15 SPACE 4TH FLOOR 371.4" 3RD FLOOR -2ND FLOOR -ALUM DOORS / WINDOWS METAL GUARDRAIL ---ALUM PANEL SCALE: 3/32" = 1:0" APPLICANT: 3401-09 N. SOUTHPORT LLC
ADDRESS-3401-3409 N. SOUTHPORT AVE.
INTRODUCED NOVEMBER 19, 2014
PLANCOMMISSION: JULY 16, 2015 ALUM CLAD COLUMN — ALUM FRAMED BUTT. GLAZING STOREFRONT RED BRICK FACADE -LIMESTONE COPING ALUM ENTRY DOOR DECORATIVE LIMESTONE DETAIL LIMESTONE BASE ALUM DOORS

FINAL FOR PUBLICATION

ясе | 07/16/15

BOB4S

WEST ELEVATION SCALE: 3/32" = 1'-0"

APPLICANT 3401-09 N. SOUTHPORT LLC.
ADDRESS 3401-3409 N. SOUTHPORT AVE.
INTRODUCED, NOVEMBER 19, 2014
PLAN COMMISSION: JULY 16, 2015

3RD FLOOR 555'-8" ALUM DOORS / WINDOWS METAL GUARDRAIL ALUM PANEL -DECORATIVE LIMESTONE HEADER ALUM FRAMED BUTT-GLAZING STOREFRONT RED BRICK FACADE ALUM ENTRY DOOR --LIMESTONE COPING DECORATIVE LIMESTONE DETAIL LIMESTONE BASE -ALUM WINDOWS -LIMESTONE SILL

FINAL FOR PUBLICATION 07/16/15 SPACE 3RD FLOOR 55' - 8" NORTH ELEVATION SCALE: 3/32" = 1:0" ALUMINUM WINDOWS -LIMESTONE COPING ~ LIMESTONE SILL APPLICANT: 3401-09 N. SOUTHPORT LLC ADDRESS: 3401-3469 N. SOUTHPORT AVE. INTRODUCED-NOVEMBER 19, 2014 PLAN COMMISSION. JULY 16, 2015 LIMESTONE COPING RED BRICK FACADE METAL GUARDRAIL STEEL BALCONY

FINAL FOR PUBLICATION

SPACE | 07/16/15

FAST ELEVATION SCALE: 3/32" = 1'-0"

<u>RATERING TERANG TERANG</u>

ALUM GARAGE DOOR

LIMESTONE BASE

ALUM WNDOWS ----

LIMESTONE COPING -

METAL GUARDRAIL

STEEL BALCONY

APPLICANT: 3401-09 N SOUTHPORT LLC ADDRESS. 3401-3409 N. SOUTHPORT AVE. INTRODUCED: NOVEMBER 19, 2014 PLAN COMMISSION: JULY 16, 2015

Affordable Housing Profile Form (Rental) Submit this form to the Department of Planning & Development for each project that triggers an affordability requirement (including CPAN, ARO, and the Density Bonus). This completed form should be returned (via e-mail, fax, postal service or interoffice mail), to: Kara Breems, Department of Planning & Development, 121 N. LaSalle Street, Chicago, IL 60602, E-mail: kara breems@citvofchicago.org Telephone: (312) 744-6746. For information on these programs/requirements, visit www.cityofchicago.org/dpd Date: 7/2/15 **SECTION 1: DEVELOPMENT INFORMATION** Development Name: 3401 N. Southport Development Address: 3401-09 N. Southport Ward: 44 If you are working with a Planner at the City, what is his/her name? Noah Szafraniec Type of City involvement: Land write-down (check all that apply) Financial Assistance (If receiving TIF assistance, will TIF funds be used for housing construction? _____*) Zoning increase, PD, or City Land purchase *if yes, please provide copy of the TIF Eligible Expenses **SECTION 2: DEVELOPER INFORMATION** Developer Name: 3401-09 S. Southport LLC Developer Contact (Project Coordinator): Frank Campise Developer Address: 1800 W. Berenice, Suite 200, Chicago, IL 60613 Email address: fcampise@jabreal-estate.com May we use email to contact you? Nο Telephone Number: 773-472-9600 **SECTION 3: DEVELOPMENT INFORMATION** a) Affordable units required For ARO projects: (always round up) 30x total affordable units required Total units *20% if TIF assistance is provided For Density Bonus projects: X 25% =Bonus Square Footage* Affordable sq. footage required *Note that the maximum allowed bonus is 20% of base FAR in dash-5; 25% in dash-7 or -10; and 30% of base FAR in dash-12 or -16 (www.cityofchicago.org/zoning for zoning info). b) building details In addition to water, which of the following utilities will be included in the rent (circle applicable):

In addition to water, which of the following utilities will be included in the rent (circle applicable):

Cooking gas electric gas heat electric heat other (describe on back)

Is parking included in the rent for the: affordable units? yes no market-rate units? yes no lf parking is not included, what is the monthly cost per space?

Estimated date for the commencement of marketing: Estimated date for completion of construction of the affordable units:

For each unit configuration, fill out a separate row, as applicable (see example). Proposed Number Proposed Level of Expected Total Square Unit Mix OK Unit Number of Market Affordable Affordability to proceed? Bedroo Footage/Unit Type* of Units Rent Rent* (60% or ms/Unit less of AMI) 7.60% 1.bed/1: 33'800%; \$1000 759 Example Affordable Units N/A Market N/A Rate N/A N/A Units N/A N/A *Rent amounts updated annually in the *City of Chicago's Maximum Affordable Monthly Rent Chart* **SECTION 4: PAYMENT IN LIEU OF UNITS** When do you expect to make the payment -in-lieu? (typically corresponds with issuance of building permits) For ARO projects, use the following formula to calculate payment owed: X \$100,000 = \$300,00030 X 10% =Number of total units (round up to nearest Amount owed in development whole number) For Density Bonus projects, use the following formula to calculate payment owed: x 80% x \$ median price per base FAR foot Amount owed Bonus Floor Area (sq ft) (from table below) Median Land Price Submarket (Table for use with the Density Bonus fees-in-lieu calculations) per Base FAR Foot Loop: Chicago River on north/west; Congress on south; Lake Shore Dr on east \$31 North: Division on north; Chicago River on south/west; Lake Shore Dr. on east \$43 South: Congress on north; Stevenson on south; Chicago River on west; Lake \$22 Shore Dr. on east West: Lake on north; Congress on south; Chicago River on east; Racine on west \$29 Authorization to Proceed (to be completed by Department of DPD) $\frac{7-8-15}{\text{Date}}$ Kara Breems Department of Planning & Development 3401 N Su thout Lice Developer/Project Coordinator



#18230 FINAC

DEPARTMENT OF PLANNING AND DEVELOPMENT CITY OF CHICAGO

MEMORANDUM

TO:

Alderman Daniel S. Solis

Chairman, City Council Committee on Zoning

FROM:

Andrew J. Mooney

Secretary

Chicago Plan Commission

DATE:

July 17, 2015

RE: Proposed Residential Business Planned Development for property generally

located at 3401 North Southport Avenue.

On July 16, 2015, the Chicago Plan Commission recommended approval of the proposed planned development submitted by 3401-09 North Southport L.L.C. A copy of the proposed planned development is attached. I would very much appreciate your assistance in having this introduced at the next possible City Council Committee on Zoning hearing.

Also enclosed is a copy of the staff report to the Plan Commission which includes the Department of Planning and Development, bureau of Planning and Zoning recommendation and a copy of the Resolution. If you have any questions in this regard, please do not hesitate to contact me at 744-5777.

cc: Steve Valenziano

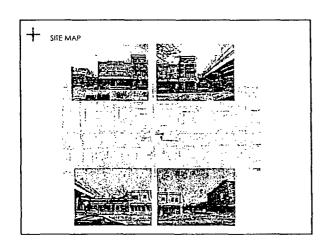
PD Master File (Original PD, copy of memo)

Chicago Plan Commission

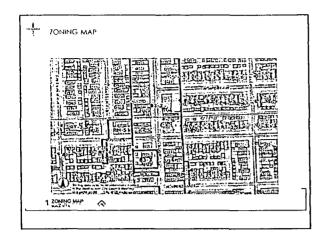


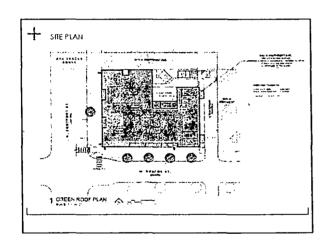
Proposed Planned Development 3401 N. Southport Avenue July 16, 2015

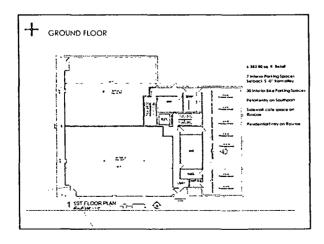
+ 3401 SOUTHPORT 3401 N Southport Ave. Chicago, IL 60657

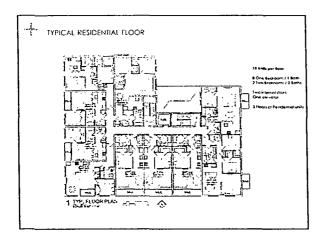


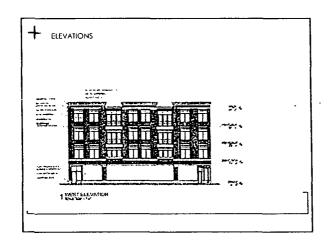
1	
1	

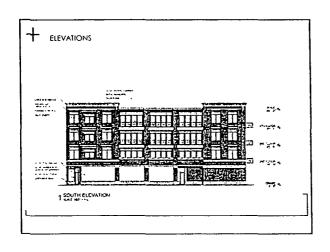


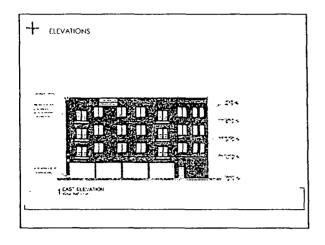


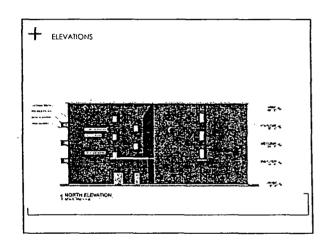
















	
· · · · · · · · · · · · · · · · · · ·	

i			
ZONING	ANALYSIS		
		PROFESSIO	
	27 No. 20 20 11 11 11 11 11 11 11 11 11 11 11 11 11	TOT, 11	
	573.514	FIRE TEXA PLACE	
	I Teales	.5" H.V.	
	51.2511+1		
	25000-	1 1	
	20°e .32412	Satur .	
		:	
	1.001.111.70		
	144/4.93,4241,64064	احسانا بنانا	
	# <u>{}\$40,000,000</u> #\#10,000,000		
	F/8 1/# (74, 41)#.	- 2.2	
	455,64,4, 274,64,65,45,4 253,643, 274,64,45,45,7		
		No. P.	
	# \$1/4 <u>25 5.14(5.25.4.7</u>)	- 12	
	CALLEGE AND		
	terratives	534410 00%	
	PARTING CYCLETE	142 A 22 C C C C C C C C C C C C C C C C C	
	N.ACT GATH SEVER, 4, 20035	122	

	SACH TRACE ARE IN FARM NO	14.1	
	""" a, \$, 42 th 5 a 1 % 4 5 a 7 a 1	20 Japan 10 J	
	FITAL STA	*#:a.	
	egrat Spire	K -7	
	TO 1 . 1 . 1 . 1 . 1 . 1 . 1 . 1 . 1 . 1	4.25	
	USE THE COLUMN TOPIC	1241 (61) (632 (22)	
	\$\$13*0@W		
	2917/00/		

PROPINTY ADDRESS		2200		asc# to	3501 tr 41931 tr			i
	SOUTH P	10474	1851 N	and men's	19106	ENEN A		ICIAL I
Du Tauden; -From				. . 1 116. /	1000		- []	141
Se harter of only	- 1		-				3	
= len:	- :			- 1				
PARTON PROPERTY FOR STORY	1 3	·	-		7			
apromate went							- 3	
WINE YETOT	1	-				- 3	ı.	
COLUMN OF RESIDENCE OF POSTS	5.74	EA.	3*	5+.	33%	244	2.0	1370
et enga of Units Joing for ling		1.80	34		1	2 (44)	- 6 3	
AKEVIEW STATISTICS								



REPORT to the CHICAGO PLAN COMMISSION from the DEPARTMENT OF PLANNING AND DEVELOPMENT

JULY 16, 2015

FOR APPROVAL:

PROPOSED PLANNED

DEVELOPMENT (APPLICATION NO. 18230)

APPLICANT:

3401-09 N. SOUTHPORT, LLC

LOCATION:

3401 NORTH SOUTHPORT AVENUE

Pursuant to the provisions of the Chicago Zoning Ordinance, Title 17 of the Municipal Code of Chicago, the Department of Planning and Development hereby submits this report and recommendation on a proposed Planned Development for your review and recommendation to the Chicago City Council. The application was introduced to the Chicago City Council on November 19, 2014. Notice of this public hearing was published in the <u>Chicago Sun-Times</u> on July 1, 2015. The Applicant was separately notified of this public hearing.

The property is identified as <u>3401 N. Southport Avenue</u> and is generally located at the northeast corner of North Southport Avenue and West Roscoe Street. The applicant, 3401-09 N. Southport LLC, proposes to construct a four-story, 30 dwelling unit building with retail and/or restaurant use at the ground floor. Additionally the proposal would provide eight (7) parking stalls on site.

This application has been submitted as a mandatory planned development because the applicants seek to increase the maximum permitted Floor Area Ratio (FAR) from 3.0 to 3.5 pursuant to the allowance in the Zoning Code for increased FAR in transit-served locations (Section 17-3-0403-B). The Zoning Code allows developments located in B or C-3 zoning districts which are both located within 600 feet of a transit station and reduce parking by 50% of the otherwise required amount to increase maximum FAR from 3.0 to 3.5, increase the maximum number of residential units by a third, and increase the maximum height of the building by five feet if reviewed and approved as a planned development.

SITE AND AREA DESCRIPTION

The subject property is located at the northeast corner of North Southport Avenue and West Roscoe Street and is located adjacent to business, commercial, and residential uses. East of the subject site are parcels of land zoned RT3-5, Residential Two-Flat, Townhouse, and Multi-Unit District. North of

the site are parcels of land zoned B3-2, Community Shopping District. West of the site are parcels of land zoned B3-2, Community Shopping District and B3-3, Community Shopping District. South of the site are parcels of land zoned B3-2, Community Shopping District and B3-3, Community Shopping District. The site is not in the Lake Michigan and Chicago Lakefront Protection District. The site is not located within a designated Tax Increment Financing (TIF) District. The site is not located within the boundaries of a Chicago Landmark District and it does not contain any designated local or national landmark structures or sites.

The subject site is immediately adjacent to the Southport station on the CTA Brown Line. Additionally the Paulina station on the CTA Brown Line is about one-half mile from the subject site. CTA has bus routes #9 (Ashland); #77 (Belmont); and #152 (Addison) all running on a route within a half-mile of the site.

PROJECT BACKGROUND AND DESCRIPTION

The subject site consists of approximately 10,289 square feet and is currently improved with a building that has two retail storefronts and two dwelling units above. The existing building would be demolished to make way for the construction of a four-story building with 30 dwelling units and retail or restaurant uses at the ground floor; additionally the proposal would provide eight (7) parking stalls at the rear of the building.

DESIGN

The proposed project will be primarily finished with a brick veneer accented with decorative limestone details and aluminum doors and windows, at the ground floor level the retail areas will be primarily finished with a storefront glazing system. The proposed color palette includes red brick, natural limestone and silver and black aluminum accent pieces.

LANDSCAPING AND SUSTAINABILITY

The proposed planned development will be compliant with the requirements of the Chicago Landscape Ordinance specifically in terms of parkway trees.

The subject site will be designed to be in compliance with the current City of Chicago Sustainable Development policy and will provide a vegetated roof equivalent to a minimum of 50% of the net roof area this equates to 4,549 square feet of area. Additionally, the proposal will obtain building certification.

ACCESS / CIRCULATION

The seven (7) parking stalls provided are all accessible via the public alley running north and south along the east boundary of the property. The developer will propose a loading zone along West Roscoe Street this will allow residential units to be able to move in and out of the units on the floors above grade. The subject site also has 30 bicycle parking/storage spaces available to the tenants. All parking provided will meet the layout and design requirements as stated under 17-11-1000 of the Chicago Zoning Ordinance.

BULK / USE / DENSITY

The proposed project will be a 30 dwelling unit residential building with retail or restaurant use on the ground floor. The current maximum allowable Floor Area Ratio (FAR) for the proposed underlying zoning district (B3-3) is 3.0 however the Chicago Zoning Ordinance allows a property in a dash three zoning designation that is located within 600 feet of a rail station and reduces the required parking by 50% to take an increase from 3.0 to 3.5; the proposed planned development will be limited to this maximum of 3.5 FAR. The proposed project will have a maximum building height of 50'-0". The minimum lot area per unit (MLA) proposed for the site will be 346 square feet, more than the minimum of 300 per unit required per the Zoning Code. The proposed planned development will maintain setbacks that are in compliance with the requirements of the B3-3 zoning designation. All remaining bulk, use and density items will be in substantial compliance with the stipulations of Section 17-3-0400 for B3-3 zoning districts.

RECOMMENDATION

The Department of Planning and Development has reviewed the project materials submitted by the Applicant and compared this proposal to the requirements of the Chicago Zoning Ordinance and existing development in the community. The area around this project is composed of a mixture of various uses including commercial, retail, and residential uses and is accessible from public transit. Based on that analysis, DPD has concluded that this proposal is appropriate for this site and supports this development for the following reasons:

- 1. Promotes economically beneficial development patterns that are compatible with the character of existing neighborhood (per 17-8-0103), as evidenced by the design of the project, and the fact that the proposed uses are in context with the character of the adjacent properties and also meet the needs of the immediate community;
- 2. Promotes transit, pedestrian and bicycle use, ensures accessibility for persons with disabilities and minimizes conflicts with existing traffic patterns in the vicinity (per 17-8-0904-1-2, 3 & 4), as evidenced by the site's close proximity to public transit in the form of various CTA bus lines and the Southport brown line stop which is immediately adjacent to the proposed development; the accessibility accommodations made on-site for the building users; pedestrian and bicycle ingress and egress options provided to the building users in the form of 30 bicycle parking stalls and provides vehicle parking at the rear of the building as suggested in 17-8-0904-C-2 of the Chicago Zoning Ordinance, and lastly, ensuring that the design of the site works within the confines of the current existing traffic patterns at the site and creates little or no adverse impact to those patterns;
- 3. Building Orientation and Massing (per 17-8-0906-B), as evidenced by the project design which brings the edge of the building up to the street frontage and provides large transparent storefront windows to create and active building wall;

4. All sides and areas of the buildings that are visible to the public should be treated with materials, finishes, and architectural details that are of high-quality and appropriate for use on primary public-right-of-wayfacing façade (per 17-8-0907-A-4), as evidenced through the information contained within this report, the proposed material is to be brick veneer accented with decorative limestone details, lintels and copings as well as aluminum window systems as shown on the elevations in the exhibits for this planned development, and the corresponding proposal renderings;

The project meets the purpose and criteria set forth in the Chicago Zoning Ordinance and its adoption would not have any adverse impact on the public's health, safety or welfare:

- 1. Per 17-13-0308-C, the proposed development is compatible with surrounding developments in terms of land use, as well as, the density and scale of the physical structure.
- 2. Per 17-13-0308-D, the proposed underlying zoning for this planned development is B3-3 and is similar to other business and commercial zoning districts, both adjacent to this site and in the immediate area.
- 3. Per 17-13-0308-E, the public infrastructure facilities and City services will be adequate to serve the proposed development at the time of occupancy and the project will comply with the requirements for access in case of fire and other emergencies. The proposed project has been reviewed by the Mayor's Office for People with Disabilities and the Department of Transportation and all requested changes have been made. Copies of this application have been circulated to other City departments and agencies and no comments have been received which have not been addressed in the application.

Based on the foregoing, it is the recommendation of the Department of Planning and Development that this application for the establishment of a Planned Development be approved and that the recommendation to the City Council Committee on Zoning Landmarks and Building Standards be "Passage Recommended."

Bureau of Planning and Zoning Department of Planning and Development



DEPARTMENT OF PLANNING AND DEVELOPMENT CITY OF CHICAGO

3401 NORTH SOUTHPORT AVENUE PROPOSED RESIDENTIAL BUSINESS PLANNED DEVELOPMENT (APPLICATION NO. 18230)

RESOLUTION

- WHEREAS, the applicant, 3401-09 N. Southport LLC, has submitted an application to establish a planned development; and,
- WHEREAS, the Applicant is proposing to construct a four-story mixed-use building with retail uses on the ground floor and 30 dwelling units on the floors above, the applicant will provide 7 parking stalls onsite; and,
- WHEREAS, the Applicant is proposing to rezone the property from B3-2 (Community Shopping District) to a B3-3 (Community Shopping District) and then to a residential business planned development; and
- WHEREAS, the Applicant's request to rezone the property was introduced to the City Council on November 19, 2014; and,
- WHEREAS, proper legal notice of the hearing for this application before the Plan Commission was published in the <u>Chicago Sun-Times</u> on July 1, 2015 and the Applicant was separately notified of this hearing; and,
- WHEREAS, the proposed zoning application was considered at a public hearing by this Plan Commission on July 16, 2015; and,
- WHEREAS, the Department of Planning and Development recommended approval of the application, with the recommendation and explanation contained in the written report dated July 16, 2015, a copy of which is attached hereto and made a part hereof; and,
- WHEREAS, the Plan Commission has fully reviewed the application and all associated informational submissions, the report and recommendation of the Department of Planning Development and all other testimony presented at the public hearing held on July 16, 2015, giving consideration to the applicable provisions of the Zoning Ordinance.

NOW, THEREFORE, BE IT RESOLVED BY THE CHICAGO PLAN COMMISSION:

- 1. THAT the above-stated recitals to this resolution together with the report of the Department of Planning and Development be adopted as the findings of fact of the Plan Commission regarding this zoning map amendment application; and,
- THAT this Plan Commission recommends approval to the City Council Committee 2. on Zoning, Landmarks and Building Standards of the final zoning map amendment application dated November 19, 2014, as being in conformance with the provisions, terms and conditions of the Zoning Ordinance.

Martin-Cabrera, Jr. Sm (TA 8HA !)

Smuta rishas

Chairman

Chicago Plan Commission

PD No.:

Approved: July 16, 2015

RECEIVED

JUL 1 6 2015

Initial: Ful. W

This is substitute application us an ended.

H 18230 - 17/19/14

CITY OF CHICAGO

APPLICATION FOR AN AMENDMENT TO THE CHICAGO ZONING ORDINANCE

RECEIVED

JUL 1 6 2015

1.	ADDRESS of the property Applicant is seeking to rezone: Initial: Franklus
	3401-3409 N. Southport Avenue
2.	Ward Number that property is located in: 44
3.	APPLICANT 3401-09 N. Southport LLC
	ADDRESS 1800 W. Berenice, Suite 200 CITY Chicago
	STATE ZIP CODE 60613 PHONE 312-543-0403
	EMAIL fcampise@jabrealestate.com CONTACT PERSON Francis Campise
4.	Is the applicant the owner of the property? YESX*NO
	OWNER 3401-09 N. Southport LLC, NKASS Company LLC & ULTIMA PROPERTIES LLC
	ADDRESS 1800 W. Berenice, Suite 200 CTTY Chicago
	STATE L ZIP CODE 60613 PHONE 312-543-0403
	EMAIL fcampise@jabrealestate.com
5.	If the Applicant/Owner of the property has obtained a lawyer as their representative for the rezoning, please provide the following information:
	ATTORNEYKatriina S. McGuire c/o Thompson Coburn, LLP
	ADDRESS_55 E. Monroe Street, 37th Floor
	CITY Chicago STATE IL ZIP CODE 60603
	PHONE 312-580-2326 FAX 312-782-1826 EMAIL kmcquire@thompsoncoburn.com

Slawomir K	ropornicki
Mr. Prickles	
1	
On what d	ate did the owner acquire legal title to the subject property? May 30, 2014
Has the pr	esent owner previously rezoned this property? If yes, when?
Present Zo	oning District B3-2 Proposed Zoning District B3-3 to Residential Busin
Lot size in	square feet (or dimensions) 10,289 square feet
Current U	se of the property_Commercial and multi-family building
Reason for	r rezoning the property For the proposed construction of a 4-story mixed use building.
	he proposed use of the property after the rezoning. Indicate the number of dwelling
units; num height of t The applica	the proposed building. (BE SPECIFIC) Interproposes to construct a 4-story mixed use building, with retail space located on the first floor, units and 7 parking spaces.

COUNTY OF COOK STATE OF ILLINOIS		
Francis S. Campise statements and the statements contained in	, being fir the docu	est duly sworn on oath, states that all of the above ments submitted herewith are true and correct.
		Signature of Applicant
Subscribed and Sworn to before me this day of,	20	.·
Notary Public		_
F	or Office	Use Only
Date of Introduction:		
File Number:		
Ward:		