

City of Chicago



Or2016-121

Office of the City Clerk

Document Tracking Sheet

Meeting Date:

3/16/2016

Sponsor(s):

Zalewski (23)

Type:

Order

Title:

Issuance of permits for sign(s)/signboard(s) at 5115 S

Millard Ave

Committee(s) Assignment:

Committee on Zoning, Landmarks and Building Standards

Committee on Zoning, Landmarks and Building Standards City Council Meeting March 16, 2016

ORDERED, That the Commissioner of Buildings is hereby directed to issue a sign permit to:

Omega Signs and Lighting 100 W. Fay Addision, IL. 60101

for the erection of a sign/signboard over 24 feet and / or over 100 square feet (in area of one face) at:

Amigos Frozen Solutions LLC 5115 S. Millard Ave. Chicago, Illinois 60632

Dimensions: length 63 ft. 10" height 6ft. 11 3/4".

Height above grade / roof to top of sign 24 ft.

TOTAL SQUARE FOOT AREA 445.7 sq. ft.

Such sign(s) shall comply with all applicable provisions of

TITLE 17 of the Chicago Zoning Ordinance and all other

Applicable provisions of the Municipal Code of the City of Chicago

Governing the construction and maintenance of outdoor signs,

signboards and structures.

Michael R. Zalewski Alderman, 23rd Ward

APPLICATION TO USE THE PUBLIC RIGHT OF WAY



LEGAL NAME	OF ENTITY:	Amigos Fr		2.3-1-12.1.1.32.		
PERMIT MAIL	NG ADDRESS:	5251 S. M	ULLARD	AVE		
CITY: CHI	CAGO	STATE: IL		ZIP CODE:	60635	<u> </u>
CONTACT PE	RSON: MAN	INY BANGE	iL	TITLE: CF	0	
PHONE: (T)	<u>1838-8199</u> 201 ×	FAX: (773)83	8-8114	E-MAIL: MP	NNYR@A	MIGOSFOC
1. List the pro		USE below and compor public way use type		eet on page 3.		
TYPE	HOW MANY?	BUILDING ADDRE				
. Mellers	I	5115 5.	tullar	1 S-r (North	eleval 10
use and its The prints	relationship to su	f proposed use of the rrounding right-of-we ately depict the location	/. All measurem	ents must be i	indicated.	
use and its The prints slight poles, APPLICA hereby certify	relationship to surshould also accurations in the second sidewalks). NT CERTIF That all stateme	rrounding right-of-war	All measurement on of the proper	ents must be i	indicated. olic facilities (me	eters,
use and its The prints s light poles, APPLICA hereby certificate true to the	relationship to surshould also accurations in the second sidewalks). NT CERTIF That all stateme	rrounding right-of-way ately depict the location FICATION ents made as part of	All measurement on of the proper	ents must be i	indicated. dic facilities (me achments here	eters,
use and its The prints slight poles, APPLICA I hereby certifiare true to the	relationship to surshould also accurations in the second sidewalks). NT CERTIF That all stateme	rrounding right-of-war ately depict the location FICATION ents made as part of viedge and belief.	All measurement on of the proper	nents must be into the interest of the interes	indicated. dic facilities (me achments here	eters,
use and its The prints slight poles, APPLICA hereby certifiere true to the BY: F.E.I.N. or SOC ALDERMA As part of this a	relationship to surshould also accurate sidewalks). NT CERTIFY that all statements of my know that security is the security of the the security o	FICATION FICATION Internal made as part of viedge and belief. HUMBER: LOVAL S, you are required to	All measurement of the proper the application	nents must be into line and put in and the attempt of the attempt	indicated. blic facilities (me	eters,
use and its The prints slight poles, APPLICA I hereby certifier true to the BY: F.E.I.N. or SOC ALDERMA As part of this a	relationship to surplication processure proposed use of the surplication processure proc	rrounding right-of-war ately depict the location FICATION ents made as part of viedge and belief.	All measurement of the proper the application	nents must be into line and put in and the attempt of the attempt	indicated. blic facilities (me	eters,



City of Chicago | Department of Business Affairs and Consumer Protection | Public Way Use Unit Business Assistance Center | City Hall, Room 800 | 121 North LaSalle Street | Chicago, Illinois 60602 www.cityofchicago.org/bacp | 312.74.GOBIZ (744.6249) | 312.742.1974 (TTY)

APPLICATION TO USE THE PUBLIC RIGHT OF WAY



APPLICATION WORKSHEET

- **晒 For use by NEW APPLICANTS ONLY.**
- For renewals obtain form from City Hall, 121 N. LaSalle St., Rm. 800 or call (312) 74 GOBIZ (744-6249)

DIMENSIONS OF PUBLIC WAY USE WORKSHEET FOR SIGNS (INCLUDES MARQUEES) ONLY

Complete the worksheet for use of the public way and indicate all applicable measurements.

	Exact Street (i.e. S. State St.)	Quantity	Length of sign structure	Height of sign structure	Depth of sign structure	Height above grade	Total depth over public way	Is this sign(s) Illuminated? (Y/N)	ls this an Existing Public Way Use (Y/N)
ی	5115 <u>5. Millard</u>	7	63-10"	6-113/4"	8'1	35'	N	γ	\sim
		·							
								-	-
		_			·				
		<u> </u>							


See example of required sign plan on page 4.


NOTE: Pursuant to section 2-154-030 of the Municipal Code of the City of Chicago the Corporation Counsel of the City of Chicago may require any such additional information from any applicant to achieve full disclosure relevant to the request for action by the City Council or other city agency. Pursuant to section 2-154-020 of the Municipal code of the City of Chicago any material change in the information required above must be provided by supplementing this statement at any time up to the time the City Council or any city agency takes action on the application.




elevation

LED ILLUM. CHANNEL LETTERS - AMIGOS FROZEN SOLUTIONS - 5115 S. MILLARD ST. CHICAGO, IL









Higado. II.	04/00/46	1	04/20/46 PGV 4 POUDO/20 DOUDO	2000
	01/23/10	Rov 5	00/00/00	00000
0632	CWC.		00/00/00	
	2	20.00	00/00/00	
MEGASIGNCHICACO.com	5	Rev 7	00/00/00	
10007 100 000 1007 100			20100	
237.4397 FAX 630.237.4398 FILE PATH Sharediction Filosyamigos Frozon Solutions	FILE PATH Share	AClient File	stamigos Frozo	n Sofutions\

DATE

DATE

000000 LANDLORD APPROVAL