

# City of Chicago



Or2016-293

# Office of the City Clerk

### **Document Tracking Sheet**

**Meeting Date:** 

5/18/2016

Sponsor(s):

Brookins (21)

Type:

Order

Title:

Issuance of permits for sign(s)/signboard(s) at 8103 S

Halsted St

**Committee(s) Assignment:** 

Committee on Zoning, Landmarks and Building Standards

(signs)

ORDERED, that the Commissioner of Buildings is hereby directed to issue a sign permit to: (Contractor's name and address)

> Visions Signs, Inc 24758 W. Evans Street Channahon, IL

for the erection of a sign/signboard over 24 feet in height and/or over 100 square feet (in area of one face) at: (Business address)

> Spirits, Beer and Wine 8103 S. Halsted Chicago, IL 60620

Dimensions: length 20'0" height: 7'0"

height above grade/roof to top of sign 21' **TOTAL SQUARE FOOT AREA: 140** 

Such sign (s) shall comply with all applicable provisions of Title 17 (the Chicago Zoning Ordinance) and all other applicable provisions of the Municipal Code of the City of Chicago governing the construction and maintenance of outdoor signs, signboards and structures.

HOWARD B. BROOKINS, JR.

Alderman – 21st Ward

### **SUPPLEMENTAL APPLICANT**

This Supplemental Application must be completed and submitted along with the Sign Permit Application.

All fields must be completed. If a field is not applicable you must answer "n/a" in the field.



# SIGN PERMIT APPLICATION

| * * *                             | *                                 | (THIS IS NOT A PERMIT)  |  |  |  |
|-----------------------------------|-----------------------------------|---|--|--|--|
| Application Number:               | Date of Applicati                 | ion:  |  |  |  |
| Address of property where sign w  | vill be erected: <u>8103</u>      | 5. Haloted  |  |  |  |
| Does property have multiple add   | resses? 🗆 Yes 🕱 No                |   |  |  |  |
| If yes, please list all addresse  | es:                               |   |  |  |  |
| is this building vacant? ☐ Yes    | <b>(</b> No                       |   |  |  |  |
| If yes, is it registered under th | ie Vacant Building Ordinance      | ? Registration #  |  |  |  |
|                                   |                                   |   |  |  |  |
| Applicant is the Owner (of the re | al property) 🗆 Lessee (of t       | the real property) 🗆  |  |  |  |
| Name of Owner of Real Property:   |                                   |   |  |  |  |
| Address:                          |                                   | · · · · · · · · · · · · · · · · · · ·                           |  |  |  |
| Phone #:                          | Mobile #:                         | Email:  |  |  |  |
| Name of Lessee of Real Property   | <b>,</b>                          |   |  |  |  |
| Name:                             | Name: Address:                    |   |  |  |  |
| Phone #:                          | Mobile #:                         | Email:  |  |  |  |
|                                   |                                   |   |  |  |  |
| Payer Company of Annual Inspect   |                                   |   |  |  |  |
| Name of Contact of Payer Co       | mpany:                            |   |  |  |  |
| Name of Payer Company:            |                                   | Address:  |  |  |  |
|                                   |                                   | Email:  |  |  |  |
| Electrical Contractor: Visions    | s Signs INC.                      |   |  |  |  |
| Address: <u>24758 ω.</u>          | EAMES ST.                         | License #:  |  |  |  |
| Phone #:                          | Mobile #: <u><i>815 • 53</i>0</u> | 1.0870 Email: Carlos @ Wislows Signs IUC. COM                   |  |  |  |
| Website: <u>u ) 42W. Ví Sio</u>   | NSSIGNSINC. COM                   |   |  |  |  |
| Sign Erector: Visions Si          | gns /UC.                          |   |  |  |  |
| Bond #:                           | Re                                | egistration #:  |  |  |  |
| Address: 24758 w.                 | EAMES St.                         |   |  |  |  |
| Phone #: N/A -                    | Mobile #: 815-530                 | 0870 Email: Carlos @ visions Signs INC. COM                     |  |  |  |
| Website: WWW Vision               |                                   |   |  |  |  |
| Picture or rendering must be atta | ached depicting sign placen       | ment with before and after viewSection 2 continues on next page |  |  |  |

|  | CITY OF CHICAGO SIGN   | PERMIT APPLICATION               | CONTINUED                              |                   |
|--|--|----------------------------------|--|-------------------|
| Expediter:                                       |  |                                  |  |                   |
|  |  |                                  |  |                   |
|  | Mobile #:  |                                  | i                                      |                   |
| Website:   |  |                                  |  |                   |
|  |  |                                  |  |                   |
|  | (Please c  | heck all that apply)             |  |                   |
| Sign Category:                                   |  |                                  |  |                   |
| On-Premise (Bu                                   | siness ID):   Dynamic   Static   | ,                                |  |                   |
| Business Licens                                  | e # of Tenant Business:  |                                  |  |                   |
| Off-Premise (Ad                                  | vertising):   Dynamic   Static   |                                  |  |                   |
| Temporary: 🗖                                     | Special Event:   |                                  |  |                   |
| Sign will read (Pleas                            | e provide a description, picture and s   | shop drawing): <u>5PiRis</u>     | BEER+ WIN                              | E                 |
| Individual ch                                    | annol letters, L.ED. 111 UMIL  | ated, Manufed on                 | RACEWAY                                |                   |
| Type of sign (Mark a                             |  |                                  | ū                                      |                   |
| □ Av   | vning 🛘 Canopy 🗖 Freestanding 🕻  | ☐ Marquee ☐ Projecting ☐ I       | Dynamic Image Displa                   | У                 |
| <b>y</b> ⊋(w                                     | all 🛘 Painted 🗘 Cabinet/Frame 🗖 V  | inyl 🗆 Projected image 🗖 Fla     | shing                                  |                   |
| □ Hi   | gh Rise Building 🗆 Hotel/Hospitals 🗆   | Other buildings:                 |  |                   |
| What   | is the dimension of the wall on which t  | he sign will be installed?       |  |                   |
| is the sign or sign st<br>is this a freestanding | structure mounted? I Inside the building or wall gailed in the sign of the sig | ?: X Yes D No If yes, which      | wall of building? N                    | <b>®</b>          |
| -  | n of the sign, sign structure or attachme<br>d or not? □ Yes 🕱 No  | nts cover, obscure or obstruct a | ın existing window in a                | residential unit  |
| Does any portion of t                            | he sign, sign structure, or attachmen  | ts extend on or over the public  | cway? □ Yes KQ No                      |                   |
| If yes, what is the                              | e public way use permit number?  |                                  |  |                   |
| Sign Panels: Back to                             | back within 30 degrees of parallel 🙇   | ∕es □ No                         |  |                   |
| Number of Faces:                                 | 2  |                                  | ************************************** |                   |
| Sign Support Structu                             | ı <b>re:</b> □ Pole □ Roof □ Ground 🕱 Bu   | ilding 🛘 Windows 🗘 Other: _      |  |                   |
| Does any portion                                 | of the sign or sign structure extend 24  | inches above the roof line as    |  |                   |
| defined in 17-17                                 | 7-02149 of the Municipal Code of Chica   | ago? 🗆 Yes 🎮 No                  |  |                   |
| Pictu  | re or rendering must be attached dep   | icting sign placement with be    | fore and after view.                   |                   |
|  |  |                                  | Section 3 cont                         | nues on next page |

| City of Chicago Sign Permit Application continued   |
|---|
| Section 3 continued   |
| Dimensions of Sign Structure (i.e. cabinet, frame, awning, canopy)  |
| Length: 20 Feet 0" Inches Height: 7' Feet 0" Inches Depth: Feet 42" Inches  |
| Area:Sq Ft. Weight:   |
| Shape of Sign: / Noividua Channel Letters   |
| Sign Height above Grade:  |
| From Grade to Bottom of sign or sign structure, whichever is lowest:Ft.   |
| From Grade to Top of sign or sign structure, whichever is highest:Ft.   |
| Is City Council Order required?*   Yes □ No   |
| *All signs in excess of 100 Square Feet in area OR in excess of 24 feet above grade require a City Council Order pursuant to Section 13-20-680 of the Municipal Code of Chicago             |
| Dimension of Sign Elements pursuant to Section 17-12-0601 of the Chicago Zoning Ordinance:  |
| Length: 20 Feet 0 Inches Height: 7 Feet 0 inches Area: 140 Sq Ft.   |
| Electrical Contractor will install: Feeders: ☐ Yes A No Customer Leads: ☑ Yes ☐ No  |
| Number of Lamps: Total Wattage: Type of Lamp:   |
| Number of Ballast/Transformers: Input of Transformers:  |
| Type of Switch: Location of Switch:   |
| Static: ☐ Yes ☐ No  |
| Illuminated: ¶ Yes □ No   |
| If yes - External Internal  |
| <b>Dynamic Image Display:</b> ☐ Yes ☐ No (An affidavit of compliance is required for all dynamic Image display signs pursuant to Section 13-20-675(d)(2) of the Municipal Code of Chicago.) |
| Max Nits Max Foot Candles Message Time (Screen Hold):seconds  Self Dimming Capability: □ Yes □ No   |
| What is the total of the sign face area devoted to dynamic image display? Sq Ft.  |
| Zoning District or Planned Development #:   |
| is sign located in a special sign district? □ Yes 🕱 No  |
| If yes: ☐ Michigan Avenue Corridor ☐ Oak Street Corridor ☐ State Street/Wabash Avenue Corridor  |
| Total Street frontage of Zoning Lot:  |
| Total Area of new sign:(Sq Ft.) Gross Area of all proposed signs:(Sq Ft.)   |
| Total Area of all existing signs on Zoning Lot: (Sq Ft.)  |
| Picture or rendering must be attached depicting sign placement with before and after view.  Section 4 continues on next page  |

# Please Check Carefully

Although every effort is made to ensure that this artivork is correct.

4/COLOR

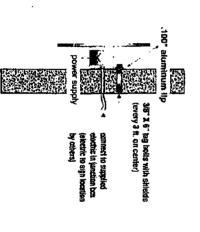
Spirits Boor & Wine

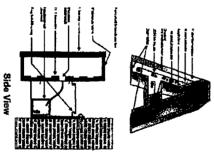
ath article 600 of the NEC Grouweing & bonding installed in accordance

Internally Illuminated LE.D. Channel Letters

153.68" W

96"H Channel Letters - Raceway Install - Lag Bott 600" W **LED Raceway Mount** 24° II







24758 W. EAMES ST CHAHNAHON, IL 60410 ; PH: 515 235 5050

|   |   |  |  |  | s. | .• |
|---|---|--|--|--|----|----|
|   |   |  |  |  |    |    |
|   |   |  |  |  |    |    |
|   |   |  |  |  |    |    |
| ļ |   |  |  |  |    |    |
|   |   |  |  |  |    |    |
|   |   |  |  |  |    |    |
|   |   |  |  |  |    |    |
|   |   |  |  |  |    |    |
|   |   |  |  |  |    |    |
|   |   |  |  |  |    |    |
|   |   |  |  |  |    |    |
|   | • |  |  |  |    |    |
|   |   |  |  |  | ٠. |    |
|   |   |  |  |  |    |    |
|   |   |  |  |  |    |    |
|   |   |  |  |  |    |    |
|   |   |  |  |  |    |    |

## CHICAGOLAND SURVEY COMPANY INC.

PROFESSIONAL DESIGN FIRM LICENSE NO: 184-005262 EXPIRES 04/30/2017

6501 W. 65TH STREET CHICAGO, ILLINOIS 80638 (773) 271-9447 CHICAGOLANDSURVEYGSBCGLOBAL NET


# PLAT OF SURVEY

LOTS 34, 35 and 36 im block 4 in osburn's subdivision of part of Lot 2 in assessor's division of the west 1/2 of section 33, township 35 north, range 14, and that part of the southeast 1/4 of section 32, township 36 north, range 14, lying east of the rock island railroad, east of the third principal meridian, in cook county, illinois.

PROFERTY KNOWN AS: 8103-07 SOUTH HALSTED STREET, CHICAGO, ILLINOIS.

P.J.N. 20-33-116-001-0000 & 20-33-116-002-0000

# LOT 36 STATE BUILDING STATE BUILDING STATE LOT 34 LOT 34





STATE OF BLINOS B.S.

BY: ROCK P. DECK

FILE NO.: 117-88

# LANDLORD'S AUTHORIZATION

| The undersigned states that he/she is the owner/manager of the property as set |   |
|--|---|
| orth herein and that 8703 S HAIST A L has been                                 |   |
| authorized to request a sign permit for the following property:                |   |
| 8103-8107 5 HAISTED Chic IL 6062   | Ø |
| and that the proposed work and all related inspections are hereby authorized.  |   |
| Representative:  |   |
| Address:   |   |
|  |   |
| Phone:   |   |
| Property Owner/Manager: NADET TOIW   |   |
| Address: 8/03 5 HAISted  |   |
| Chic ILL 60620   |   |
| Phone: 773-580-1587  |   |
|  |   |
| Nach Tayr  |   |
| Signature of Owner/Manager   |   |
| 3/4/16   |   |
| Dete   |   |

PLEASE ATTACH SIGNED OR INITIALED COPY OF THE SIGN(S)
THAT WILL BE INCLUDED IN THE PERMIT REQUEST