

City of Chicago



Or2016-403

Office of the City Clerk

Document Tracking Sheet

Meeting	Date:
---------	-------

Sponsor(s):

Type:

Title:

7/20/2016

King (4)

Order

Issuance of permits for sign(s)/signboard(s) at 3857 S Dr. Martin Luther King, Jr. Dr Committee on Zoning, Landmarks and Building Standards

Committee(s) Assignment:

COMMITTEE ON ZONING, LANDMARKS and BUILDING STANDARDS

(Signs)

'n

ORDERED, That the Commissioner of Buildings is hereby directed to issue a sign permit to:

Doyle Signs, Inc 232 W Interstate Road Addison, IL 60101

For the erection of a sign/signboard over 24 feet in height and/or 100 square feet (in area of one face) at:

Mariano's 3857 S Dr. Martin Luther King Jr Drive Chicago, IL 60653

Dimensions: Length: 20 feet - 6 inches

Height: 7 feet - 5 inches

Height above grade/roof to top of sign: 14 feet - 0 inches

TOTAL SQUARE FOOT AREA: 152 square feet

Such sign(s) shall comply with all applicable provisions of TITLE 17 of the Chicago Zoning Ordinance and all other applicable provisions of the Municipal Code of the CITY OF CHICAGO governing the construction and maintenance of outdoor sign, signboards and structures.

4th Ward Alderman Sophia King

	EPARTI	VIEN'	T OF		UI		INIC	SS
· · · ·	Si	gn Permit A	Applicati	on			•	د : مرابق هم مراجع ا : ۱۰ م
APPROVAL NUMBER	APPLICATION NUMBER 100658126	ANNUAL FEE	w	ORK CODE		DRAWI ATTAC		YES
DATE OF APPLICATION	07/01/2016		TYPE OF SIGN	FLAT C	R BOX			
ADDRESS OF SIGN 3857 S DR MARTIN L	. KING JR DR, 60653-		LENGTH	гт. 20	и 6	HEIGHT	гт. 7	и 5
BUILDING	ORIGINAL PERMIT NUMBER		AREA	sq. ft. 152		WEIGHT		lbs 100
TYPE OF PERMIT NEW CONS	STRUCTION (SIGN)		SIGN HEIGHT ABOV	E GRADE/ROOF				<i>гт.</i> 14
ROUNDY'S ILLINOIS LI PO BOX 473 MILWAUKEE, WI 53201 (414)231-5904	LC, ROUNDY'S ILLINOIS LLC		SIGN WILL READ MARIANO'S	GULAR				
DOYLE SIGNS, INC			NO OF LAMPS			TOTAL WATTAG	SE	
ADDRESS WHERE SIGN CAN BE SEEN P	RIOR TO ERECTION		TYPE OF LAMP	RANSFORMERS		INPUT OF T	RANSFORMERS	
TICKET NUMBER 0 ULTESIDO		9	CONTRACTOR WILL INSTALL N FEEDERS					<u></u>
FYPE OF SUPPORT FOR SIGN BU	IILDING NONE				<u>1 </u>	CUSTOMER LE	ADS	
		-	YPE OF SWITCH		···	<u> </u>	<u></u>	<u> </u>
ANNUAL FEE CONSTRUCTION FEE	400.00	 '	OCATION OF SWITCH					
I017 B FEE TOTAL FEE AMOUNT PAID BALANCE DUE	400.00	# for DCAP	IGN LOCATION INSTALLATIO INDIVIDUAL N THE FRONT BU MARIANO'S	IOUNTED	LETTERS	S TO BE MO	UNTED TO)

	REG. NO.	BOND. NO. 6410 CILOS	reg. no. E92684
ELECT CONTR		SIGN ERECTOR DOYLE SIGINS INC	SIGNER
ADDRESS		address 232 INTERSTATE RD - P.O. BOX ADDISON 1L, 60101-	1068
SUPERVISOR SIGNATURE		SIGNATURE	

The permit issued on this application will authorize only signs here applied for If other signs are to be erected they must be covered by additional permits

City of Chicago Rahm Emanuel, Mayor



Department of Buildings Judith Frydland, Commissioner

TYPE OF BUSINESS	SIGN BOND REQUIRED?	S
COMMERCIAL Other:	COUNCIL ORDER REQUIRED X YE	S
LIC #:		
Renewal-Date:	IS SPECIAL PERMISSION REQUIRED FROM CHIE	F ELECTRICAL
Projects Over:	YES	
Y Private Property N Public Way Grant Permit #:	IF YES, ATTACH LETTER OF REQUEST	
X Planned Development/Manufacturing PMD/PD#: 1260	TIME STAMP	
Zoning District: <u>OTHER</u> Other: <u>PD</u> TYPE OF SIGN:		
ADVERTISING ILLUMINATE MOVEABLE		
X BUSINESS FLASHING		
TOTAL STREET FRONTAGE OF LOT (IN FEET) 50	0	
TOTAL AREA OF NEW SIGN (SQ.FT.) 15	2	
TOTAL AREA OF ALL SIGNS ON LOT (SQ.FT.) 32	5	
HEIGHT OF SIGN ABOVE GRADE (TO TOP) 21ft 5i	<u>n</u>	
DISTANCE OF CURB LINE OUTER EDGE (ft) 4	5 SIGN CLERK	APPROVED FOR PERMIT
DISTANCE OF STRUCTURE INNER EDGE (ft) 4	5	
DISTANCE FROM (ft):	REMARKS	
A. PUBLIC PARK (OVER 10 ACRES)		
B. EXPRESSWAY (IF LESS THAN 1,000 FT.)		
C. RESIDENCE DISTRICT (ADVERTISING SIGNS ONLY)	_	
IF REPLACEMENT SIGN OR CHANGE OF FACE, WHAT DOES THE EXISTING SIGN READ?		
· · · ·		
Original Payee:	_	
	_	
Landmark Hold: Status:	-	
ZONING (OFFICE USE ONLY)		
·		

Address:		License #:
Phone #:	Mobile #:	Email:
Website:		
	Section 3 - Sigi	n and Structure Details
	(Please o	check all that apply)
Sign Category:		
On-Premise (Business	ID): 🗆 Dynamic 🖾 Static	······
Business License # of	Tenant Business:	
Off-Premise (Advertisin	ng): 🗆 Dynamic 🖾 Static	
Temporary: 🗖 Speci	ial Event: 🗖	
Sign will read (Please prov	vide a description, picture and s	shop drawing):
	Mariano's	
Type of sign (Mark all that	t apply):	-
🗖 Awning	Canopy 🛛 Freestanding 🛛	🛛 Marquee 🖾 Projecting 🖾 Dynamic Image Display
🛛 Wall 🛛	Painted 🗆 Cabinet/Frame 🗆 V	/inyl 🗖 Projected image 🗖 Flashing
🗖 High Ris	e Building 🗆 Hotel/Hospitals 🗆] Other buildings:
What is the	e dimension of the wall on which t	the sign will be installed?
Nhere is sign or sign struc	cture mounted? Inside the bu	-
is the sign or sign structur is this a freestanding sign? Which direction does sign (? ☐ Yes ⊠ No Location of sig copy face? (N)E S W e sign, sign structure or attachme	I?: ⊠Yes □ No If yes, which wall of building?(N)E S W gn on lot:
is the sign or sign structur is this a freestanding sign Which direction does sign Does any portion of the whether occupied or no	? ☐ Yes ⊠ No Location of sig copy face? N E S W e sign, sign structure or attachme ot? ☐ Yes ☑ No	gn on lot: (M)E S W
s the sign or sign structur s this a freestanding sign Nhich direction does sign Does any portion of the whether occupied or no Does any portion of the sig	? ☐ Yes ⊠ No Location of signormal copy face? (N) E S W e sign, sign structure or attachment ot? ☐ Yes ☑ No gn, sign structure, or attachment	gn on lot: (M)E S W ents cover, obscure or obstruct an existing window in a residential unit
Is the sign or sign structur Is this a freestanding sign? Which direction does sign Does any portion of the whether occupied or no Does any portion of the sign If yes, what is the publi	? ☐ Yes ⊠ No Location of signormal copy face? (N) E S W e sign, sign structure or attachment ot? ☐ Yes ☑ No gn, sign structure, or attachment	gn on lot: (M)E S W ents cover, obscure or obstruct an existing window in a residential unit ints extend on or over the public way? Yes X No
Is the sign or sign structur is this a freestanding sign? Which direction does sign Does any portion of the whether occupied or no Does any portion of the sign If yes, what is the publi Sign Panels: Back to back w	? □ Yes ⊠ No Location of signatory face? N E S W e sign, sign structure or attachment ot? □ Yes ☑ No gn, sign structure, or attachment ic way use permit number? within 30 degrees of parallel □ Y	gn on lot: We S W ents cover, obscure or obstruct an existing window in a residential unit ints extend on or over the public way? I Yes IX No
Is the sign or sign structur is this a freestanding sign? Which direction does sign Does any portion of the whether occupied or no Does any portion of the sign If yes, what is the publi Sign Panels: Back to back w	? □ Yes ⊠ No Location of signapping face? N E S W e sign, sign structure or attachment ot? □ Yes ☑ No gn, sign structure, or attachment ic way use permit number? within 30 degrees of parallel □ Y	gn on lot: We S W ents cover, obscure or obstruct an existing window in a residential unit ints extend on or over the public way? I Yes IX No
Is the sign or sign structur Is this a freestanding sign? Which direction does sign Does any portion of the whether occupied or no Does any portion of the sig If yes, what is the publi Sign Panels: Back to back v Number of Faces:1	? □ Yes ⊠ No Location of signapping face? N E S W e sign, sign structure or attachment ot? □ Yes ☑ No gn, sign structure, or attachment ic way use permit number? within 30 degrees of parallel □ Y	gn on lot: We S W ents cover, obscure or obstruct an existing window in a residential unit ats extend on or over the public way? □ Yes ⊠ No Yes ⊠ No

ł

Υ.

1. L. L.

CITY OF CHICAGO SIGN PERMIT APPLICATION CONTINUED
Section 3 continued
Dimensions of Sign Structure (i.e. cabinet, frame, awning, canopy)
Length: 20 Feet 6 Inches Height: 7 Feet 5 Inches Depth: 0 Feet 8 Inches
Area: 152 Sq Ft. Weight: 100 Ibs.
Shape of Sign: regular
Sign Height above Grade:
From Grade to Bottom of sign or sign structure, whichever is lowest:Ft.
From Grade to Top of sign or sign structure, whichever is highest:22Ft.
Is City Council Order required?* 🗖 Yes 🙀 No
*All signs in excess of 100 Square Feet in area OR in excess of 24 feet above grade require a City Council Order pursuant to Section 13-20-680 of the Municipal Code of Chicago
Dimension of Sign Elements pursuant to Section 17-12-0601 of the Chicago Zoning Ordinance:
Length: 20 Feet 6 Inches Height: 7 Feet 5 inches Area: 152 Sq Ft.
Electrical Contractor will install: Feeders: 🗆 Yes 🗆 No 🛛 Customer Leads: 🗔 Yes 🗔 No
Number of Lamps: Total Wattage: Type of Lamp:
Number of Ballast/Transformers: Input of Transformers:
Type of Switch: Location of Switch:
Static: 🖾 Yes 🛛 No
Illuminated: 🛛 Yes 🗖 No
If yes - External Internal
Dynamic Image Display: (An affidavit of compliance is required for all dynamic image display signs pursuant to Section 13-20-675(d)(2) of the Municipal Code of Chicago.)
Max Nits Max Foot Candles Message Time (Screen Hold):seconds
Self Dimming Capability: 🗋 Yes 🗋 No
What is the total of the sign face area devoted to dynamic image display? Sq Ft.
Section 4 - Zoning Information
Zoning District or Planned Development #:PD 1260
Is sign located in a special sign district? 🖾 Yes 🔯 No
If yes: 🗖 Michigan Avenue Corridor 🗖 Oak Street Corridor 🗖 State Street/Wabash Avenue Corridor
Total Street frontage of Zoning Lot: 500 (Ft.)
Total Area of new sign:152 (Sq Ft.) Gross Area of all proposed signs:305 (Sq Ft.)
Total Area of all existing signs on Zoning Lot: <u>20</u> (Sq Ft.)
Picture or rendering must be attached depicting sign placement with before and after view.
Section 4 continues on next page

,

,

	CHICAGO SIGNEPERMERAPPLEATION CONTINUED
Section 4 continued	
Distance from outer edge of sign	or structure to curb line: $\underline{45}$ (Ft.)
	or sign structure to curb line: $\underline{45}$ (Ft.)
Distance from:	
Public Park 10 acres or more	:: (Ft.)
Public Park 2 acres or more:	(FE)
Expressway or Toll Road:	(Ft.)
Michigan Avenue (Oak St. to	Roosevelt Rd.):(Ft.)
	(Ft.)
	strict: (Ft.)
	ing signs on same side of street? 🗆 Yes 🖾 No
	:: (Ft.)
	t(Ft)
Waterways:	(Ft.)
	number and date each permit was issued:
Permit Number:	Date issued:
	Date issued: Date issued:
Permit Number:	Date issued:
Permit Number: Permit Number:	
Permit Number: Permit Number: Permit Number:	Date issued: Date issued:
Permit Number: Permit Number: Permit Number: Does the proposed sign chang	Date issued: Date issued: Date issued:
Permit Number: Permit Number: Permit Number: Does the proposed sign chang Does the proposed sign chang	Date Issued: Date Issued: Date Issued: Date Issued: e a static sign to a dynamic image display sign?
Permit Number: Permit Number: Permit Number: Does the proposed sign chang Does the proposed sign chang Does the proposed sign chang	Date issued: Date issued: Date issued: e a static sign to a dynamic image display sign?
Permit Number: Permit Number: Permit Number: Does the proposed sign chang Does the proposed sign chang Does the proposed sign chang We, the undersigned, under penalty ø	Date issued: Date issued: Date issued: e a static sign to a dynamic image display sign?
Permit Number: Permit Number: Permit Number: Does the proposed sign chang Does the proposed sign chang Does the proposed sign chang We, the undersigned, under penalty of acknowledge that incorrect information Owner of Real Property:	Date issued: Date issued: e a static sign to a dynamic image display sign? ☐ Yes ☐ No e or alter the square footage or the height of the sign or sign structure? ☐ Yes ☐ No e an on-premise sign to an off-premise/advertising sign? ☐ Yes ☐ No Section 6 - Attestation and Signatures [perjury, do hereby affirm and attest that the above information is true, complete, and correct and on is grounds to revoke or rescind a permit.
Permit Number: Permit Number: Permit Number: Does the proposed sign chang Does the proposed sign chang Does the proposed sign chang We, the undersigned, under penalty of acknowledge that incorrect information Owner of Real Property:	Date issued: Date issued: e a static sign to a dynamic image display sign? ☐ Yes ☐ No e or alter the square footage or the height of the sign or sign structure? ☐ Yes ☐ No e an on-premise sign to an off-premise/advertising sign? ☐ Yes ☐ No Section 6 - Attestation and Signatures [perjury, do hereby affirm and attest that the above information is true, complete, and correct and on is grounds to revoke or rescind a permit.
Permit Number: Permit Number: Permit Number: Does the proposed sign chang Does the proposed sign chang Does the proposed sign chang We, the undersigned, under penalty of acknowledge that incorrect information Owner of Real Property: Lessee of Real Property:	Date issued: Date issued: Date issued: e a static sign to a dynamic image display sign? \Box Yes \Box No e or alter the square footage or the height of the sign or sign structure? \Box Yes \Box No e an on-premise sign to an off-premise/advertising sign? \Box Yes \Box No Section 6 - Attestation and Signatures perjury, do hereby affirm and attest that the above information is true, complete, and correct and in is ground; to revoke or rescind a permit. Date $\frac{4/7/16}{-\sqrt{1}}$ Date $\frac{3/30/16}{-\sqrt{1}}$
Permit Number: Permit Number: Permit Number: Does the proposed sign chang Does the proposed sign chang Does the proposed sign chang We, the undersigned, under penalty of acknowledge that incorrect information Owner of Real Property: Lessee of Real Property: Expediter:	Date issued: Date issued: Date issued: e a static sign to a dynamic image display sign? \Box Yes \Box No e or alter the square footage or the height of the sign or sign structure? \Box Yes \Box No e an on-premise sign to an off-premise/advertising sign? \Box Yes \Box No Section 6 - Attestation and Signatures perjury, do hereby affirm and attest that the above information is true, complete, and correct and in is grounds to revoke or rescind a permit. M_{max} Date $\frac{4}{71/6}$ M_{max} Date $\frac{3}{3016}$
Permit Number: Permit Number: Permit Number: Does the proposed sign chang Does the proposed sign chang Does the proposed sign chang We, the undersigned, under penalty of acknowledge that incorrect informatic Owner of Real Property: Lessee of Real Property: Expediter: Supervising Electrician:	Date Issued: Date Issued: Date issued: e a static sign to a dynamic image display sign? \Box Yes \Box No e or alter the square footage or the height of the sign or sign structure? \Box Yes \Box No e an on-premise sign to an off-premise/advertising sign? \Box Yes \Box No Section 6 - Attestation and Signatures [perjury, do hereby affirm and attest that the above information is true, complete, and correct and on is grounds to revoke or resolnd a permit. $M_{M_{m_{m_{m_{m_{m_{m_{m_{m_{m_{m_{m_{m_{m_$

i

. ·

CITY OF CHICAGO SIGN PERMIT APPLICATION CONTINUED

ZONING							
	ZONING		PUBLIC WAY				

Sign Review Fee:

Som 20

Zoning Review Fee: \$______ Total Fee: \$______

Amount Paid: \$_____ Balance Due: \$_____

PERMIT IS VALID FOR A PERIOD OF FIVE YEARS AFTER ISSUANCE. IT IS SOLELY THE RESPONSIBILITY OF THE OWNER OR LESSEE TO FILE FOR RENEWAL

* Once zoning fee is paid, this application is valid for a period of up to six months from payment date.


Applies to sign permits applied for on or after April 2, 2014.

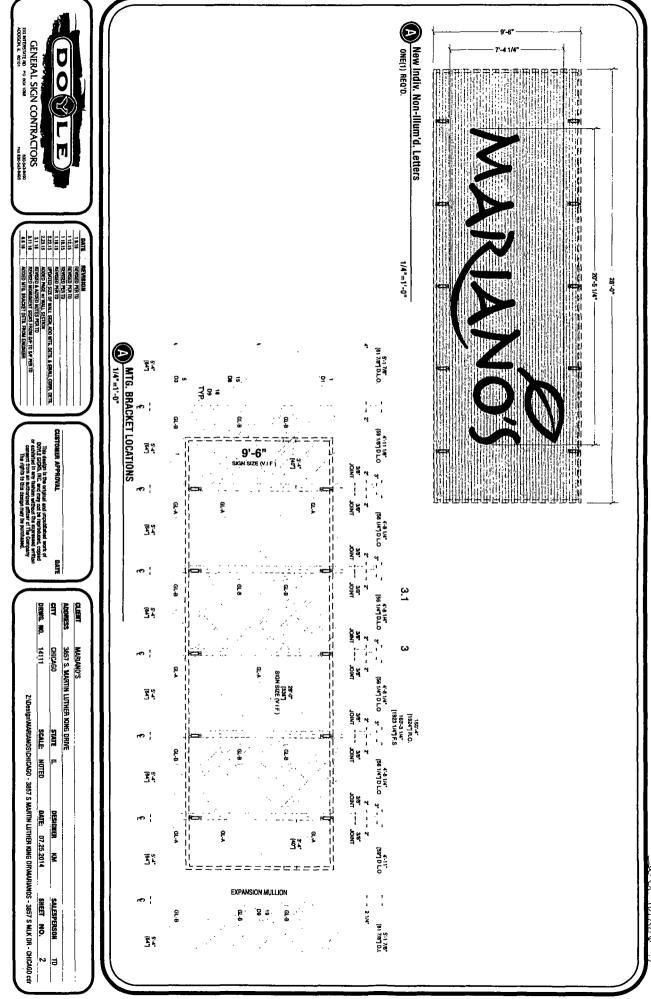
City of Chicago Mayor Rahm Emanuel

The service and the service and the service of the



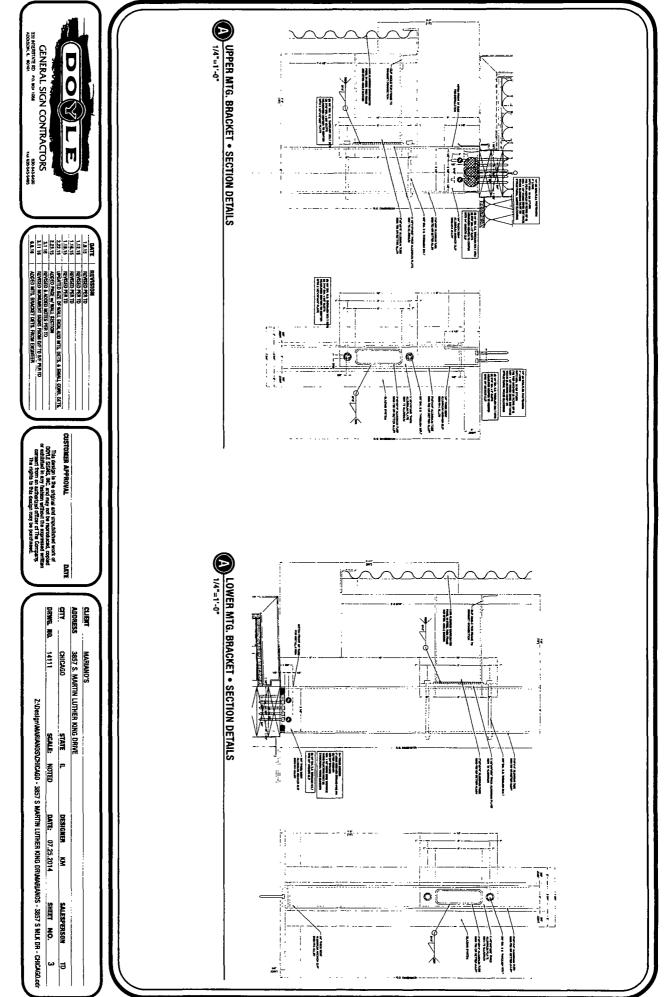
Department of Buildings Felicia Davis, Commissioner



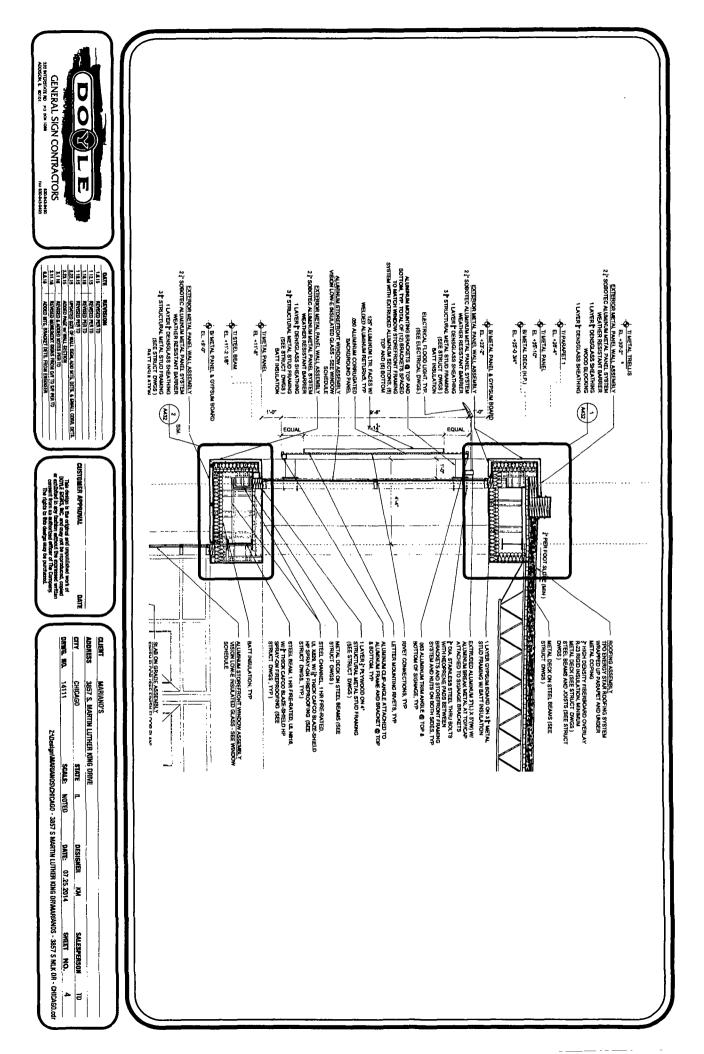


sent labello an

.''



•,



.