

## City of Chicago

## Office of the City Clerk Document Tracking Sheet



O2016-4810

Meeting Date:

Sponsor(s):

Type:

Title:

Committee(s) Assignment:

6/22/2016

Misc. Transmittal

Ordinance

Zoning Reclassification Map No. 11-H at 2244 W Irving Park Rd - App No. 18884T1 Committee on Zoning, Landmarks and Building Standards

#### **ORDINANCE**

# 18884 TI INTRO. DATE: 900E 22,2016

1

BE IT ORDAINED BY THE CITY COUNCIL OF THE CITY OF CHICAGO:

SECTION 1. Title 17 of the Municipal Code of Chicago, the Chicago Zoning Ordinance, is hereby

amended by changing all of the B1-1 Neighborhood Shopping District symbols and indications as shown on

Map No. 11-H in the area bounded by

The east-west public alley north of and parallel to West Irving Park Road; A line 139.40 feet west of and parallel to North Bell Avenue; West Irving Park Road; A Line 164.40 feet west of and parallel to North Bell Avenue;

to those of a B1-3 Neighborhood Shopping District

SECTION 2. This ordinance shall be in force and effect from and after its passage and due publication.

Common Address of Property: 2244 West Irving Park Road

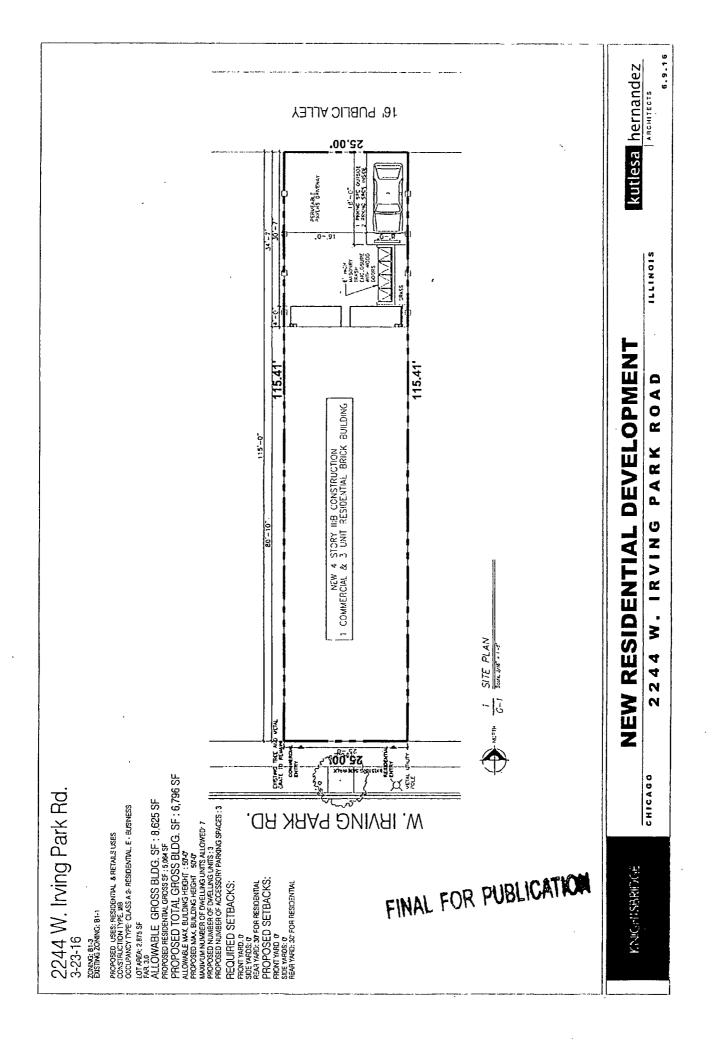
# PROJECT NARRATIVE TYPE 1 ZONING AMENDMENT 2244 WEST IRVING PARK ROAD


**B1-3** Neighborhood Shopping District

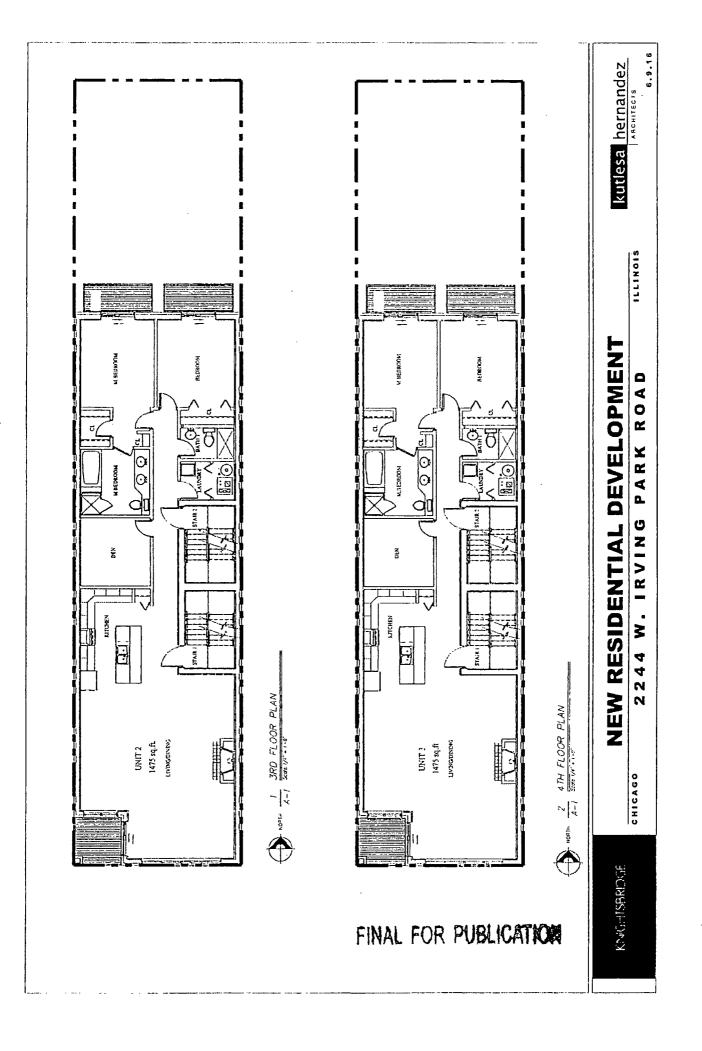
The applicant is requesting a zoning amendment from a B1-1 Neighborhood Shopping District to a B1-3 Neighborhood Shopping District for the proposed 4 story mixed use building with retail on the ground floor and dwelling units on floors 2 through 4 for a total of 3 dwelling units with 3 parking spaces.

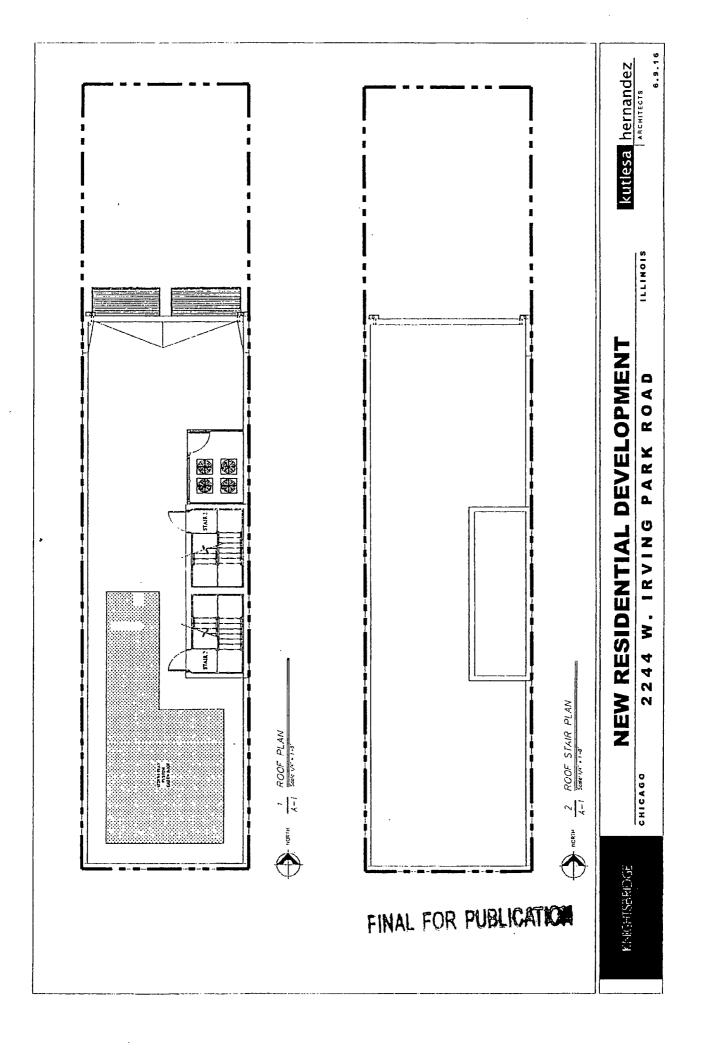
Lot Area	2,885.25 square feet
Parking	3 Spaces
Front Setback	0 feet
Rear Yard	30 feet 7 inches
East Setback	0 feet
West Setback	0 feet
FAR	2.4
MLA	961
Building Square Footage	6,796 square feet
Building Height	46 feet 5 inches


### FINAL FOR PUBLICATION











`

 $\sim$