

City of Chicago



SO2016-4759

Office of the City Clerk

Document Tracking Sheet

Meeting Date:

6/22/2016

Sponsor(s):

Misc. Transmittal

Type:

Ordinance

Title:

Zoning Reclassification Map No. 7-H at 2331-2333 W

Montana St - App No. 18841T1

Committee(s) Assignment:

Committee on Zoning, Landmarks and Building Standards

#1884/TI 120 DATE JUDE 22, 2016

ORDINANCE

BE IT ORDAINED BY THE CITY COUNCIL OF THE CITY OF CHICAGO:

SECTION 1. Title 17 of the Municipal Code of Chicago, the Chicago Zoning Ordinance, is hereby amended by changing all of the M1-2, Limited Manufacturing/Business Park District, as shown on Map 7-H in the area bounded by:

West Montana Street; a perpendicular line to West Montana Street that is 267 feet east of and parallel to North Western Avenue; the public alley south of and parallel to West Montana Street; a perpendicular line to West Montana Street that is 315 feet east of and parallel to North Western Avenue,

to those of RT-4 Residential Two-Flat, Townhome and Multi-Family District.

SECTION 2. This ordinance takes effect after its passage and approval.

Common Address of Property: 2331-33 West Montana Street, Chicago, Illinois

SUBSTITUTE NARRATIVE DESCRIPTION AND PLANS

FOR THE PROPOSED REZONING AT 2331 WEST MONTANA STREET AND 2333 WEST MONTANA STREET

The Application to change zoning for 2331 and 2333 West Montana Street from M1-2 to RT-4 Residential Two-Flat, Townhome and Multi- Family District. The Applicant intends to construct a single-family home with a garage at 2331 West Montana Street. The footprint of the new home will be 19 feet by 55 feet 5 inches, the height will be 38 feet in size, as defined by code. As for 2333 West Montana, the Applicant intends to rehab the property and erect an addition in the rear of the Property, which is 18 feet 6 inches by 12 feet 7 inches in size. There will be no change in the existing building height.

2331 WEST MONTANA STREET

LOT AREA: 2,400 SQUARE FEET

FLOOR AREA RATIO: 1.11

BUILDING AREA: 2,645 SQUARE FEET

DENSITY, LOT AREA per DWELLING UNIT: 2,645 SQUARE FEET

OFF-STREET PARKING: THERE WILL BE A TWO CAR GARAGE LOCATED IN THE REAR OF THE

PROPERTY ASSESSABLE BY THE PUBLIC ALLEY

FRONT SETBACK: 12FEET

REAR SETBACK: 32 FEET 7 INCHES

SIDE SETBACK: 2 FEET 8 INCHES (EAST) AND 2 FEET 8 INCHES (WEST)

REAR YARD OPEN SPACE: 263 SQUARE FEET

BUILDING HEIGHT: 38 FEET

2333 WEST MONTANA STREET

LOT AREA: 2,400 SQUARE FEET

FLOOR AREA RATIO: 1.06

BUILDING AREA: 2,546 SQUARE FEET

DENSITY, LOT AREA per DWELLING UNIT: 2,546 SQUARE FEET

OFF-STREET PARKING: THERE WILL BE A TWO CAR GARAGE LOCATED IN THE REAR OF THE

PROPERTY ASSESSABLE BY THE PUBLIC ALLEY

EXISTING FRONT SETBACK: 8 FEET 3-1/4 INCHES

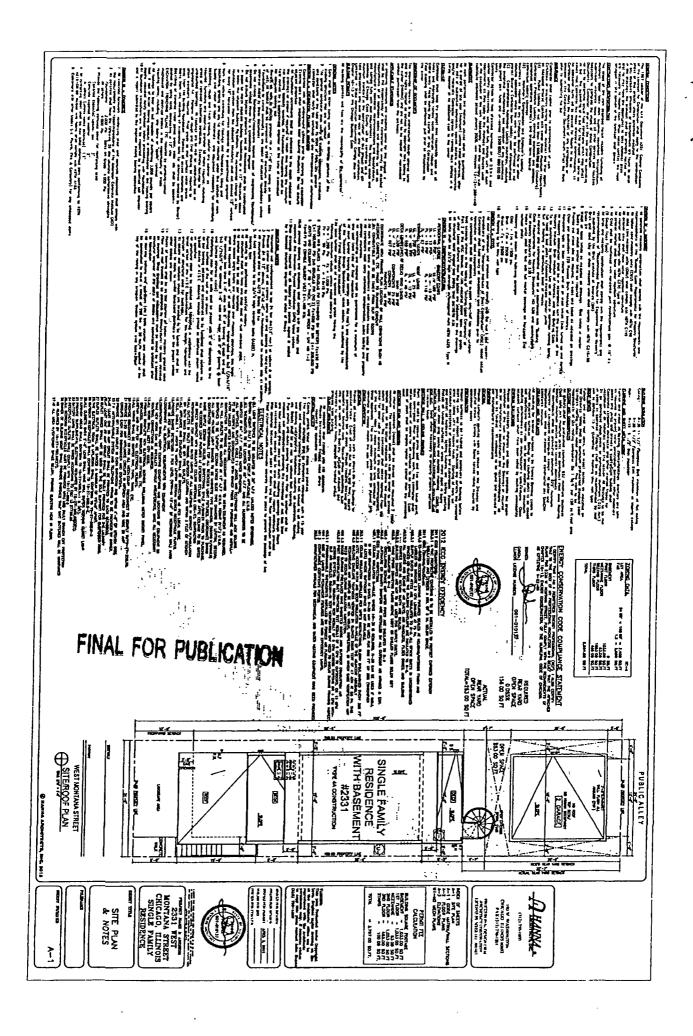
EXISTING REAR SETBACK: 30 FEET 1 INCHES


EXISTING SIDE SETBACK: 1-1/2 INCHES (WEST) AND 8-1/12 (EAST)

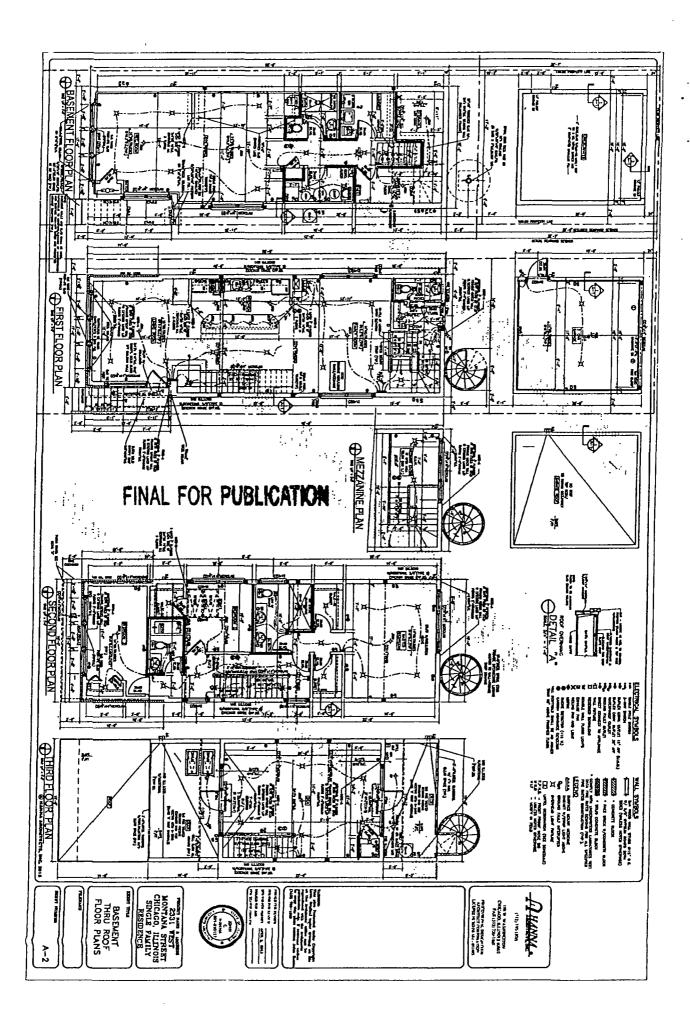
REAR YARD OPEN SPACE: 205 SQUARE FEET

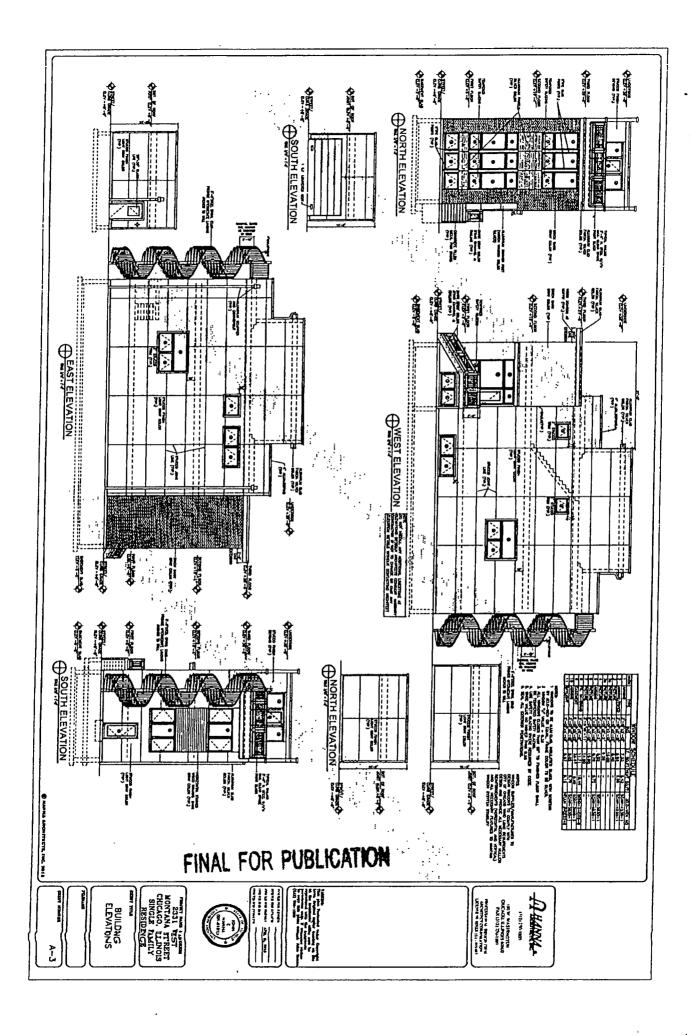
BUILDING HEIGHT: 28 FEET 4 INCHES

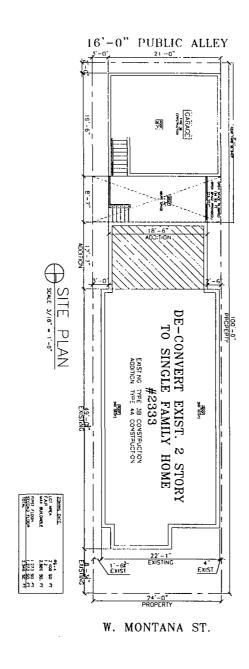
FINAL FOR PUBLICATION











FINAL FOR PUBLICATION

© HANNA ARCHITECTS, INC. 2016 A-1 C

SITE PLAN

PROTECT NAME ADDRESS
2333 WEST
ANOTANA STREET
CHICAGO, ILLINOIS
SINGLE FAMILY
RESIDENCE









A HANNA. CHICAN MARINE TO THE CONTROL OF THE

