

## City of Chicago

### Office of the City Clerk

### **Document Tracking Sheet**



Or2016-659

Meeting Date:

Sponsor(s):

Type:

Title:

**Committee(s) Assignment:** 

11/16/2016

Waguespack (32)

Order

Issuance of permits for sign(s)/signboard(s) at 1831 N Western Ave Committee on Zoning, Landmarks and Building Standards

.

Committee on Zoning, Landmarks, and Building Standards

ORDERED, That the Commissioner of the Building Department is hereby directed to issue a sign permit to:

James A. Lopez 3609 W. North Ave. Chicago, IL 60647

For the erection of a sign / signboard over twenty-four (24) feet in height and / or over one hundred (100) square feet (in area of one face) at:

Delgado's Auto Service 1831 N. Western Chicago, IL 60647

With the following Dimensions, height, and square foot area:

Dimensions: Length: <u>27 feet and 9 inches</u>; Height <u>5 feet and 6 inches</u> Height Above Grade / Roof to top of Sign: <u>11 feet and 6 inches</u> Total Square Foot Area: <u>153 Square Feet</u> Elevation: <u>West</u> Permit #100657949

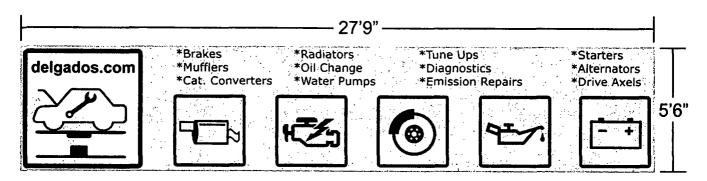
Such signs shall comply with all provisions of Title 17 of the Chicago Zoning Ordinance and all other applicable provisions of the Municipal Code of the City of Chicago governing the construction and maintenance of outdoor signs, sign boards, and structures.

Stoffell hquespack

Alderman, 32<sup>nd</sup> Ward




## Delgado's Auto Service Inc. 2615 W North Ave, Chicago, IL 60647 (773)235-5400



## HEIGHT ABOVE GRADE: 5 FT 6 IN SIGN DEPTH: 1-1/4 IN

**GRAPHIC RENDERING** 



SUPPLEMENTAL APPLICANT

This Supplemental Application must be completed and submitted along with the Sign Permit Application. All fields must be completed. If a field is not applicable you must answer "n/a" in the field.

BUILDI * * *	NT OF NGS *	CITY OF CHI	CAGO PPLICATION PERMIT)
Application Number: 10065	57949 Date of Ap	plication: <u>6/30/16</u>	
Address of property where sl	gn will be erected: <u>18</u>	31 N WESTERN AVE	· <u>····································</u>
Does property have multiple	addresses? 🛛 Yes 📋 No		
lf yes, please list all addr	esses: <u>1831-183</u>	35 N WESTERN AVE	
Is this building vacant?	s 🖾 No.		
If yes, is it registered und	er the Vacant Building Ordi	nance? Registration #	
	Sect	ion 1 - Applicant	
Applicant is the Owner (of th		and a second	ವರ ಸಹಿತಿದೆ - ಅಗಿತಿ ಕಲುಕರ್ಷಿ, ಭಾಗಿ ಕಾರ್ಯಗಳ ಸಂಪರ್ಧಿಸಿದರೆ ಕೊಡೆದರುವ ಕಲ್ಲಿದ್ದಿ ಹೆಚ್ಚಾಗ ಮಾಡಲಿಗಳು ಕನ್ನ
Name of Owner of Real Prope	ertv:		
			•
		Address:	
-	·· ·	Email:	
	Sectio	on 2 - Contractors	
Payer Company of Annual Ins		te en en en la fille a lla decenierador en altre de la fille de la decenierador de filles	, and had to have been to be the second of the second here is the second here is a second here is a second here I have the second sec
Name of Contact of Paye	r Company: DELGADO	'S AUTO SERVICE INC	(SILVINO DELGADO)
Name of Payer Company:	DELGADO'S AUTO SE	ERVICE INC. Address: 183	1 N WESTERN, CHILAGO IL
Phone #: (773) 510 -	<u>3355</u> Mobile #:	Email: sdelge	ido 504 Qgmail.com
		· · · · · · · · · · · · · · · · · · ·	Ų.
Address:		Licens	e#
Phone #:	Mobile #:	Email:	
Website:		·	
Sign Erector: JAMES A	LOPE2		
			···
Address: 3609 W 1	VORTH AVE , CHEC	AGO. IL 60647	
Phone #: <u>(312)493-5</u>	57:18 Mobile #:	Email:	
		······	
Picture or rendering must be	attached depicting sign	placement with before and after (	New. Section 2 continues on next page

CITY OF CHICAGO SIGN PERMIT APPLICATION CONTINUED
Expediter: MARIO CERVANTES
Address: <u>3609 W NORTH AVE</u> License #:
Phone #: (773) 430-9380 Mobile #: Email:
Website:
Section 3 - Sign and Structure Details
(Rease check all that apply)
Sign Category:
On-Premise (Business ID): D Dynamic Ø Static
Business License # of Tenant Business:
Off-Premise (Advertising):  Dynamic,  Static
Temporary: 🔲 Special Event: 🗐
Sign will read (Please provide a description, picture and stop drawing):
Type of sign (Mark all that apply):
🖸 Awning 🔲 Canopy 🔲 Freestanding 💭 Marquee 🗇 Projecting 🗇 Dynamic Image Display
Wall      Painted      Cabinet/Frame      Vinyl      Projected image      Flashing
🗖 High Rise Building 🗖 Hotel/Hospitals 🗖 Other buildings:
What is the dimension of the wall on which the sign will be installed? $40' \times 15'6''$
Where is sign or sign structure mounted? $\Box$ Inside the building $\boxtimes$ Outside the building Is the sign or sign structure attached to a building or wall?: $\boxtimes$ Yes $\Box$ No If yes, which wall of building? N E S $\bigotimes$ Is this a freestanding sign? $\Box$ Yes $\boxtimes$ No Location of sign on lot: N E S W Which direction does sign copy face? N E S $\bigotimes$
Does any portion of the sign, sign structure or attachments cover, obscure or obstruct an existing window in a residential unit whether occupied or not?  Yes 🛛 No
Does any portion of the sign, sign structure, or attachments extend on or over the public way? 🛛 Yes 🗔 No
If yes, what is the public way use permit number?
Sign Panels: Back to back within 30 degrees of parallel 🔯 Yes: 🗆 No
Number of Faces:
Sign Support Structure:  Pole  Roof  Ground  Building  Windows  Other:
Does any portion of the sign or sign structure extend 24 inches above the roof line as defined in 17-17-02149 of the Municipal Code of Chicago?  Yes D.No
Picture or rendering must be attached depicting sign placement with before and after view.
Section 3 continues on next page

.

## CITY OF CHICAGO SIGN PERMIT APPLICATION CONTINUED

#### Section 3 continued

Dimensions of Sign Structure (i.e. cabinet, frame, awning, canopy)
Length: <u>27</u> Feet <u>9</u> inches Height: <u>5</u> Feet <u>6</u> inches Depth: Feet <u>1/4</u> inches
Area: <u>/53</u> Sq Ft. Weight <u>40</u> lbs.
Shape of Sign: <u>REGULAR</u>
Sign Height above Grade:
From Grade to Bottom of sign or sign structure, whichever is lowest: 5.5 Ft.
From Grade to Top of sign or sign structure, whichever is highest <u>11</u> FL
Is City Council Order required?* 🖾 Yes 🗖 No
*All signs in excess of 100 Square Feet in area OR in excess of 24 feet above grade require a City Council Order pursuant to Section 13-20-680 of the Municipal Code of Chicago
Dimension of Sign Elements pursuant to Section 17-12-0601 of the Chicago Zoning Ordinance:
Length: <u>27</u> Feet <u>9</u> Inches Height <u>5</u> Feet <u>6</u> inches Area: <u>153</u> Sq FL
Electrical Contractor will install: Feeders: 🗆 Yes 🖾 No Customer Leads: 🗆 Yes 🖾 No
Number of Lamps: Total Wattage: Type of Lamp:
Number of Ballast/Transformers: Input of Transformers:
Type of Switch: Location of Switch:
Static 🛛 Yes 🖸 No
Illuminated: 🗆 Yes 🖾 No
If yes - External Internal
Dynamic Image Display:  Yes No (An affidavit of compliance is required for all dynamic image display signs pursuant to Section 13-20-675(d)(2) of the Municipal Code of Chicago.)
Max Nits Max Foot Candles Message Time (Screen Hold):seconds
Self Dimming Capability: Ses INO
What is the total of the sign face area devoted to dynamic image display? Sq Ft.
Section 4 - Zoning Information
Zoning District or Planned Development #:
Is sign located in a special sign district?  Yes  No
If yes: 🗇 Michigan Avenue Comdor 🗇 Oak Street Comdor 🗇 State Street/Wabash Avenue Comdor
Total Street frontage of Zoning Lot:(FL)
Total Area of new sign: <u>/53</u> (Sq FL) Gross Area of all proposed signs: <u>200</u> (Sq FL)
Total Area of all existing signs on Zoning Lot (Sq`FL)
Picture or rendering must be attached depicting sign placement with before and after view.
Section 4 continues on next page
!

Distance from outer edge of sign or situature to curb line:	CITY OF C	HICAGO SIGN PERMIT APPLICATION CONTINUED
Distance from inner edge of sign or sign structure to curb line:15(FL) Distance from: Public Park 10 acres or more:(FL) Public Park 2 acres or more:(FL) Expressive or full Road:(FL) Residential building in a D district:(FL) Residential building in a D district:(FL) Waterways:(FL) Desc the proposed sign, change, after or replace an existing sign? □ Ves I No If yes, were permits issued for the sign being replaced, changed or aftered? □ Ves I No If yes, please list each permit number and date each permit was issued: Permit Number:Date issued:		
Distance from:		
Public, Park 10 acres or more:		sign structure to curb line: (FL)
Public Park 2 acres or more:		
Expressivey or Toll Road:		
Lake Shore Drive:	1	
Michigan Avenue (Oak St to Roosevelt Rd.):		
Residential District:       (Pt.)         Residential building in a D district:       (Pt.)         Existing off-premise/advertising signs on same side of street?       Yes       No         In a B or C District:       (Pt.)         in a D or M District:       (Pt.)         Waterways:       (Pt.)         Section 5Sign Permit History         Does the proposed sign, change, alter or replace an existing sign?       Yes       No         If yes, were permits issued for the sign being replaced, changed or altered?       Yes       No         If yes, were permits issued for the sign being replaced, changed or altered?       Yes       No         If yes, please list each permit number and date each permit was issued:       Permit Number:       Date issued:         Permit Number:       Date issued:       Permit Number:       Date issued:         Permit Number:       Date issued:       No       No         Does the proposed sign change a static sign to a dynamic image display sign?       Yes       No         Does the proposed sign change an on-premise sign to an off-premise/advertising sign?       Yes       No         Does the proposed sign change an on-premise sign to an off-premise/advertising sign?       Yes       No         Does the proposed sign change an on-premise sign to an off-premise/advertising sign?       Yes       N		
Residential building in a D district:		
Existing off-premise/advertising signs on same side of street? □ Yes □ No         In a B or C District:       (Ft.)         In a D or M District:       (Ft.)         Waterways:       (Ft.)         Section 5 - Sign Permit History         Does the proposed sign, change, after or replace an existing sign? □ Yes Ø No         if yes, were permits issued for the sign being replaced, changed or altered? □ Yes □ No         if yes, please list each permit number and date each permit was issued:         Permit Number:       Date issued:         Does the proposed sign change or alter the square footage or the height of the sign or sign structure? □ Yes □ No         Does the proposed sign change an on-premise sign to an off-premise/advertising sign? □ Yes □ No         Does the proposed sign change on alter the square footage or the height of the sign or sign structure? □ Yes □ No         Section 6 - Attrestation and Signatures         We, the undersigned, under penalty of perjury, do hereby affirm and altest that the above information is true, complete, and correct and acknowledge that incorrect information is grounds to revoke or rescind a permit.	ļ · · · ·	
In a B or C District:	-	
In a D or M District:	- h	
Section 5 - Sign Permit History         Does the proposed sign, change, after or replace an existing sign? [] Yes [S] No         If yes, were permits issued for the sign being replaced, changed or aftered? [] Yes [] No         If yes, please list each permit number and date each permit was issued:         Permit Number:	1	
Does the proposed sign, change, alter or replace an existing sign? [] Yes [] No         If yes, were permits issued for the sign being replaced, changed or altered? [] Yes [] No         If yes, please list each permit number and date each permit was issued:         Permit Number:	Waterways:	(fi:)
If yes, were permits issued for the sign being replaced, changed or altered? \vert Yes \vert No If yes, please list each permit number and date each permit was issued: Permit Number: Date issued: Permit Number: Date issued: Permit Number: Date issued: Dete issued: Permit Number: Date issued: Does the proposed sign change a static sign to a dynamic image display sign? \vert Yes \vert No Does the proposed sign change or alter the square footage or the height of the sign or sign structure? \vert Yes \vert No Does the proposed sign change an on-premise sign to an off-premise/advertising sign? \vert Yes \vert No Does the proposed sign change an on-premise sign to an off-premise/advertising sign? \vert Yes \vert No Does the proposed sign change an on-premise sign to an off-premise/advertising sign? \vert Yes \vert No Does the proposed sign change an on-premise sign to an off-premise/advertising sign? \vert Yes \vert No Does the proposed sign change an on-premise sign to an off-premise/advertising sign? \vert Yes \vert No Does the proposed sign change an on-premise sign to an off-premise/advertising sign? \vert Yes \vert No Does the proposed sign change an on-premise sign to an off-premise/advertising sign? \vert Yes \vert No Section 6 - Attestation and Signatures We, the undersigned, under penalty of perjury, do hereby affirm and attest that the above information is true, complete, and correct and acknowledge that incorrect information is grounds to revoke or rescind a permit. Owner of Real Property: Date Expeditive: Date		Section 5 - Sign Permit History
If yes, please list each permit number and date each permit was issued:          Permit Number:	Does the proposed sign, change, alte	r or replace an existing sign?  Yes Ø No
Permit Number:	If yes, were permits issued for the	sign being replaced, changed or altered? 🗖 Yes 🖾 No
Permit Number:	If yes, please list each permit nur	nber and date each permit was issued:
Permit Number:	Permit Number:	Date issued:
Permit Number:		
Permit Number:       Date issued:         Does the proposed sign change a static sign to a dynamic image display sign?       Yes       No         Does the proposed sign change or alter the square footage or the height of the sign or sign structure?       Yes       No         Does the proposed sign change an on-premise sign to an off-premise/advertising sign?       Yes       No         Section 6 - Attestation and Signatures         We, the undersigned, under penalty of perjury, do hereby affirm and attest that the above information is true, complete, and correct and acknowledge that incorrect information is grounds to revoke or rescind a permit.         Owner of Real Property:		
Does the proposed sign change a static sign to a dynamic image display sign? Does the proposed sign change or alter the square footage or the height of the sign or sign structure? Does the proposed sign change an on-premise sign to an off-premise/advertising sign? Section 6 - Attestation and Signatures We, the undersigned, under penalty of perjury, do hereby affirm and attest that the above information is true, complete, and correct and acknowledge that incorrect information is grounds to revoke or rescind a permit. Owner of Real Property:	1	
Does the proposed sign change or alter the square footage or the height of the sign or sign structure? Yes No Does the proposed sign change an on-premise sign to an off-premise/advertising sign? Yes No Section 6 - Attestation and Signatures We, the undersigned, under penalty of perjury, do hereby affirm and attest that the above information is true, complete, and correct and acknowledge that incorrect information is grounds to revoke or rescind a permit. Owner of Real Property: Date Lessee of Real Property: Date Expeditor: Date Supervising Electrician: Date		
Does the proposed sign change an on-premise sign to an off-premise/advertising sign? [] Yes [] No Section 6 - Attestation and Signatures We, the undersigned, under penalty of perjury, do hereby affirm and attest that the above information is true, complete, and correct and acknowledge that incorrect information is grounds to revoke or rescind a permit. Owner of Real Property: Date Lessee of Real Property: Date Expeditor: Date Supervising Electrician: Date		
We, the undersigned, under penalty of perjury, do hereby affirm and attest that the above information is true, complete, and correct and acknowledge that incorrect information is grounds to revoke or rescind a permit. Owner of Real Property: Date Lessee of Real Property: Date Expeditor: Date Supervising Electrician: Date		
We, the undersigned, under penalty of perjury, do hereby affirm and attest that the above information is true, complete, and correct and acknowledge that incorrect information is grounds to revoke or rescind a permit. Owner of Real Property: Date Lessee of Real Property: Date Expeditor: Date Supervising Electrician: Date		ection 6 - Attestation and Signatures
Lessee of Real Property: Date Expediter: Date Supervising Electrician: Date	We, the undersigned, under penalty of p	erjury, do hereby affirm and attest that the above information is true, complete, and correct and
Expediter: Date Supervising Electrician: Date	Owner of Real Property:	Date
Supervising Electrician: Date	Lessee of Real Property:	Date
Supervising Electrician: Date	Expeditor:	Date
	Supervising Electrician:	
	Sign Erector:	Date
Electure or rendering must be attached depicting sign placement with before and after view.		
		an an a mandana and a shink 5 man a second part of the second second second second second second second second

CITY OF CHICAGO SIGN PERMIT APPLICATION CONTINUED

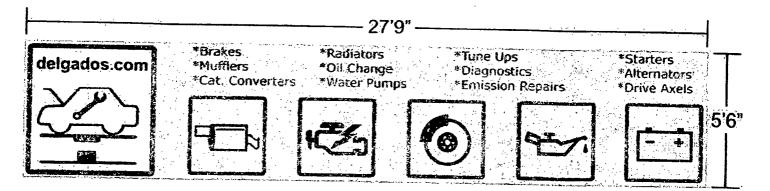
:	For Office Use	•••••••••
ZO	NING	PUBLIC WAY
1		
:		
:		
¥		
Review Fee:		
	Total Fee: \$	
ZOHING NEVIEW LEE. P		

City of Chicago Mayor Rahm Emanuel




Department of Buildings Felicia Davis, Commissioner

# Delgado's Auto Service Inc. 2615 W North Ave, Chicago, IL 60647 (773)235-5400



# HEIGHT ABOVE GRADE: 5 FT 6 IN SIGN DEPTH: 1-1/4 IN

## **GRAPHIC RENDERING**



						LD	Ņ	55	
	Sign Permit Application								
APPROVAL NUMBER	APPLICATION NUMBER 100657949	ANNUAL FEE	w	ORK CODE		DRAWI ATTACI		YES NO	
DATE OF APPLICATION	06/30/2016		TYPE OF SIGN	FLAT O	R BOX	<u></u>			
ADDRESS OF SIGN 1831 N WESTERN AV	/E, 60647-		LENGTH	ғт 27	и 9	HEIGHT	ft 5	in. 6	
BUILDING	ORIGINAL PERMIT NUMBER		AREA SQ FT 153 WEIGHT			LBS 40			
TYPE OF PERMIT NEW CONS	STRUCTION (SIGN)		SIGN HEIGHT ABOV	E GRADE/ROOF				FT 6	
PAYER OF ANNUAL INSPECTION DELGADO, SILVINO									
1831 N WESTERN AVE			SHAPE OF SIGN REGULAR SIGN WILL READ DELGADOS.COM						
SIGN MANUFACTURER			NO OF LAMPS TOTAL WATTAGE						
JAMES A LOPEZ			NO OF LAMPS TOTAL WATTAGE						
ADDRESS WHERE SIGN CAN BE SEEN I	ADDRESS WHERE SIGN CAN BE SEEN PRIOR TO ERECTION TYPE OF LAMP								
TICKET NUMBER REINSPECTION CONTROL NUMBER			NO OF BALLAST/TRANSFORMERS INPUT OF TRANSFORMERS				5		
0 TYPE OF SUPPORT FOR SIGN BUILDING CONTRACTOR WILL INSTALL N FEEDERS CUSTOMER LEADS									
SIGN BOARD SUPPORT MEMBERS NONE TYPE OF SWITCH									
ANNUAL FEE			LOCATION OF SWITCH	<del></del>				<u> </u>	
CONSTRUCTION FEE 1017 B FEE TOTAL FEE	400.00	# for Zoning	SIGN LOCATION INSTALL 27'9" X 5'6" FLAT SIGN ON WEST WALL OF BUILDING						
AMOUNT PAID BALANCE DUE	200.00 Check	# for DCAP							

The undersigned certify that the statements in this application are true and correct and that all work done under the proposed permit will conform to the requirements of the Chicago Municipal Code

	REG. NO	BOND NO	REG. NO N94163
ELECT CONTR		SIGN ERECTOR JAMES A LOPEZ	SIGNER
ADDRESS		ADDRESS 3609 W NORTH AVE CHICAGO IL, 60647	
SUPERVISOR SIGNATURE		SIGNATURE	

The permit issued on this application will authorize only signs here applied for If other signs are to be erected they must be covered by additional permits

City of Chicago Rahm Emanuel, Mayor



Department of Buildings

Judith Frydland, Commissioner

TYPE OF BUSINESS	SIGN BOND REQUIRED?	s		
OTHER         Other:         AUTO REPAIR SHO           Name:         DELGADO'S AUTO SERVICE INC.	COUNCIL ORDER REQUIRED X YES			
LIC #: Renewal Date: 02/15/2017	IS SPECIAL PERMISSION REQUIRED FROM CHIE	F ELECTRICAL		
Projects Over:	YES			
N Private Property	IF YES, ATTACH LETTER OF REQUEST			
Y     Public Way     Grant Permit #:     1123212		<u> </u>		
Planned Development/Manufacturing       PMD/PD#:         Zoning District:       M1         Other:	TIME STAMP			
TYPE OF SIGN:				
X BUSINESS     FLASHING				
TOTAL STREET FRONTAGE OF LOT (IN FEET) 102				
TOTAL AREA OF NEW SIGN (SQ.FT.) 153				
TOTAL AREA OF ALL SIGNS ON LOT (SQ.FT) 200				
HEIGHT OF SIGN ABOVE GRADE (TO TOP) 11ft 6in				
DISTANCE OF CURB LINE OUTER EDGE (ft) 15	SIGN CLERK	APPROVED FOR PERMIT		
DISTANCE OF STRUCTURE INNER EDGE (ft) 15		¢		
DISTANCE FROM (ft):	REMARKS			
A. PUBLIC PARK (OVER 10 ACRES)				
B. EXPRESSWAY (IF LESS THAN 1,000 FT.)				
C. RESIDENCE DISTRICT (ADVERTISING SIGNS ONLY)				
IF REPLACEMENT SIGN OR CHANGE OF FACE. WHAT DOES THE EXISTING SIGN READ?				
Original Payee:				
Landmark Hold: Status:				
ZONING (OFFICE USE ONLY)				

•/