

City of Chicago

Office of the City Clerk

Document Tracking Sheet



Or2016-689

Meeting Date:

Sponsor(s):

Type:

Title:

Committee(s) Assignment:

12/14/2016

Waguespack (32)

Order

Issuance of permits for sign(s)/signboard(s) at 2425 N Ashland Ave Committee on Zoning, Landmarks and Building Standards Committee on Zoning, Landmarks, and Building Standards

ORDERED, That the Commissioner of the Building Department is hereby directed to issue a sign permit to:

First Ad Comm 2425 N. Ashland Chicago, IL 60647

For the erection of a sign / signboard over twenty-four (24) feet in height and / or over one hundred (100) square feet (in area of one face) at:

Big City Bikes 2425 N. Ashland Chicago, IL 60614

With the following Dimensions, height, and square foot area:

Dimensions: Length: <u>28 feet</u>; Height <u>4 feet</u> Height Above Grade / Roof to top of Sign: <u>12 feet</u> Total Square Foot Area: <u>112 Square Feet</u> Elevation: <u>West</u> Permit #

Such signs shall comply with all provisions of Title 17 of the Chicago Zoning Ordinance and all other applicable provisions of the Municipal Code of the City of Chicago governing the construction and maintenance of outdoor signs, sign boards, and structures.

Alderman, 32nd Ward

	CITY (IEAI7					
DEPAREMENT OF BUIEDINGS									
	Sign Permit Application								
APPROVAL NUMBER PERMIT NUMBER AN		ANNUAL	FEE	WORK	WORK CODE				
CONTRACTOR WILL FILL OUT BLANKS BELOW									
DATE OF APPLICATION 12 2 2 0 0 0 PROJECTING OVER 3 ROOF ADDRESS OF SIGN (NUMBER, DIRECTION AND STREET NAME)							·		
ADDRESS OF		and street hal	ME)			PROJECTING (2) FLAT (4) SIGNBOARD (5) OVER PRIVATE PROPERTY (4) SIGNBOARD			
BUILDING		ORIGINAL PERI	MIT NUMBE	R	LENG		IN.	HEIGHT	FT. IN.
TYPE	NEW SIGN	CHANGE OF FACE	(4) RI	PAIR		28			<u>+</u>
PERMIT		AL 3 REHANG	(5) RE	MODEL	.AR	11	9. FT. 2		LBS.
	NNUAL INSPECTION I	ate 1	ı		GRADE/				8 ^{FT.}
ADDRESS 2425	N ASH	and	· · · ·		BIGN WILL REA	/		0	<
the second se	160		_600	j4 <u>,</u> -	SIGN WILL READ: BIG CITY BIKES 773 906 5311				
SIGN MANUF	Ad Com		۱ 		NO. OF LAMPS NIA TOTAL WATTAGE NA				
ADDRESS WH	dentarian harman atau a	EEN PRIOR TO ERECTION	00625	5.	1		т	3 NEON	-
TICKET NUME	BER FOR	M # REINSPECTION C			FLUORESCENT OTHER NO. OF BALLASTS/TRANSFORMERS V 1 1 0				
TYPE OF	1 BEAM	3 POLE				F TRANSFORMER	1	VIA	
SUPPORT FOR SIGN	(2) CANOPY		· —			EDERS BE	N) [A () YES	dua
SIGN BOARD		~~~~~~~~~~~~~~~~~~~~~~~~~~~~~~~~~~~~~~~	TEEL		: X.	ED BY YOU?	ADE		ØNO
L	······	<u> </u>		I		TOMER'S LEAD B	Y YOU?	O YES	Ø NO.
ANNUAL FEE	······	· · · · · · · · · · · · · · · · · · ·		······································	YPE OF SWITC	NIAC			L
CONSTRUCTION	N,FEE				OCATION OF S	NAC			
TOTAL FEE				·	1425		Shland		
					chicage) IL			,
The unders	Igned certify that t	he statements in this e	pplication	are true and corr	ect and that a	ali workidone u	nder the propos	ed permit will	conform to the
	ſ	REG NO	Requiren	ients of the Chica	go Municipal. BOND NO. /	Code.	REG. N		
ELEC. CON	TR. NIA	NIA			SIGN ERECTOR	JUL 706	Adl	OM M	102
ADDRESS	N	A			ADDRESS	3744 1	<u></u>	rence	60625
SUPERVISOR SIGNATURE: NA					SIGNATURE				
The permit issued on this application will authorize only signs here applied for. If other signs are to be effected Key must be covered by additional permits.									
	. ,		• .	OVCHO	i.	* .			

Ň



•

ZONING INFORMATION	ELECTRICAL INSPECTION INFORMATION				
TYPE OF BUSINESS	SIGN BOND REQUIRED?				
Retail					
TYPE OF SIGN:					
TOTAL STREET FRONTAGE OF LOT (IN FEET)	IS SPECIAL PERMISSION REQUIRED FROM CHIEF ELECTRICAL INSPECTOR?				
3877 6IN					
TOTAL AREA OF NEW SIGN (SQ. FT)	IF YES, ATTACH LETTER REQUEST.				
112 SqF7	TIME STAMP				
TOTAL AREA OF ALL SIGNS ON LOT (SO. FT)					
1125957					
HEIGHT OF SIGN ABOVE GRADE (TO TOP)	****** -				
1274					
DISTANCE FROM CURB LINE OUTER EDGE 10 DISTANCE FROM STRUCTURE INNER EDGE 12	SIGN CLERK APPROVED FOR PERMIT				
DISTANCE FROM:	REMARKS				
A. PUBLIC PARK (OVER 10 ACRES)	74				
1.11A					
B. EXPRESSWAY (IF LESS THAN 1,000 FT.)					
IF REPLACEMENT SIGN OR CHANGE OF FACE, WHAT DOES EXISTING SIGN READ	7				
ZONING (OFFICE USE ONLY)					
· · ·					

DI	EPARTMENT OF ZON SIG	OF CHICAGO NING AND LAND US IN SITE PLAN IUST BE COMPLETED AND		· · · · · · · · · · · · · · · · · · ·	
Site Address: 2425	N ASHLAN	JD	of	applications	
Sign Company: FIRS	AD COMI	Rep Name	· Lea Zafiriae	US	
Phone (773) 247 -	607 ext	_(Below: Building, streets North	s and location of sign on lot	or structure)	
			· · · · · · · · · · · · · · · · · · ·		
West				East	
SIGN USE: Bus. ID (On-premise) Business Lice. # Advertising (Off-premise)	High Rise Build		SIGN CHARACTER Non- Illuminated Illuminated Changing Image Video Display Flashing	<u>XISTICS:</u>	
PERMIT TYPE: New Construction Change of Face Previous Permit # TOTAL SOUARE FOOT Square footage of this prop		ic Way 🛛	DISTANCE FROM: Curb Line: Expressway, Toll Roads or Major Route (n/a if over 1000 ft) Park (over 10 acres) Residential Zone		
Gross area of all proposed Area of all existing signs (not including proposed) of	l signs <u>112</u>		Existing Off-premise same side of street:	on	

.

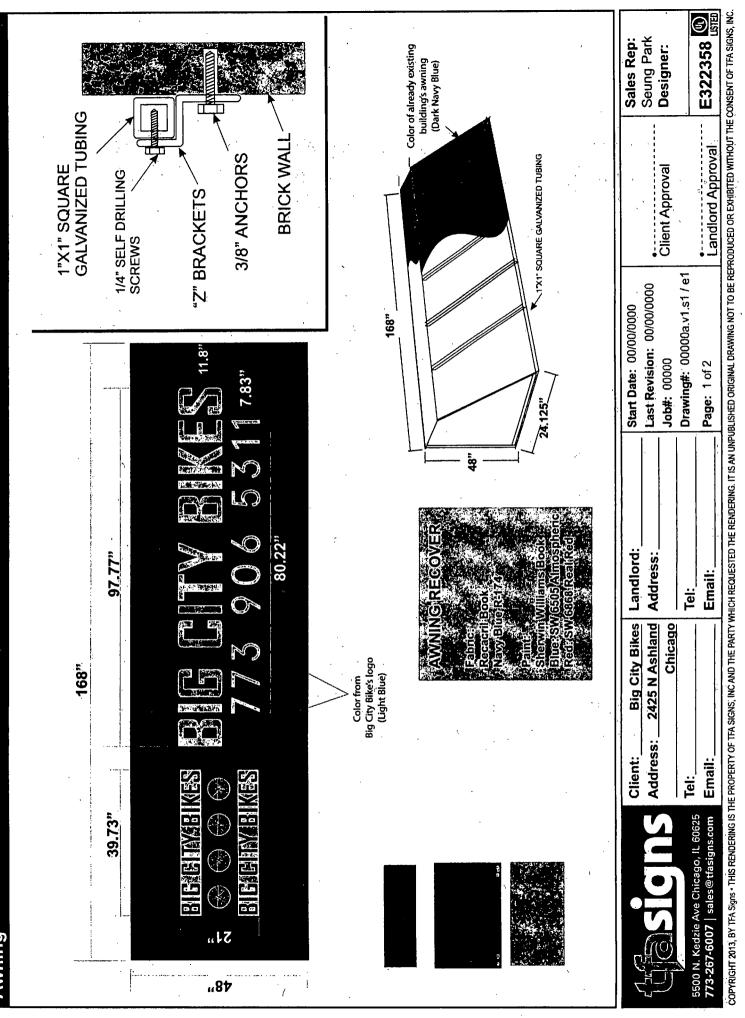
.

/


.

Ν


Zoning Map	Created on: 12/2/2016 4:22 P.M.				
Cur 4/25021 NU 1/25001 RT 1/7	25001 C 1374 2500 C 1 RM-5				
122350 122350 122350 122350 122350 122350 122350 122350 122350 122350 122350 122350 122350 122350 122350 122350 122350 122350 122350 122350 122350 122350 122350 122350 122350 122350 122350 122350 122350 122350 122350 122350 122350 122350 122350 122350 122350 122350 122350 122350					
1777 17777 1777 <t< th=""><th>2355- MONTANA-ST 1559 7 1937-211 7 1937-211</th></t<>	2355- MONTANA-ST 1559 7 1937-211 7 1937-211				
POS-2 CGT2					
FULLERTO FULLERTO M22-2 Zoning data reflects all ordinances passed In the most recent City Council meeting Copyright (c) 2011 · City of Chieago					
Address 2425 N ASHLAND AVE					
Zoning Historic Preserva					
Business CHICAGO LANDM	dmarks Zoning Icon				
Residential Chicago Historic Survey - Building Survey - Building Planned Development Demolition-Delay	s subject to				
Planned Manufacturing Red	Streets				
Downtown Mixed	Forest Preserve				
Downtown:Residential	City Boundary				
Transportation Parks & Open Space Municipalit					
Zoning Boundaries	a used as a substitute for least appointing that at at the huminant tail or other				
Information provided on the City of Chicago web site should not be used as a substitute for legal, accounting, real estate, business, tax, or other professional advice. The City of Chicago assumes no liability for any damages or loss of any kind that might arise from the use of, misuse of, or the inability to use the City web site and-or the materials contained on the web site. The City of Chicago also assumes no liability for improper or incorrect, use of materials or information contained on its web site. All materials that appear on the City of Chicago web site are distributed and transmitted as is, without warranties of any kind, either express or implied, and subject to the terms and conditions stated in this disclaimer.					



Awning



Awning



Awning