

City of Chicago

Office of the City Clerk

Document Tracking Sheet



O2016-7307

Meeting Date:

Sponsor(s):

Type:

Title:

Committee(s) Assignment:

10/5/2016

Misc. Transmittal

Ordinance

Zoning Reclassification Map No. 13-L at 5338-5360 W Argyle Ave - App No. 18983T1 Committee on Zoning, Landmarks and Building Standards

#1898371 1~+ ~ Oft: Oct. 5, 20/6

BE IT ORDAINED BY THE CITY COUNCIL OF THE CITY OF CHICAGO:

.

SECTION 1 That the City Zoning Ordinance by amended by changing all the RS3 Residential Single Unit (Detached House) District symbols and indications as shown on Map No. 13-L in area bound by

THE PUBLIC ALLEY NEXT NORTH OF WEST ARGYLE AVENUE; A LINE 225 FEET EAST OF AND PARALLEL TO NORTH LONG AVENUE; WEST ARGYLE AVENUE; AND NORTH LONG AVENUE.

To those of a RM5 Residential Multi-Unit District, and a corresponding use district is hereby established in the area above described.

SECTION 2 The ordinance shall be in force and effect from and after its passage and due publication.

Address: 5338-60 West Argyle Street

ZONING AND DEVELOPMENT NARRATIVE IN SUPPORT OF AN APPLICATION FOR A TYPE I MAP AMENDMENT OF THE CITY OF CHICAGO ZONING MAP FOR THE PROPERTY COMMONLY KNOWN AS 5338-60 WEST ARGYLE STREET

Applicant seeks a Type I Map Amendment of the City of Chicago Zoning Map from the current RS 3 District to that of a RM 5 District for the property commonly known as 5338-60 West Argyle Street. The lots measure approximately 112.5 feet in width and 125.25 feet in depth resulting in a total per lot area of 14,090 square feet. Applicant seeks to improve the existing seven vacant lots and two lots improved with a two family buildings (to be demolished) with two, 24 residential dwelling unit, four story buildings with ground floor parking. Applicant will apply for setback reduction Variances if they are necessary.

The following is a list of the proposed dimensions of the development:

BUILDING A

Density:	24 residential dwelling units
Lot Area Per Unit:	587
Off Street Parking:	24 spaces
Height:	37 feet
Floor Area:	27,458 square feet
Floor Area Ratio:	1.95
Front (south) Setback:	10 feet
Rear (north) Setback:	7 feet
West Side Setback:	10 feet
East Side Setback:	22 feet 6 inches

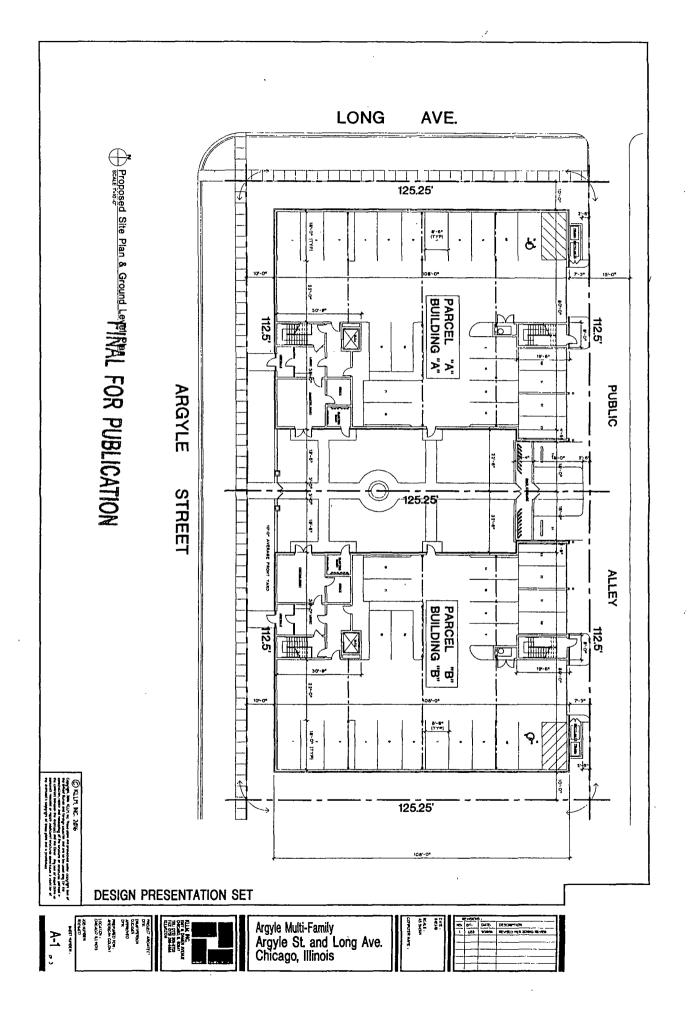
BUILDING B

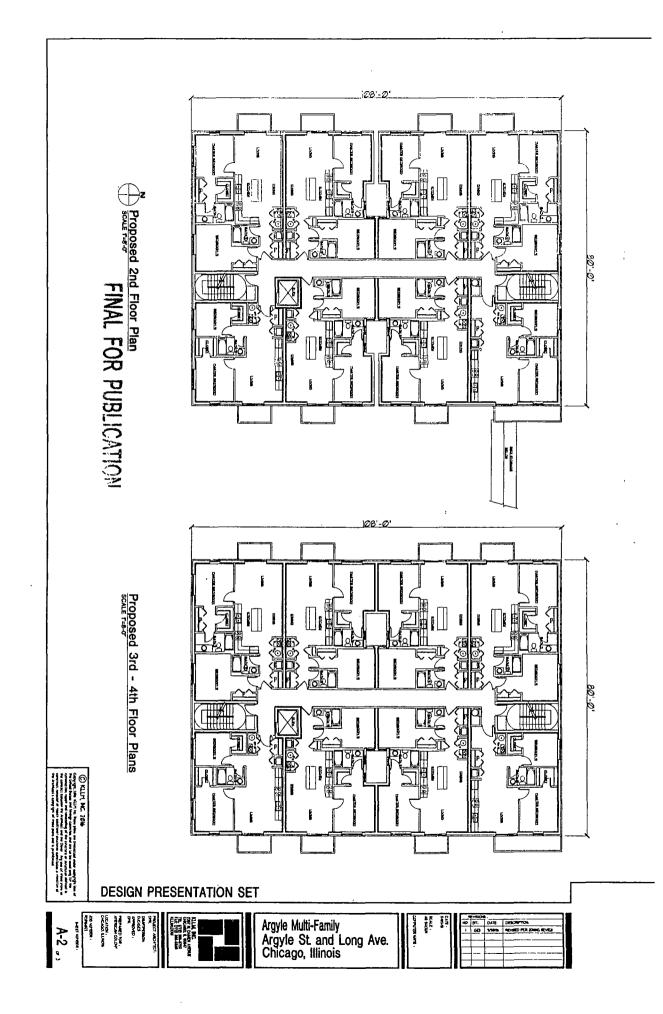
Density:	24 residential dwelling units
Lot Area Per Unit:	587
Off Street Parking:	24 spaces
Height:	37 feet
Floor Area:	27,458 square feet
Floor Area Ratio:	1.95
Front (south) Setback:	10 feet
Rear (north) Setback:	7 feet
West Side Setback:	22 feet 6 inches
East Side Setback:	10 feet


FINAL FOR PUBLICATION

ž

18983T1







-

.

.

