

City of Chicago

Office of the City Clerk

Document Tracking Sheet



Or2017-39

Meeting Date:

Sponsor(s):

Type:

Title:

1/25/2017

Dowell (3)

Order

Issuance of permits for sign(s)/signboard(s) at 2121 S Prairie Ave - west elevation Committee on Zoning, Landmarks and Building Standards

Committee(s) Assignment:

Committee on Zoning, Landmarks and Building Standards City Council Meeting. January, 2017 Alderman Pat Dowell, 3rd Ward Sign Order

ORDERED, That the Commissioner of Buildings is hereby directed to issue a sign permit to:

Poblocki Sign Company LLC 922 South 70th Street West Allis, WI 53214

For the erection of a sign/signboard over 24 feet in height and/or over 100 square feet (in area of one face) at:

McCormick Place Headquarters Hotel 2121 South Prairie Avenue Chicago, IL 60616

| Dimensions: length | <u>44'-8"</u> | height | <u>25'-0 ¼"</u> |
|----------------------|---------------|--------|------------------|
| Height above grade/r | oof to top of | f sign | <u>430 feet</u> |
| Total Square Foot Ar | ea | - | 1117 square feet |
| Elevation | | | <u>West</u> |

Such sign shall comply with all applicable provisions of TITLE 17 of the Chicago Zoning Ordinance and all other applicable provisions of the Municipal Code of the City of Chicago governing the construction and maintenance of outdoor signs, signboards and structures.

Alderman, 3rd Ward



In preparation for a new Sign Permit Application and in lieu of the "Department of Zoning and Land Use Planning – Sign Site Plan" form you must complete and submit the interim Sign Permit Application below along with the online Sign Permit Application.

1

- 1. First, you must fill out the Sign Permit Application on-line as usual.
- 2. Next, you must print out this interim application and fill it out by-hand.
- 3. Then, you must submit both forms to the Department of Buildings for review.

SUPPLEMENTAL APPLICANT

1.35 J

Section 2 continues on next page

This Supplemental Application must be completed and submitted along with the Sign Permit Application. All fields must be completed. If a field is not applicable you must answer "n/a" in the field.

| * | E PARTMENT O BUILDINGS * * * * | CITY OF CHICAGO SIGN PERMIT APPLICATION (THIS IS NOT A PERMIT) |
|--------------|--|---|
| Application | n Number: | Date of Application: |
| Address of | property where sign will be | erected: 2121 SOUTH PRAIRIE AVE., CHICAGO, IL 60616 |
| Does prope | erty have multiple addresses | ? 🗆 Yes 🗹 No |
| lf yes, | please list all addresses: | |
| ls this buil | ding vacant? 🗆 Yes 🗹 No | |
| lf yes, | is it registered under the Vaca | ant Building Ordinance? Registration # |
| | | Section 1 - Applicant |
| Applicant i | s the Owner (of the real pro | perty) 🗌 Lessee (of the real property) 🗌 |
| Name of O | wner of Real Property: ME ⁻ | TROPOLITAN PIER AND EXPOSITION AUTHORITY |
| | | K ROAD, CHICAGO, IL 60616 |
| Phone | #: <u>(312) 791-7500</u> | Mobile #: Email: |
| | | RRIOTT INTERNATIONAL, INC. |
| Name | | Address: |
| | | Mobile #: Email: |
| | | Section 2 - Contractors |
| Payer Com | pany of Annual Inspection Fe | 2 6: |
| Name | of Contact of Payer Company | y: |
| Name | of Payer Company: METROPOL | y: |
| Phone | #: (312) / 91-7300 | Mobile #:Email: |
| Electrical (| Contractor: Gurtz Electric (| Frank Gurtz) |
| Addre | ss: <u>77 W. Seegers Rd., Ar</u> | lington Heights, IL 60005 License #: ECC 07040 |
| | | Mobile #: Email: frank@gurtzelectric.com |
| | te: www.gurtzelectric.com | |
| | r: POBLOCKI SIGN C | |
| - | | Registration #: <u>N94178</u> |
| Addres | ss: 922 SOUTH 70TH S | TREET, WEST ALLIS, WI 53214 |
| Phone | #: <u>(414) 453-4010</u> | Mobile #: (414) 429-9516 Email: avanetten@poblocki.com |
| | te: www.poblocki.com | |
| | | I depicting sign placement with before and after view. Section 2 continues on next pa |

2

| | CITY OF CHICAGO | d Sign Permit | Application continued |
|---|---|---|---|
| Expediter: KATH | RYN CONROY | | |
| Address: 2614 H | ARTZELL STREET, | EVANSTON, IL 6 | 60201 License #: 2429178 |
| Phone #: (31 | 2) 459-4362 Mobile | #: <u>NA</u> | _{Email:} kconroy@poblocki.com |
| Website: WW | w.poblocki.com | | |
| | | 3 - Sign and S | tructure Details |
| L | | (Please check all th | |
| Sign Category: | | | ([†] |
| On-Premise (B | usiness ID): 🗖 Dynamic 🗹 | Static | |
| Business Licer | se # of Tenant Business: | · | ; |
| | dvertising): 🗌 Dynamic 🔲 | | |
| Temporary: 🗖 | Special Event: 🗖 | | |
| Sign will read (Plea | se provide a description, p | icture and shop drawi | ing): "MARRIOTT LOGO", MARRIOTT |
| | | | |
| Type of sign (Mark | all that apply): | | |
| | Awning 🔲 Canopy 🔲 Free | estanding 🛛 Marquee | e 🗇 Projecting 🔲 Dynamic Image Display |
| | Nall 🔲 Painted 🗖 Cabinet, | /Frame 🗆 Vinyl 🗆 Pr | ojected image 🗖 Flashing |
| | High Rise Building 🗖 Hotel/ | | |
| Wh | at is the dimension of the wa | all on which the sign wi | Il be installed? 255' WIDE X 444' TALL |
| Where is sign or sign Is the sign or sign Is this a freestand Which direction do | gn structure mounted? structure attached to a bui ng sign? Yes No Lo es sign copy face? West | nside the building ☑ 0 Iding or wall?: ☑ Yes cation of sign on lot: | Dutside the building INo If yes, which wall of building? West |
| whether occup | ied or not? 🗌 Yes 🗹 No | | |
| Does any portion o | i the sign, sign structure, o | r attachments extend | on or over the public way? 🖸 Yes 🗹 No |
| If yes, what is t | he public way use permit nu | mber? | |
| Sign Panels: Back t | o back within 30 degrees of | parallel 🗌 Yes 🗹 No | |
| Number of Faces: | 1 | | |
| Sign Support Struc | ture: 🗍 Pole 🔲 Roof 🔲 G | round 🗹 Building 🗌 | Windows 🗀 Other: |
| | on of the sign or sign structu 17-02149 of the Municipal (| | |
| Pic | ure or rendering must be a | ttached denicting sign | n placement with before and after vlew. |

| CITY OF CHICAGO SIGN PERMIT APPLICATION CONTINUED |
|---|
| Section 3 continued |
| Dimensions of Sign Structure (i.e. cabinet, frame, awning, canopy) |
| Length: <u>44</u> Feet <u>8</u> Inches Height: <u>25</u> Feet <u>1</u> Inches Depth: <u>0</u> Feet <u>11</u> Inches |
| Area: <u>1117</u> Sq Ft. Weight: <u>3405</u> lbs. |
| Shape of Sign: REGULAR |
| Sign Height above Grade: |
| From Grade to Bottom of sign or sign structure, whichever is lowest:Ft. |
| From Grade to Top of sign or sign structure, whichever is highest: <u>430</u> Ft. |
| Is City Council Order required?* Yes No |
| *All signs in excess of 100 Square Feet in area OR in excess of 24 feet above grade require a City Council Order pursuant to Section 13-20-680 of the Municipal Code of Chicago |
| Dimension of Sign Elements pursuant to Section 17-12-0601 of the Chicago Zoning Ordinance: |
| Length:FeetInches Height:Feetinches Area: Sq Ft. |
| Electrical Contractor will install: Feeders: ☐ Yes ☑ No Customer Leads: ☑ Yes ☐ No Number of Lamps: LED Total Wattage: Type of Lamp: LED Number of Ballast/Transformers: Input of Transformers: Type of Switch: Location of Switch: Static: ☑ Yes ☐ No Illuminated: ☑ Yes ☐ No If yes - External Internal X Dynamic Image Display: ☐Yes ☑ No (An affidavit of compliance is required for all dynamic image display signs pursuant to Section 13-20-675(d)(2) of the Municipa Code of Chicago.) |
| Max Nits Max Foot Candles Message Time (Screen Hold):seconds Self Dimming Capability: Yes No |
| What is the total of the sign face area devoted to dynamic image display? Sq Ft. |
| Section 4 - Zoning Information |
| Zoning District or Planned Development #: PD 331 |
| Is sign located in a special sign district? ☑Yes □No |
| If yes: 🗖 Michigan Avenue Corridor 🛛 Oak Street Corridor 🗌 State Street/Wabash Avenue Corridor |
| Total Street frontage of Zoning Lot: (Ft.) |
| Total Area of new sign: <u>1117</u> (Sq Ft.) Gross Area of all proposed signs: <u>2234</u> (Sq Ft.) |
| Total Area of all existing signs on Zoning Lot: $\underline{0}$ (Sq Ft.) |
| Picture or rendering must be attached depicting sign placement with before and after view. Section 4 continues on next page |

4

ī

CITY OF CHICAGO SIGN PERMIT APPLICATION CONTINUED

Section 4 continued

| Distance from outer edge of sign or structure | to curb line: (Ft.) |
|--|--|
| Distance from inner edge of sign or sign struc | ture to curb line: (Ft.) |
| Distance from: | |
| Public Park 10 acres or more: NA | (Ft.) |
| Public Park 2 acres or more: <u>NA</u> | (Ft.) |
| Expressway or Toll Road: <u>NA</u> | (Ft.) |
| Lake Shore Drive: | (Ft.) |
| Michigan Avenue (Oak St. to Roosevelt Rd | .): <u>NA</u> (Ft.) |
| Residential District: NA | |
| Residential building in a D district: <u>NA</u> | (Ft.) |
| Existing off-premise/advertising signs on s | ame side of street? 🗌 Yes 🖾 No |
| In a B or C District: | (Ft.) |
| | (Ft.) |
| Waterways: <u>NA</u> | (Ft.) |
| Sec | tion 5 - Sign Permit History |
| Does the proposed sign, change, alter or repla | |
| | ng replaced, changed or altered? Yes No |
| If yes, please list each permit number and | |
| Permit Number: | |
| | Date issued: |
| Permit Number: | |
| Permit Number: | |
| | gn to a dynamic image display sign? Yes No |
| | e square footage or the height of the sign or sign structure? Yes No |
| | nise sign to an off-premise/advertising sign? \Box Yes \Box No |
| · · · · · · · · · · · · · · · · · · · | 6 - Attestation and Signatures |
| | hereby affirm and attest that the above information is true, complete, and correct and |
| acknowledge that incorrect information is ground | - |
| Owner of Real Property: | Date |
| Lessee of Real Property: | Date |
| Expediter: | _ Date |
| Supervising Electrician: | Date |
| Sign Erector: | Date |
| Picture or rendering must be | attached depicting sign placement with before and after view. |

| ZONING | | PUBLIC WAY | |
|---------------------|-----------------|------------|--|
| | | : | |
| | | | |
| | | : | |
| | | | |
| | | | |
| | | | |
| | | | |
| | | | |
| | | | |
| | | | |
| | | | |
| view Fee: | | | |
| ning Review Fee: \$ | Total Fee: \$ | | |
| | Balance Due: \$ | | |

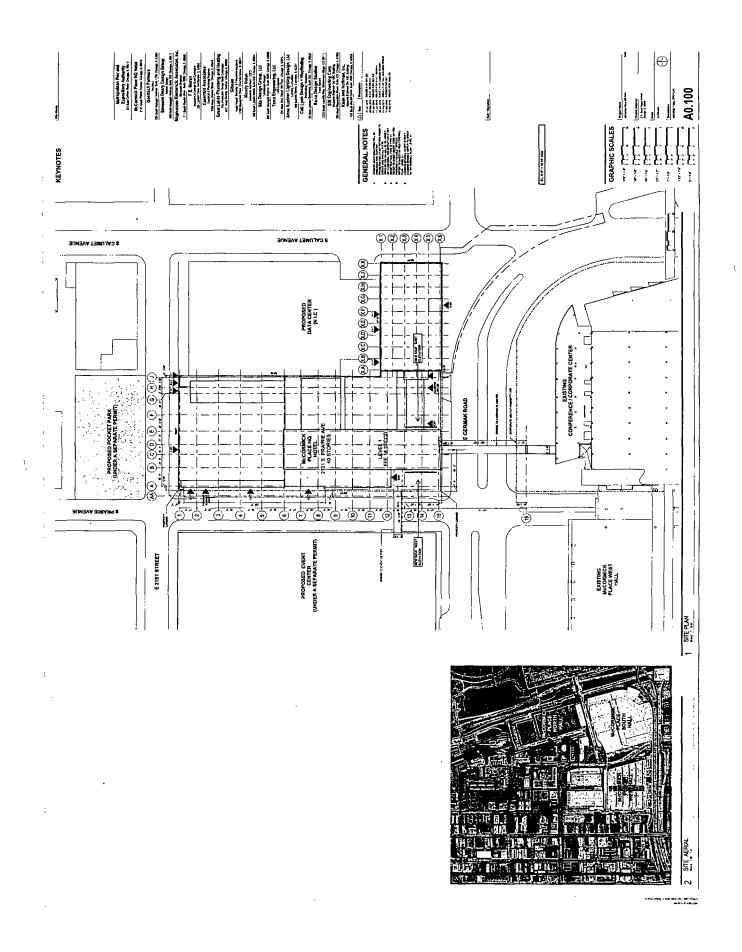
 $\boldsymbol{*}$ Once zoning fee is paid, this application is valid for a period of up to six months from payment date.

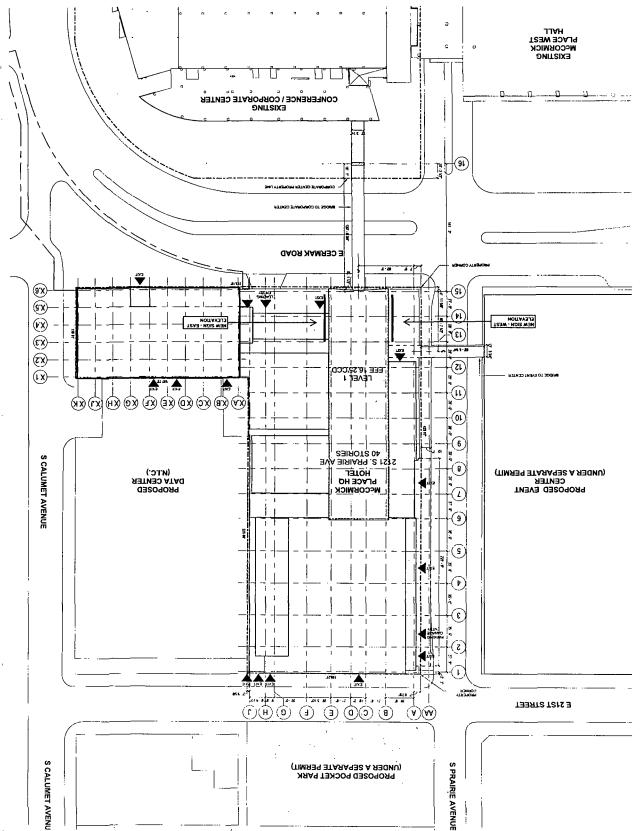
Applies to sign permits applied for on or after April 2, 2014.

City of Chicago Mayor Rahm Emanuel




Department of Buildings Felicia Davis, Commissioner






| A Control of the second | Scale 1/8=1' organifage Sce II's 17 Nours | Redistans Rev descaphich er Duff o para Es 12,17016 02 der jes 01/11/16 | es. On Schomann Den dy James Recobero dy Lare 1018/16 Sign Loc. Ho. LLC-OT LLC-OT Lif Letters Ser Type Ser Type DP - Pigeci + Ab Na. Dengri |
|--|---|--|---|
| | | | |



Return Color: White (satin) Installation Mounted flush to aluminum tube Face Color: Digital printed flex face to match SIGN SPECIFICATIONS Color Painted Matte Black Installation. Boited to knife plates set into glass curtain wall Installation Cabinet frame bolted to kinife Return Color Painted to match Matthews tighting LED Voltage 12 02 a © 120 v / 6 22 a © 277 v (A) - ILLUMINATED LOGO Description: Face-Lit Flex-Face Cabinet plates set into glass curtain wall Face Color 2447 White Acrylic Description: Face-Lit Letters (B) - ILLUMINATED LETTERS Material Aluminum Tube Trim-Cap Color 1" White Depth: 25" × 25" × 1/4" MP08937 Red (satin) 3M 3630-2382 Red [C] - MOUNTING RAIL Depth: 6.625° Depth: 5"

ra.



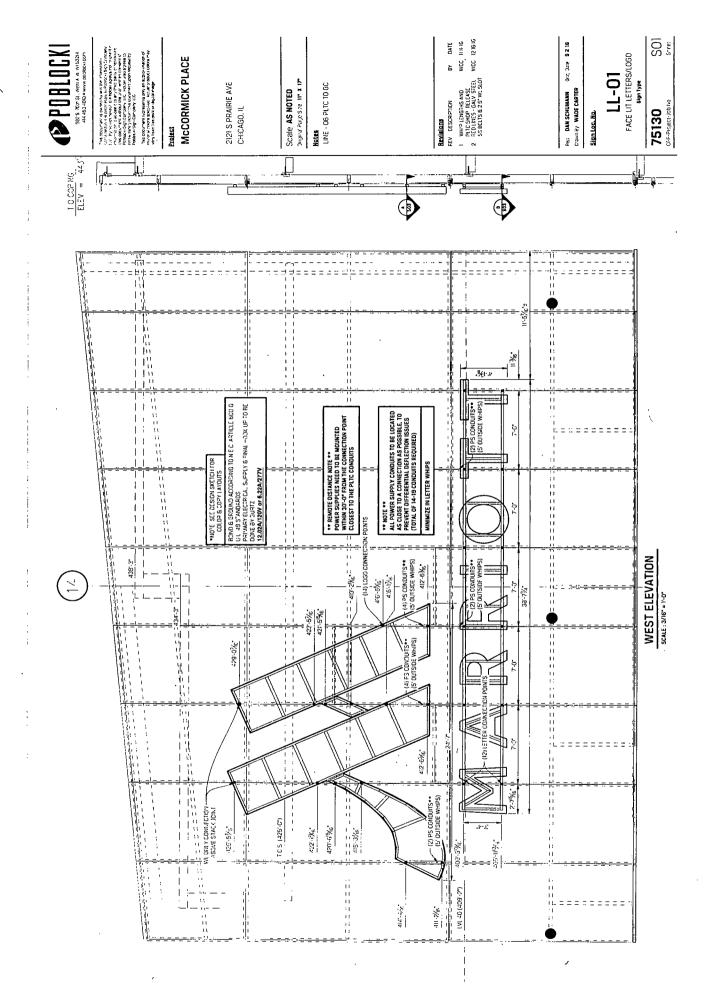
Southwest Side Night View- NTS

Southeast Side Night View NTS

6

111

Night View NTS



化合物 网络小鸡 网络新生产的 化合物 化合物 计算法算法 网络小额的 化乙基乙基 化分析法 使动力的 网络人名