

## City of Chicago



SO2016-6347

# Office of the City Clerk

**Document Tracking Sheet** 

**Meeting Date:** 

9/14/2016

Sponsor(s):

Misc. Transmittal

Type:

Ordinance

Title:

Zoning Reclassification Map No. 11-H at 1770 W Berteau

Ave - App No. 18952T1

**Committee(s) Assignment:** 

Committee on Zoning, Landmarks and Building Standards

#### **ORDINANCE**

BE IT ORDAINED BY THE CITY COUNCIL OF THE CITY OF CHICAGO:

SECTION 1. Title 17 of the Municipal Code of Chicago, the Chicago Zoning Ordinance, is hereby amended by changing all of the M1-2 Limited Manufacturing/Business Park District symbols and indications as shown on Map Number 11-H in the area bounded by:

West Berteau Avenue; North Ravenswood Avenue; a line parallel to and 242.50 feet north of the north line of the right of way of West Berteau Avenue; and the public alley parallel to and east of North Ravenswood Avenue

to those of a C3-5 Commercial, Manufacturing and Employment District and a corresponding use district is hereby established in the area above described.

SECTION 2. This ordinance shall be in force and effect from and after its passage and due publication.

Common Address of Property: 1770 W. Berteau Ave.

# Narrative Type I Rezoning Attachment 1770 W. Berteau Avenue

#### The Project

1770 Berteau, LLC and 1657 W. Addison L.L.C., both Illinois limited liability companies, are the owners of the subject site (the "Applicant"). The Applicant is not proposing any changes to the commercial building. Rather, the rezoning is being initiated to allow a broader range of tenants to conduct their businesses in the building on the subject site, including (but not limited to) artist workspace.

The Applicant seeks a change of zoning classification for the subject property from M1-2 to C3-5.

#### The Site

The 39,993 square foot site with parking tucked into the north end of the site (behind the 1-story portion of the building along Ravenswood) is located at the northeast corner of Berteau Avenue and Ravenswood Avenue. The property runs 165.16' along Berteau and 242.5' along Ravenswood and has the address of 1770 W. Berteau. The community knows this building as the Deagan Building. The land use in the immediate area of the proposed rezoning is light manufacturing and commercial to the north, a railway embankment to the west across of Ravenswood Avenue, residential to the east across of the alley, and additional a parking lot for a commercial building across Berteau to the south.

The following are the relevant bulk calculations for the proposed development:

floor area ratio: 1.84;

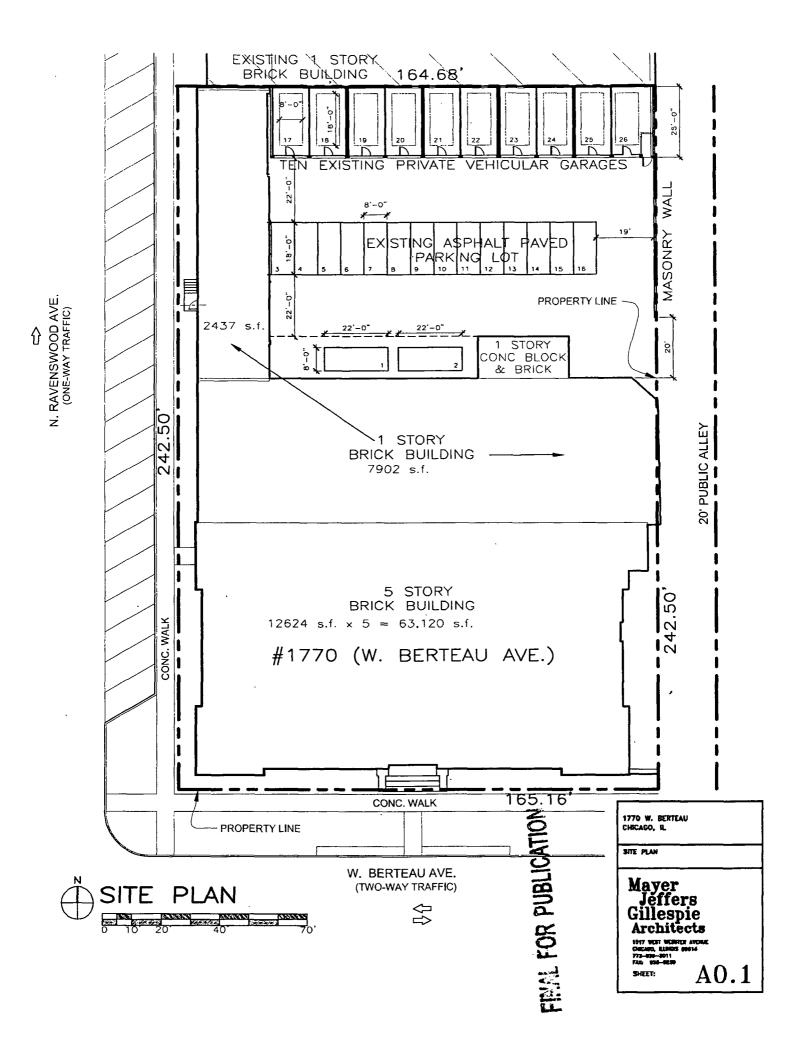
off-street parking: 26 spaces; no loading zone

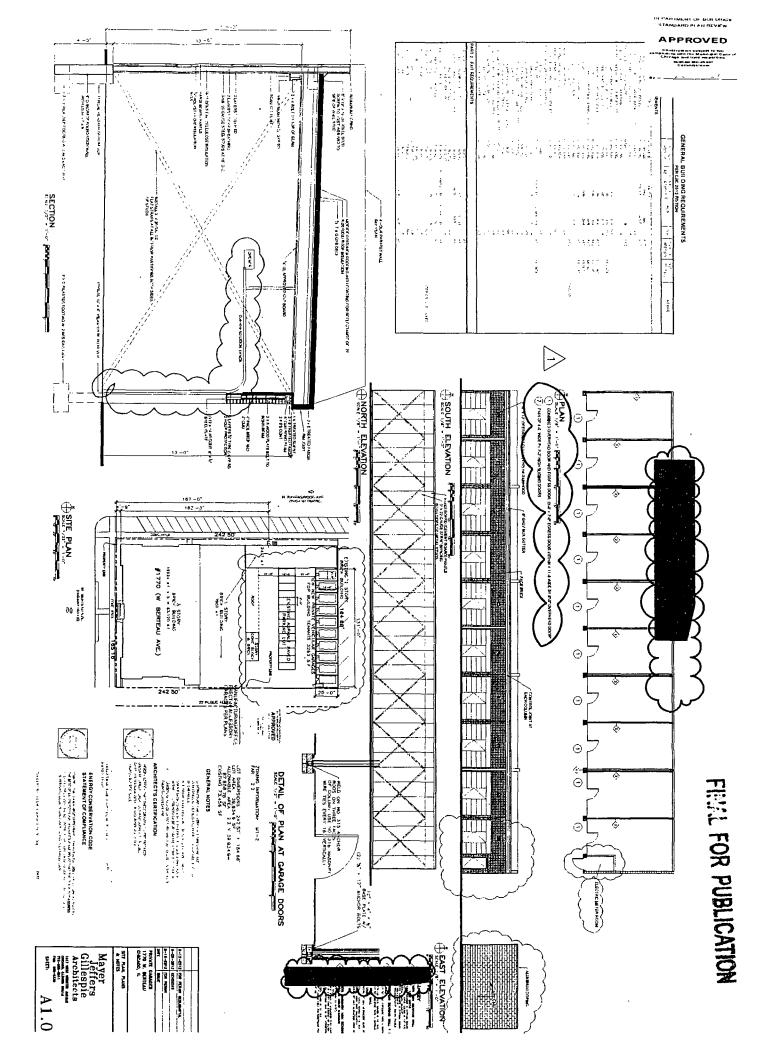
#### setbacks:

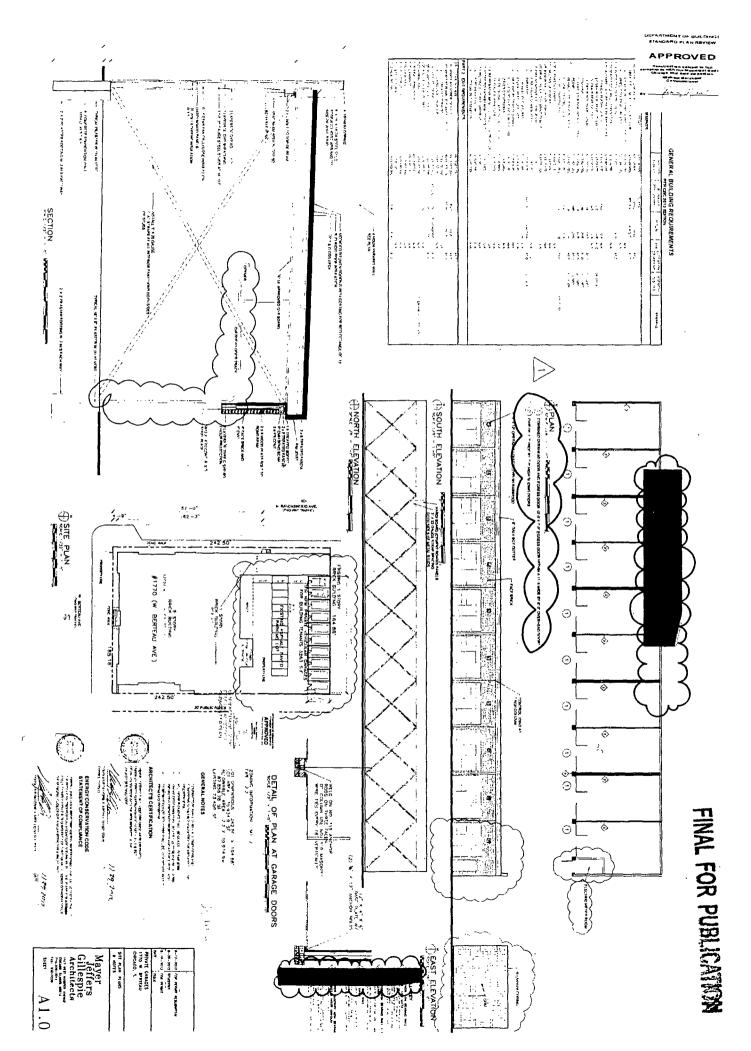
front = 4.76 feet (Berteau Ave. frontage)
rear = .49 feet
side/west = 5.97 feet (along Ravenswood Ave.)
side/east = 0 feet (along the alley)

building height: 73'

FIRST FOR PUBLICATION








STANDARD PLANTS VICE

APPROVED

Christruction subject to tail make mile with the later that me the free photoson the chart of control of the chart of the

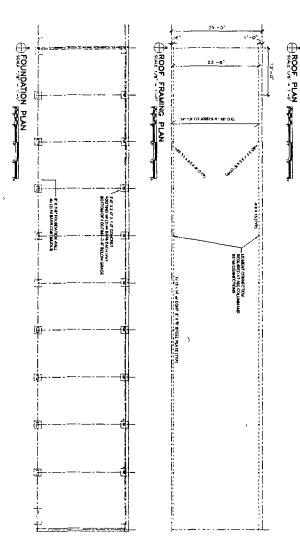


5 -0F2

\*1625125-33 STEEL STUDS

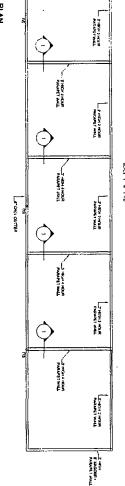
-ADD BERNALD BOOK LITTENED SOLD STATES

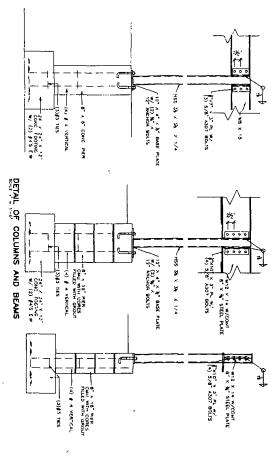
- TAUS COST




OFIRE WALL PARAPET DETAIL

CYP RD




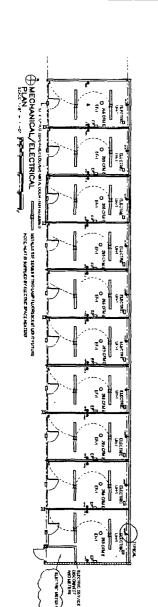


BUILDING CODES AND STANDARDS







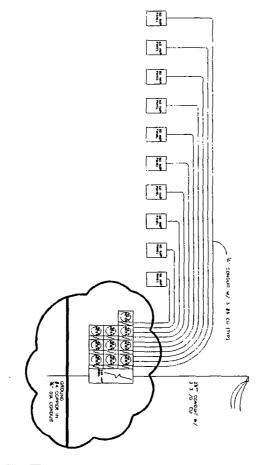


. . .

1 110


NO THE GOVET BOX

COTA TO BE AND THE AND



	1	ŏ	6						di dik	1 . A. a. 1		_					
	;- ;-	97	EQUIPMENT SCHEDULE	Program Column 10	and the same		mal w.y	. spare, se-				Property Colonia pe ?	distribute.	We piroc. 4			
	ę	E,	DULE	1	•	; ;		.,		7	7	:	8			,	
				ď	7	-	٠.				ì	-	ä	4	7		
<del></del>	6	ON T200M	į	:		ď	7	-	-	=	ā			i iii.	2.47-81.2	7.	ê
ļ	(Winner	ð		-	:	ļ	3,00	30.	÷	•	1	4	ď	3	\$		
101		ž		г		-		·			~	;	-		77	7.5	4 40,500
		HILBRI LEALTO	:	٠.	:	2	3,54	5	100	3	1	3		:		, F.	
- sample	Lil	_1	ĺ	•	1.	1	17.78	1	12.30	10 60	7	t	12.67			١.	r.
Separation .	19	REMARA		,?	. ÷	Ē		11				42 1 22	1	2	٠.	3.	
	11	_	į		-		-	-		-	Ţ.		-	- 4			
					y	Ä.	2	ě.	÷	-	1	5	2	S. C.			
العسن			;	٠.		ıš.					:		ļ	- 3. d		Plate Library	į

FINAL FOR PUBLICATION







## DEPARTMENT OF PLANNING AND DEVELOPMENT CITY OF CHICAGO

### **MEMORANDUM**

To:

Alderman Daniel S. Solis

Chairman, City Council Committee on Zoning

From:

Patricia A. Scudiero

Chicago Plan Commission

Date: December 15, 2016

Re:

Proposed Map Amendment within the Ravenswood Industrial Corridor for the property

generally located at 1770 W. Berteau Avenue

On December 15, 2016, the Chicago Plan Commission recommended approval of the proposed map amendment submitted by 1770 BERTEAU, LLC and 1657 W. ADDISON, LLC. A copy of the proposed amendment is attached. I would very much appreciate your assistance in having this introduced at the next possible City Council Committee on Zoning.

Also enclosed is a copy of the staff report to the Plan Commission which includes the Department of Planning and Development, Bureau of Planning and Zoning recommendation and a copy of the resolution. If you have any questions in this regard, please do not hesitate to contact me at 744-5777.

Cc: Steve Valenziano

PD Master File (Original PD, copy of memo)