

City of Chicago

Office of the City Clerk

Document Tracking Sheet



O2017-131

Meeting Date:

Sponsor(s):

Type:

Title:

Committee(s) Assignment:

1/25/2017

Misc. Transmittal

Ordinance

Zoning Reclassification Map No. 15-G at 1101-1117 W Granville Ave - App No. 19081T1 Committee on Zoning, Landmarks and Building Standards

#1908171 NTRO DATE 01-25-170

ORDINANCE

BE IT ORDAINED BY THE CITY COUNCIL OF THE CITY OF CHICAGO:

SECTION 1. Title 17 of the Municipal Code of Chicago, the Chicago Zoning Ordinance, is hereby amended by changing all of the B1-3 Neighborhood Shopping District symbols and indications as shown on Map No. 15-G in an area bound by

The alley next West of and parallel to North Winthrop Avenue, West Granville Avenue, North Winthrop Avenue, a line 57.70 feet South of and parallel to West Granville Avenue.

to those of a B3-5 Community Shopping District.

1

SECTION 2. This ordinance takes effect after its passage and due publication.

Common Address of Property: 1101-17 W Granville, Chicago, IL 60660.

NARRATIVE

1101-17 W Granville Avenue B1-3 to B3-5


The applicant seeks to build a 6 story 20 residential dwelling unit with 1 commercial space on the ground floor and 5 outdoor parking spaces with a building height of 70 feet.


FAR	5.0
Lot Area	5,776 square feet
Building Area	28,880 square feet
Building Height	70 feet
Side (south) Setback	5 feet
Side (north) Setback	0
West (rear) Setback	0
East (front) Setback	0
Parking	5 spaces

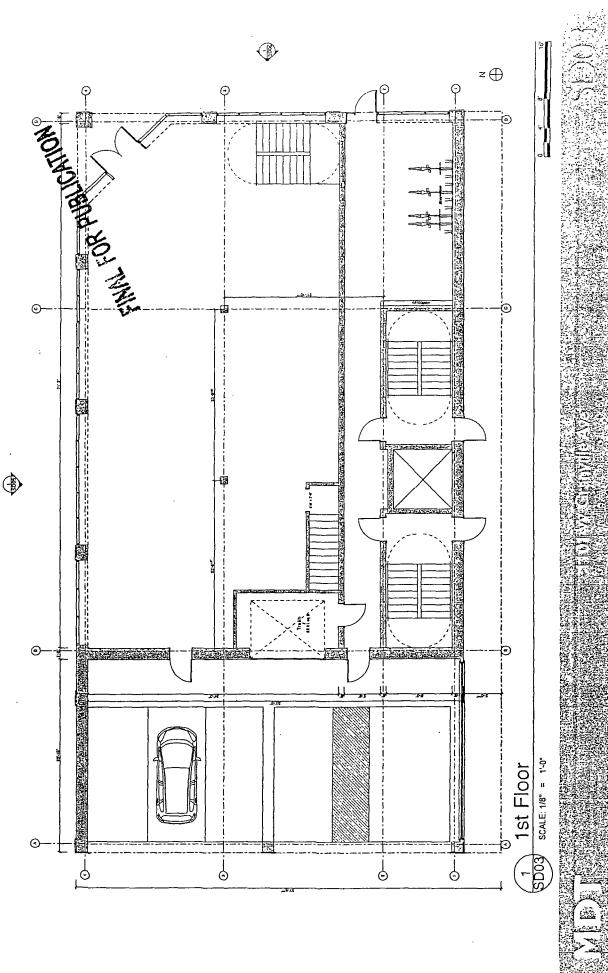
FINAL FOR PUBLICATION

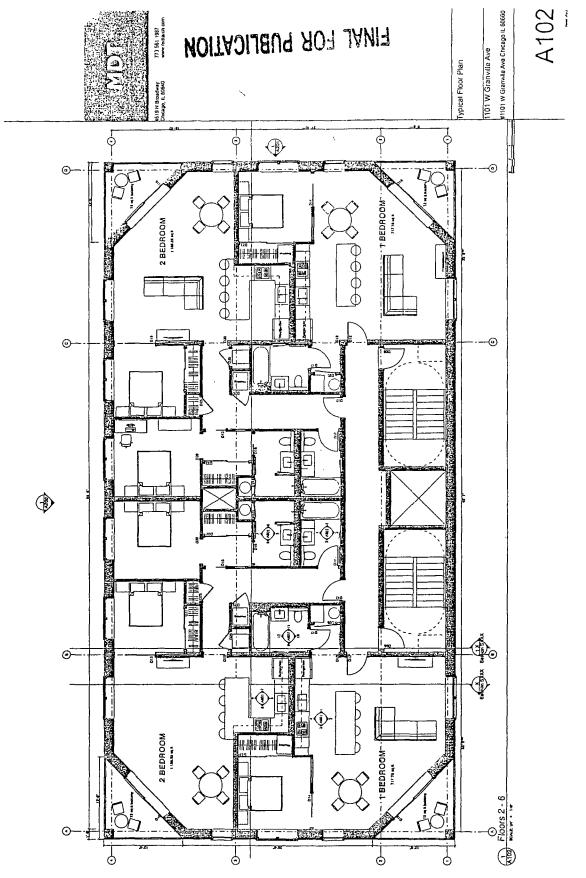
ς,

٩









.

