

# City of Chicago



Or2017-243

# Office of the City Clerk

## **Document Tracking Sheet**

**Meeting Date:** 5/24/2017

Sponsor(s): Dowell (3)

Type: Order

Title: Issuance of permits for sign(s)/signboard(s) at 200 E

Cermak Rd - southwest elevation

Committee(s) Assignment: Committee on Zoning, Landmarks and Building Standards

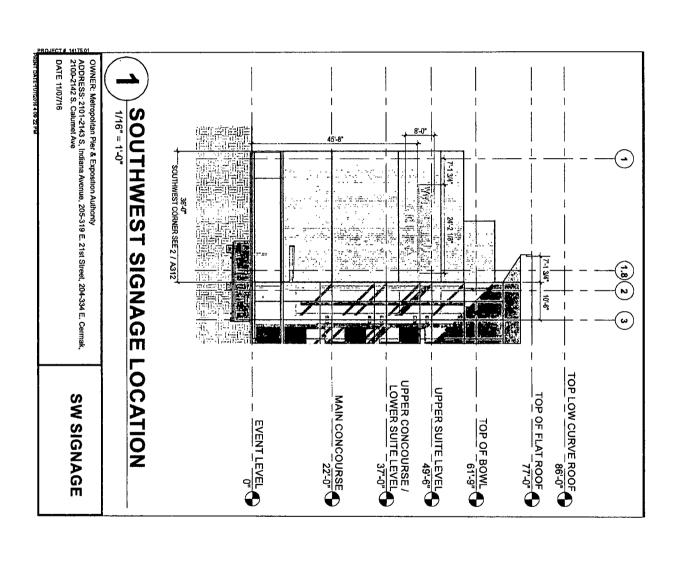
### **CITY COUNCIL** COMMITTEE ON ZONING, LANDMARKS AND BUILDING STANDARDS


### **COUNCIL ORDER**


RE: Approval of sign over 100 square feet in area or over 24 feet above grade	
ORDERED, that the City Council hereby approves the following sign application submitted by:	
Applicant*: MCTCDOITAN PIEC & EXPOSITION AUTHORITY  (* The Applicant is the owner of the real property or the business tenant of the real property. Do not list the sign contractor, sign erector, sign company or advertising entity in the above space.)	
This Order approves the following sign in accordance with Municipal Code of Chicago Section 13-20-680:	
Address of Sign: 200 E Cermack	Chicago, IL 606_16
Zoning District: PD331	
DOB Sign Permit Application #:	,
Sign Details:  1. On-premise X OR Off-premise	
2. Static sign OR Dynamic-image display sign	
3. Number of sign faces 1	
4. Projecting over the public way NO (Yes or No) If yes, Public Way Use #:	
5. Dimensions: Length 24 feet 218 inches Height 8 feet i	nches
Total square feet in area: $99.3$ feet inches	
6. Height above grade: 45 feet 8" inches	
7. Elevation (side of building or lot where the sign will be erected): 500000	nwest
8. Name of Sign Contractor/Erector: All Right Digh inc.	
To be legal, such sign shall comply with all provisions of Title 17 of the Chicago Municipal Code ("Zoning Ordinance") and all other provisions of the Municipal Code governing the permitting, construction and maintenance and removal of signs and sign structures. Failure of the applicant and the applicant's successors to comply shall be grounds for invalidation or revocation of the sign permit.	
Yar Invell 3rd	
Alderman Ward	


Ward

ţ 



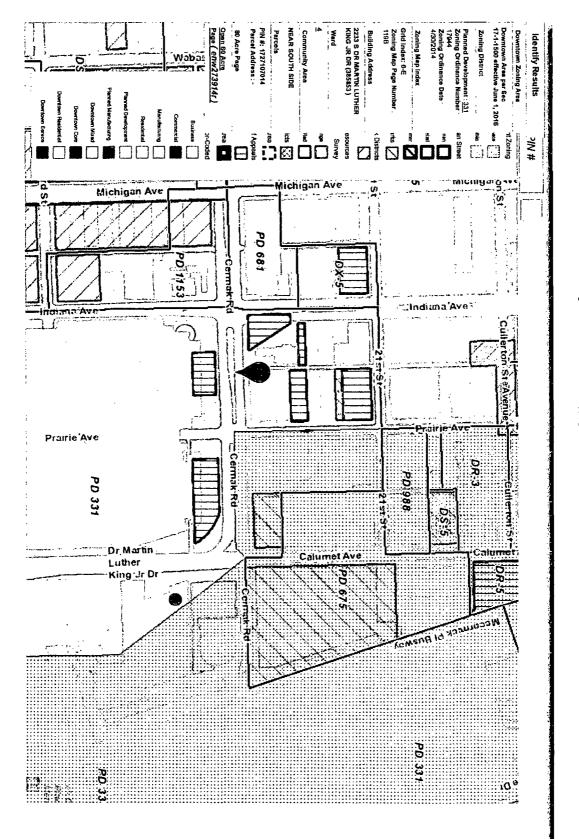






# Planning and Development

Zoning and Landuse Interactive Mapping Website



1 of 1