

City of Chicago



O2017-3205

Office of the City Clerk

Document Tracking Sheet

Meeting Date:

4/19/2017

Sponsor(s):

Misc. Transmittal

Type:

Ordinance

Title:

Zoning Reclassification Map No. 6-H at 2315 W 24th PI -

App No. 19195T1

Committee(s) Assignment:

Committee on Zoning, Landmarks and Building Standards

19195 TI INTRO DATE APRIL 19, 2017

ORDINANCE

BE IT ORDAINED BY THE CITY COUNCIL OF THE CITY OF CHICAGO:

SECTION 1. Title 17 of the Municipal Code of Chicago, the Chicago Zoning Ordinance, is hereby amended by changing all of the RS-3 Residential Single-Unit (Detached House) District symbols and indications as shown on Map No. 6-H in the area bounded by

A line 168.08 feet West of and parallel to South Oakley Avenue, West 24th Place, the public alley next West of and parallel to South Oakley Avenue, the public alley next South of and parallel to West 24th Place

to those of a RM6 Residential Multi-Unit District.

SECTION 2. This ordinance takes effect after its passage and due publication.

Common Address of Property: 2315 West 24th Place, Chicago, IL 60608.

NARRATIVE 2315 West 24th Place RS-3 to RM6

Applicant seeks to renovate an existing school in order construct 8 dwelling units in a 3 story building 32 feet in height with 3 interior parking spaces.


FAR	2.54
Lot Area	5,975.863 square feet
Building Area	15,224.11 square feet
No. of Units	8
Building Height	32 feet
Front Setback	Zero
Rear Setback	Zero
West Side Setback	Zero
East Side Setback	Zero
Parking	3 Interior Spaces

FINAL FUR PUBLICATION

SOME POR PROPERTY AND A SOME

2315 W 24TH PL CHICAGO, 1 L 60608

NEW 8 D.U. RESIDENCE WITH 3-CAR PARKING ON BASEMENT ON EXISTING SCHOOL



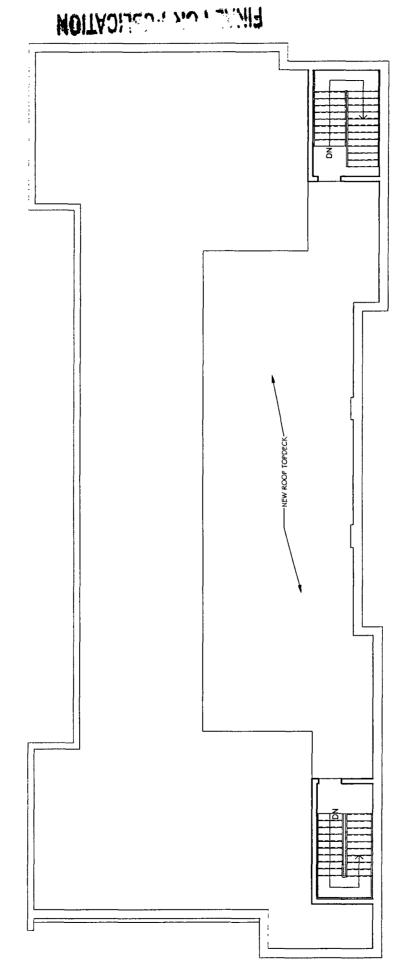
(1) EXISTING SITE PLAN 1" = 10-0"

THE WAY OF BUILDING

.

:

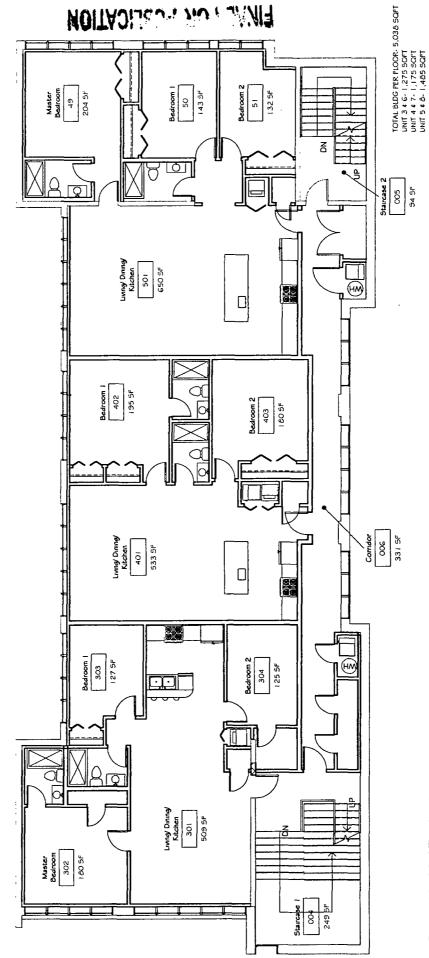
1) Roof Top Level





elle a rear result AN 10%

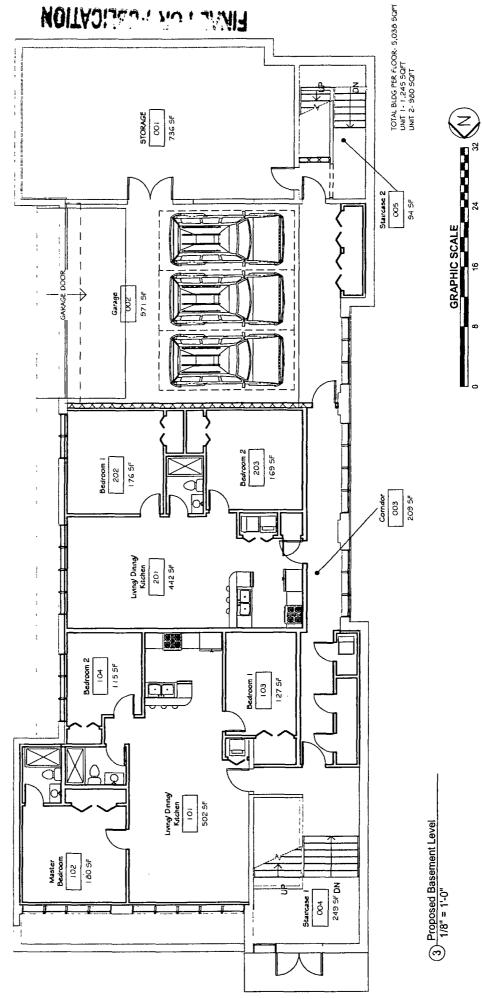


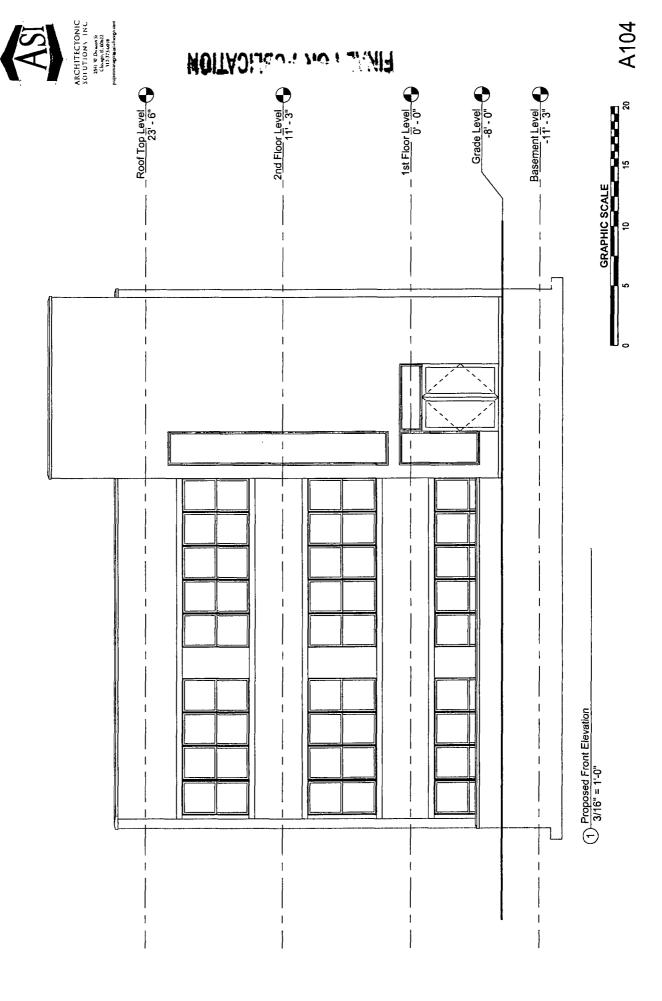


2 Proposed 1st & 2nd Floor Level 1/8" = 1'-0"

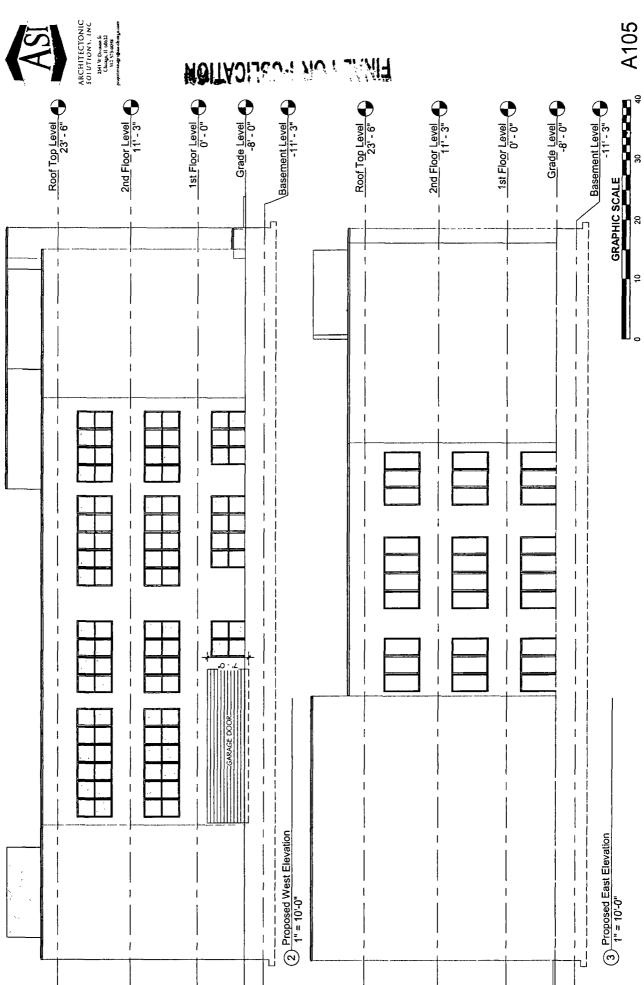
EW. CAN FRANKALIA







到1000 mar 1000 CATES



A105

ME TOUR OF CALLED