

City of Chicago



O2017-3854

Office of the City Clerk

Document Tracking Sheet

Meeting Date:

5/24/2017

Sponsor(s):

Misc. Transmittal

Type:

Ordinance

Title:

Zoning Reclassification Map No. 26-E at 10813-10925 S Cottage Grove Ave - App No. 19252T1

Committee(s) Assignment:

Committee on Zoning, Landmarks and Building Standards

19252T1 INTRO. DATE: MAY 24, 2017

ORDINANCE

FINAL FOR PUBLICATION

BE IT ORDAINED BY THE CITY COUNCIL OF THE CITY OF CHICAGO:

SECTION 1: That the Chicago Zoning Ordinance be amended by changing all M3-3 Heavy Industry District symbols and designations as shown on Map No. 26-E in the area bounded by

a line 126 feet South of and parallel to East 108th Street; a line perpendicular to the previously described line beginning at a point 308.22 feet West of the West line of South Cottage Grove Avenue extending South to a point 552.77 feet South of East 108th Street; a line 678.77 feet South of and parallel to East 108th Street; a line perpendicular to the previously described line beginning at a point 27.00 feet West of the previously described line extending South for a distance of 109.72 feet to a point 788.49 feet South of East 108th Street; a curved lined line from the previously described point extending southeasterly at a radius of 295.07 feet for a distance of 192.16 feet to a point located 427.86 feet West of the West line of South Cottage Grove Avenue; a line 964.77 feet South of and parallel to East 108th Street; South Cottage Grove Avenue,

to the designation of the C3-1 Commercial, Manufacturing, and Employment District, which is hereby established in the area above described.

SECTION 2: This Ordinance shall be in force and effect from and after its passage and due publication.

Address: 10813-10925 South Cottage Grove Avenue

Zoning Narrative 10909 S. Cottage Grove Avenue

Existing Zoning: M3-3: Heavy Industry District

Proposed Zoning: C3-1: Commercial, Manufacturing and Employment District

Site Size: 325,396 SF

Existing Building Size: 92,106 SF

Existing FAR: 0.2

Height: 30'


Setbacks:

West: 50.93' East: 25.16' South: 102.28' North: 90.39'

Ward: 9th

The Applicant, Chicago Collegiate Charter School, is seeking approval to temporarily re-locate its school, which is located at 11816 S. Indiana Avenue into 18,300 SF of the existing Salem Baptist Church. The existing Church will remain. The Church currently has 141 parking spaces, which will also remain. The site is located within an industrial corridor and as such will need to be reviewed by the Chicago Plan Commission. The Applicant is seeking approval to rezone the property from the M3-3 to the C3-1 and then obtain a special use in order to allow the church use to remain and to allow the school use.

FINAL FOR PUBLICATION



Context/Aerial View

Chicago Collegiate Charter School 10909 S. Cottage Grove Ave.


Building Entry

Property Line

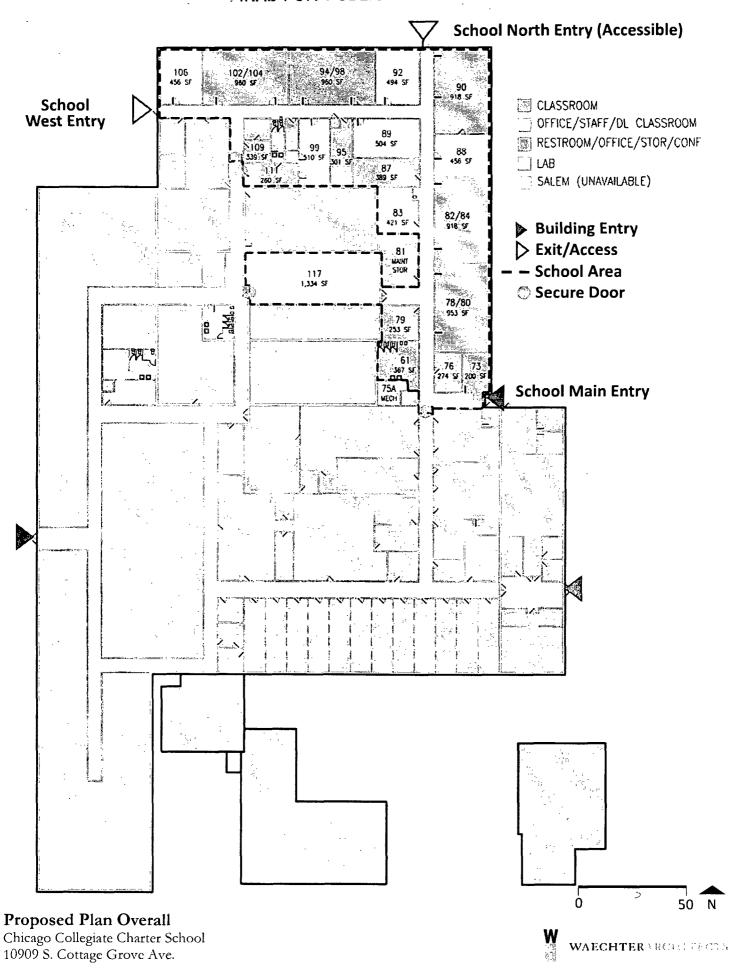
Site Access

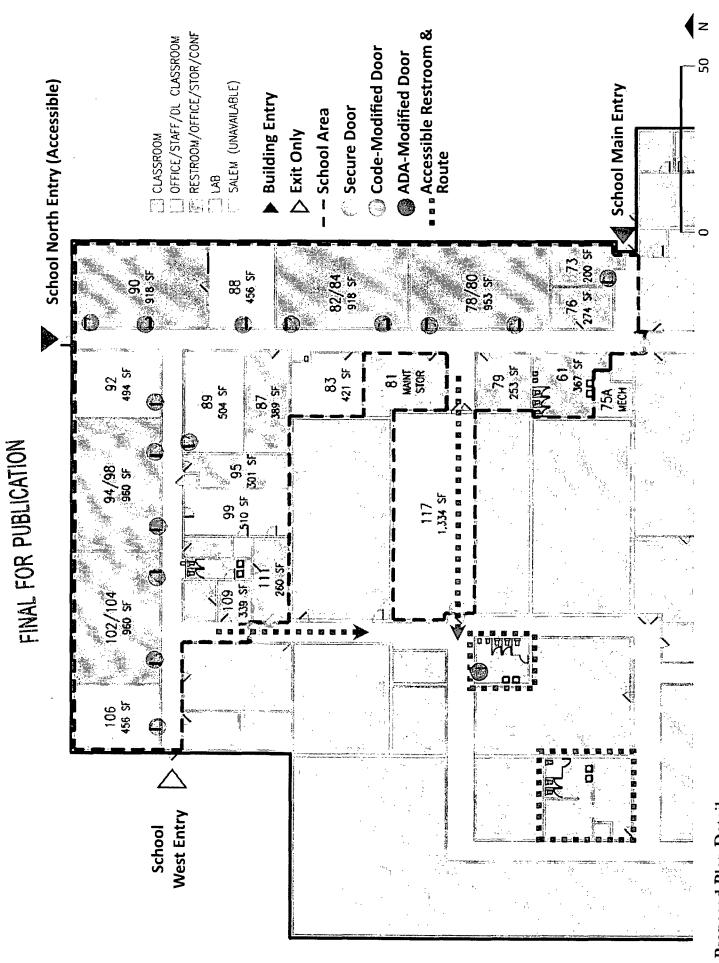
Main

Cottage Gove Ave.



FINAL FOR PUBLICATION





Proposed Plan DetailChicago Collegiate Charter School
10909 S. Cottage Grove Ave.

WAECHTERAKLINITECTE

≥ .

Existing Mechanical Roof Plan Chicago Collegiate Charter School 10909 S. Cottage Grove Ave.

W WAECHTERAKESLEDATE



19252T1 FINAL

DEPARTMENT OF PLANNING AND DEVELOPMENT CITY OF CHICAGO

MEMORANDUM

To:

Alderman Daniel S. Solis

Chairman, Cit Council Committee on Zoning

From:

David Reifman Commissioner

Department of Planning and Development

Date: June 15, 2017

Re: Proposed Industrial Corridor Amendment (generally located at 10909 S. Cottage Grove)

On June 15, 2017, the Chicago Plan Commission recommended approval of a proposed Industrial Corridor Amendment submitted by the Applicants, Chicago Collegiate Charter School. The project involves a zoning map amendment request for a parcel of land from a 'M3-3' zoning classification to a 'C3-1' zoning classification prior to establishing a school use within an existing religious assembly within the Pullman Industrial Corridor. A copy of the proposed ordinance is attached. I would very much appreciate your assistance in having this introduced at the next possible City Council Committee on Zoning.

Also enclosed is a copy of the staff report to the Plan Commission which includes the Department of Planning and Development, Bureau of Zoning and Land Use recommendation and a copy of the resolution. If you have any questions in this regard, please do not hesitate to contact me at 312-744-5651.

Cc: Main file