

City of Chicago



Or2017-430

Office of the City Clerk

Document Tracking Sheet

Meeting Date:

9/6/2017

Sponsor(s):

Arena (45)

Type:

Order

Title:

Issuance of permits for sign(s)/signboard(s) at 5210 N

Northwest Hwy

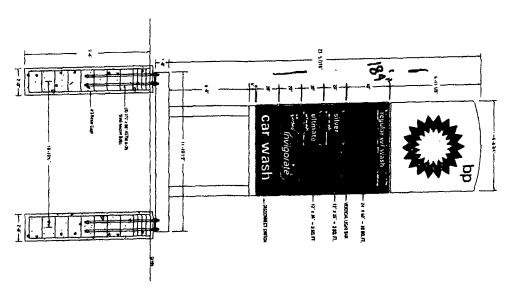
Committee(s) Assignment:

Committee on Zoning, Landmarks and Building Standards

CITY COUNCIL COMMITTEE ON ZONING, LANDMARKS AND BUILDING STANDARDS

COUNCIL ORDER

RE: Approval of sign over 100 square feet in area or over 24 feet above grade				
ORDERED, that the City Council hereby approves the following sign application submitted by:				
Applicant*: Graham Enterprises INC, DBA BP Station (* The Applicant is the owner of the real property or the business tenant of the real property. Do not list the sign contractor, sign erector, sign company or advertising entity in the above space.)				
This Order approves the following sign in accordance with Municipal Code of Chicago Section 13-20-680:				
Address of Sign: 5210 N Northwest Highway Chicago, IL 606 30				
Zoning District: B3-1				
DOB Sign Permit Application #: 100723186				
Sign Details: 1. On-premise OR Off-premise				
2. Static sign OR Dynamic-image display sign				
3. Number of sign faces 2				
4. Projecting over the public way NO (Yes or No) If yes, Public Way Use #:				
5. Dimensions: Length 6 feet 8 inches Height 18 feet 4 inches				
Total square feet in area: 122 feet inches				
6. Height above grade: 23 feet 5 inches				
7. Elevation (side of building or lot where the sign will be erected):				
8. Name of Sign Contractor/Erector: Parvin-Clauss Sign Co				
To be legal, such sign shall comply with all provisions of Title 17 of the Chicago Municipal Code ("Zoning Ordinance") and all other provisions of the Municipal Code governing the permitting, construction and maintenance and removal of signs and sign structures. Failure of the applicant and the applicant's successors to comply shall be grounds for invalidation or revocation of the sign permit.				
Alderman Ward				




Receive & Install (1) 23-5 1/e" x 6-8-36 Double Face Illuminated MID Sign

Helioe Cabinet: Extruded Aluminum Painted BP White Faces: Polycarbonate with Vinyl Graphics Applied Prices Unite: Green LED - (2) 24° & (4) 12° Illumination: White LED nfo Panels: Polycarbonate w/ Vinyl Graphics Applied

Power: Reuse Existing at Site Mounting: New Steel Torsion Bar Attaches: to I get into Concrete Foundation

, Anchor Bolts



Parvin-Clauss

14/14/0.110./820 - Jackhyo.510.2074 - Mail/11ga: Operson: Least com - Mail/11ga: Operson: Lautence A

PROJECT:

BP - SYB 8936353 15210 N Northwest Hwy Chicago, IL 60630

CUSTOMER APPROVAL:

MULHORIZED SIGNATURE

EFFESENTATIVE

HOUSE / KZ

ON LIBHS FILE NAME WORK ORDER DEAWN BY 1/4" = 1 714.17 1 of 1 Bill Marlow 77535 GRM77535

REVISIONS:

This sign is intended to be installed in accordance with the requirements of Anticle 600 of the National Electrical Code and/so other applicable local codes. This includes proper grounding and bonding of the sign.

This December to symbol by, and the orbitmation contained in it is proprietary to, Parish Clausis Sign Company for recept formed the helder agrees not to use the information, disclose it to any third party, not reproduce this document without the prior written consent of Parish-Clausis Sign Company Hodder also agrees to immediately return this document upon request of Parish-Clausis Sign Company.


© Copyright 2017 by Parvin-Clauss Sign Co

• NOTE : TORSION BAR IS 8" X 8" SO, TUBE W/ 1½" ANCHOR BOLTS. (EXISTING)

This regar is built to UE Standards for operation in North America

Gorgle Maps 5201 N Northwest Hwy

EXISTING TO BE PERSONE



Street View - Oct 2016 Chicago, Illinois

Image capture: Oct 2016 @ 2017 Google United States

CITY OF CHICAGO DEPARTMENT OF ZONING AND LAND USE PLANNING SIGN SITE PLAN

(ALL INFORMATION MUST BE COMPLETED AND LEGIBLE)

Site Address: 5210 N	1 NORTHWEST	Hestran	of applications
Sign Company: PASY13	4-010USS 50	Rep Name: MORL	CLARES
Phone (20)510 . 20	OD EXT (Below:	Building, streets and location of	sign on lot or structure)
West	5700 Föster/Ave	E entrojiavo	in Center ANG
SIGN USE: Bus. ID (On-premise)	TYPE OF SIGN: Flat Wall Freestanding	Non- Illuminated	X
Advertising (U11-premise)	Awning Marquee High Rise Building Projecting Private	☐ Changing Imag ☐ Video Display ☐ Flashing ☐	
PERMIT TYPE:	Projecting Public Way		nort.
New Construction Change of Face	Public Way Use -Permit #	DISTANCE FI Curb Line:	KOM:
Previous Permit #		Expressway, To	ll Roads
TOTAL SQUARE FOOTAGE: Square footage of this proposed signoross area of all proposed signs Area of all existing signs 'not including proposed') on Zoning	22	or Major Route (n/a if over 1000 Park (over 10 ac Residential Zone Existing Off-pre same side of stre	res) (DOO) mise on /
ignature: (Pares	Date:	8/20/8